JAMIE WHITEHOUSE, AICP DIRECTOR OF PLANNING & ZONING (302) 855-7878 T (302) 854-5079 F jamie.whitehouse@sussexcountyde.gov





PLEASE NOTE

This paperless packet is published on the County's website for convenience purposes, and only includes information received up to the close of business on the day before a public hearing. Documents received after this, or documents submitted during the public hearing are not uploaded to the Paperless Packet. The legal record is the paper record maintained in the Offices of the Planning & Zoning Department.



PLANNING & ZONING COMMISSION

ROBERT C. WHEATLEY, CHAIRMAN KIM HOEY STEVENSON, VICE-CHAIRMAN R. KELLER HOPKINS J. BRUCE MEARS HOLLY J. WINGATE



Sussex County

DELAWARE sussexcountyde.gov 302-855-7878 T 302-854-5079 F JAMIE WHITEHOUSE, AICP, MRTPI DIRECTOR OF PLANNING & ZONING

PLANNING AND ZONING AND COUNTY COUNCIL INFORMATION SHEET Planning Commission Public Hearing Date: November 4th, 2021

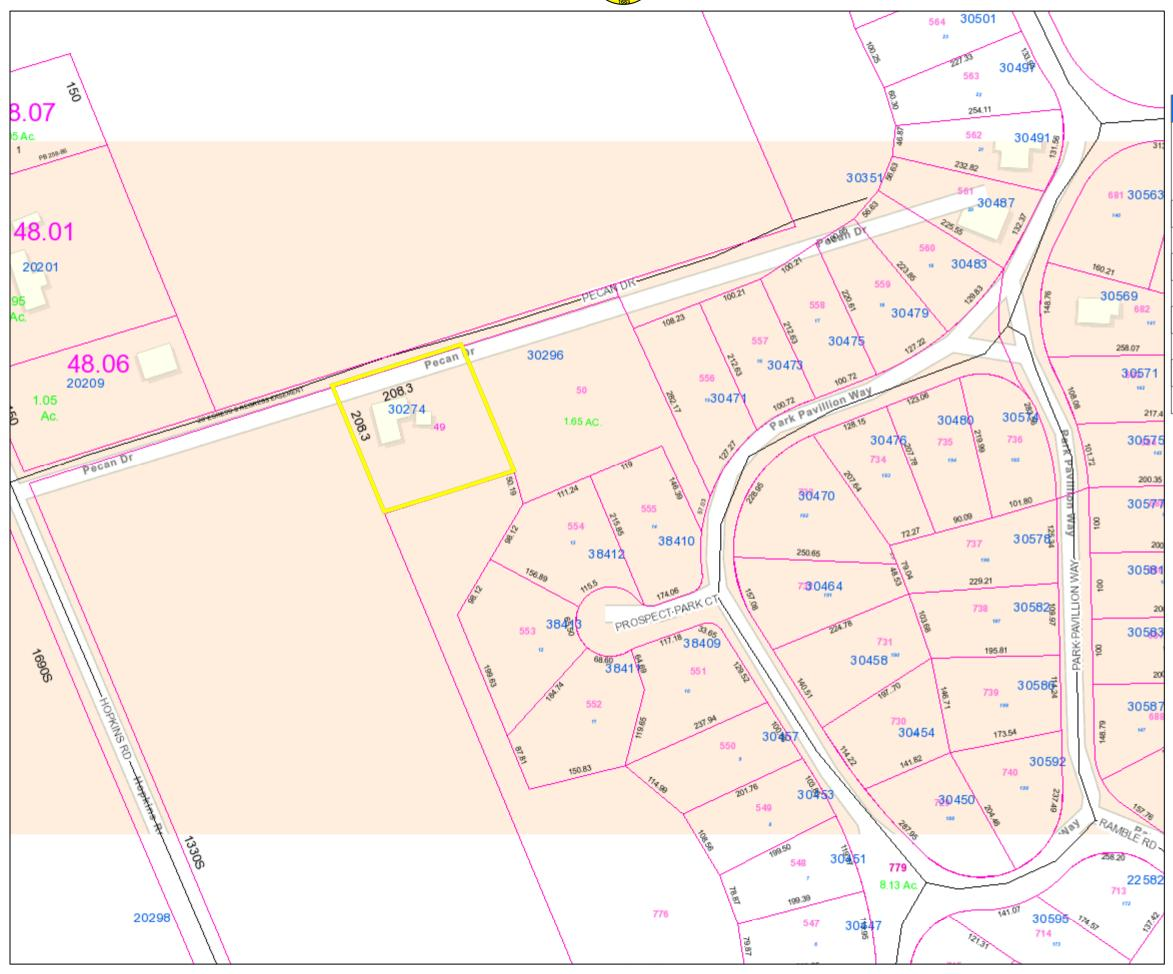
Application: CU 2273 Michael Parsons

- Applicant: Michael Parsons 30274 Pecan Drive Lewes, DE 19958
- Owner: Michael Parsons 30274 Pecan Drive Lewes, DE 19958
- Site Location: 30274 Pecan Drive, Lewes
- Current Zoning: Agricultural Residential (AR-1) Zoning District
- Proposed Use: Delivery of commercial parts for offsite sales

Comprehensive Land Use Plan Reference: Low Density

Councilmanic District:	Mrs. Stevenson
School District:	Cape Henlopen School District
Fire District:	Lewes Fire Department
Sewer:	Septic (Private, On-Site)
Water:	Well (Private, On-Site)
Site Area:	0.99 acres +/-
Tax Map ID.:	234-5.00-49.00





PIN:	234-5.00-49.00
Owner Name	PARSONS MICHAEL L
Book	4248
Mailing Address	30274 PECAN DRIVE
City	LEWES
State	DE
Description	S/PRIVATE RD
Description 2	494' NE/RD 286
Description 3	N/A
Land Code	

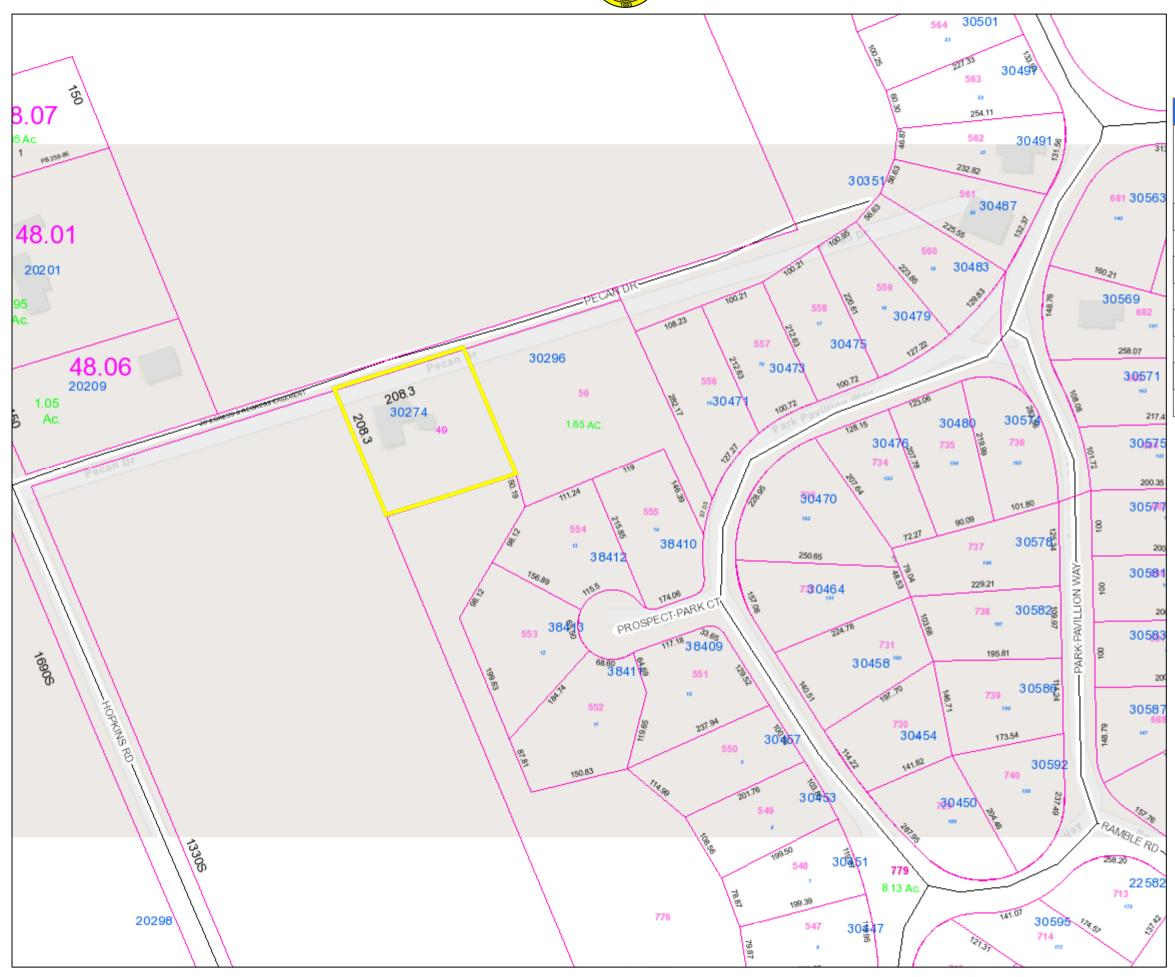
polygonLayer

Override 1

polygonLayer

- Tax Parcels
- 911 Address
- Streets

		1:2,257	
0	0.0275	0.055	0.11 mi
0	0.0425	0.085	0.17 km



PIN:	234-5.00-49.00
Owner Name	PARSONS MICHAEL L
Book	4248
Mailing Address	30274 PECAN DRIVE
City	LEWES
State	DE
Description	S/PRIVATE RD
Description 2	494' NE/RD 286
Description 3	N/A
Land Code	

polygonLayer

Override 1

polygonLayer

- Tax Parcels
- 911 Address
- Streets

		1:2,257	
0	0.0275	0.055	0.11 mi
0	0.0425	0.085	0.17 km



PIN:	234-5.00-49.00
Owner Name	PARSONS MICHAEL L
Book	4248
Mailing Address	30274 PECAN DRIVE
City	LEWES
State	DE
Description	S/PRIVATE RD
Description 2	494' NE/RD 286
Description 3	N/A
Land Code	

polygonLayer

Override 1

polygonLayer

- Tax Parcels
- 911 Address
- Streets

		1:2,257		
0	0.0275	0.055		0.11 mi
0	0.0425	0.085	- I - I	0.17 km

JAMIE WHITEHOUSE, AICP MRTPI PLANNING & ZONING DIRECTOR (302) 855-7878 T (302) 854-5079 F jamie.whitehouse@sussexcountyde.gov





Memorandum

To: Sussex County Planning Commission Members From: Christin Scott, Planner I CC: Vince Robertson, Assistant County Attorney and Applicant Date: October 28, 2021 RE: Staff Analysis for CU 2273 Michael Parsons

This memo is to provide background and analysis for the Planning Commission to consider as a part of application CU 2273 Michael Parsons to be reviewed during the November 4, 2021 Planning Commission Meeting. This analysis should be included in the record of this application and is subject to comments and information that may be presented during the public hearing.

The request is for a Conditional Use for Tax Parcel: 234-5.00-49.00 to allow for deliveries of parts to be sold offsite. The parcel is lying on south side of Pecan Drive, approximately 475 feet east of Hopkins Road (S.C.R. 286). The parcel consists of 0.99 acres +/-.

The 2018 Sussex County Comprehensive Plan Update (Comprehensive Plan) provides a framework of how land is to be developed. As part of the Comprehensive Plan, a Future Land Use Map is included to help determine how land should be zoned to ensure responsible development. The Future Land Use map in the plan indicates that the parcel has a designation of "Low Density". The surrounding and adjacent parcels to the north, south, east, and west also contain the "Low Density" Future Land Use Map designation.

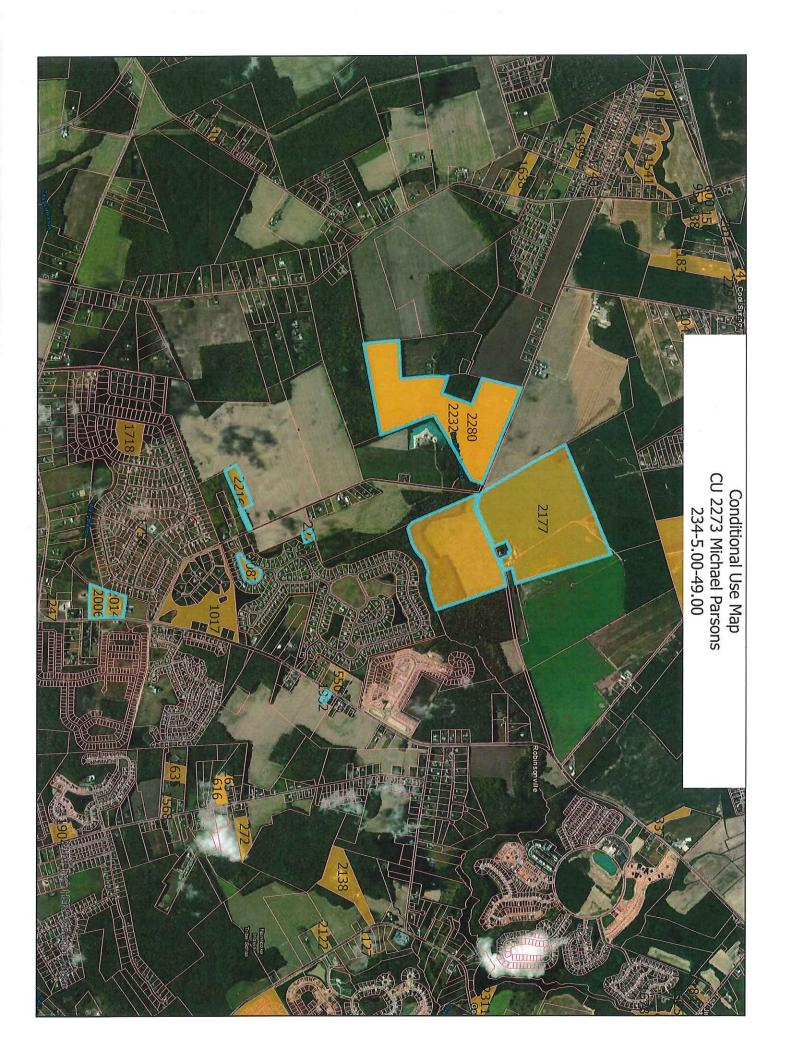
As outlined in the 2018 Sussex County Comprehensive Plan, Low Density areas are intended to support agricultural uses and low-density single-family housing. Specifically, the Comprehensive Plan states that single family homes have a density of up to two dwelling units to the acre. It is envisioned that the Low-Density Areas allow for businesses that support nearby residents and the agricultural economy. More intense commercial uses could be limited in scale and impact. While residential growth is expected, the Comprehensive Plan intends for the rural landscape to be maintained and for farmland to be preserved in select locations.

The subject property is zoned Agricultural Residential (AR-1). The adjacent properties to the north, south, east and west of the subject sites are also zoned Agricultural Residential (AR-1).

Since 2011, there have been eight (8) Conditional Use applications within a 1-mile radius of the application site. Please refer to the attached spreadsheet and map for a list of the Conditional Use applications.

Based on the analysis of the land use, surrounding zoning and uses, the Conditional use to allow for deliveries of parts to be sold offsite, subject to considerations of scale and impact, could be considered as being consistent with the land use, area zoning and surrounding uses.





File #: <u>CU/027</u>3

Planning & Zoning Commission Application

Sussex County, Delaware

Sussex County Planning & Zoning Department 2 The Circle (P.O. Box 417) Georgetown, DE 19947 302-855-7878 ph. 302-854-5079 fax

Type of Application: (please check applicable) Conditional Use

Zoning Map Amendment ____

Site Address of Conditional Use/Zoning Map Amendment

30274 Peran Dr.	Lewes, DE1	9958	
Type of Conditional Use Requested:			
Delivery of commercia Tax Map #: 234-5.00-49.00	al parts For	offsite sale Size of Parcel(s): lacre 43,	380 59.5
Current Zoning: <u>A R-1</u> Proposed 2	Zoning:	Size of Building:	
Land Use Classification:		н м	
Water Provider: <u>Private</u>	Sewer P	rovider: <u>Drivate</u>	
Applicant Information			
Applicant Name: <u>Michael Pars</u> Applicant Address: <u>30274</u> Peca City: <u>Lewes</u> Phone #: <u>302-430-3905</u>	50π5 Dr State: <u>DE</u> E-mail: <u>S</u> βip	ZipCode: <u>19958</u> sta262@M5N, CoM	
Owner Information			
Owner Name: <u>Same</u> Owner Address: <u> </u>	3		
City:	State:	Zip Code:	
Phone #:	E-mail:		
Agent/Attorney/Engineer Information			<u>.</u>
Agent/Attorney/Engineer Name: Agent/Attorney/Engineer Address:			
City:			6
Phone #:	E-mail:		





Check List for Sussex County Planning & Zoning Applications

The following shall be submitted with the application

Com	pleted	App	lication
 	Piccus	1.00	

Provide eight (8) copies of the Site Plan or Survey of the property

- Survey shall show the location of existing or proposed building(s), building setbacks, parking area, proposed entrance location, etc.
- o Provide a PDF of Plans (may be e-mailed to a staff member)
- o Deed or Legal description
- ____ Provide Fee \$500.00
- Optional Additional information for the Commission/Council to consider (ex. architectural elevations, photos, exhibit books, etc.) If provided submit 8 copies and they shall be submitted a minimum of ten (10) days prior to the Planning Commission meeting.
- Please be aware that Public Notice will be sent to property owners within 200 feet of the subject site and County staff will come out to the subject site, take photos and place a sign on the site stating the date and time of the Public Hearings for the application.
- ____ DelDOT Service Level Evaluation Request Response

_____ PLUS Response Letter (if required)

The undersigned hereby certifies that the forms, exhibits, and statements contained in any papers or plans submitted as a part of this application are true and correct.

I also certify that I or an agent on by behalf shall attend all public hearing before the Planning and Zoning Commission and the Sussex County Council and any other hearing necessary for this application and that I will answer any questions to the best of my ability to respond to the present and future needs, the health, safety, morals, convenience, order, prosperity, and general welfare of the inhabitants of Sussex County, Delaware.

Signature of Applicant/Agent/Attorney

Nichul

Date: 2-25-2021

Signature of Owner

Date: 2-25-202(

For office use only:	
Date Submitted: 2000	2021
Staff accepting application: _	P
Location of property:	

Fee: \$500.00 Cl	heck #:	_
Application & Ca	ase #: 202102851	

Subdivision:	
Date of PC Hearing:	14
Date of CC Hearing:	

Recommendation of PC Commission: _____ Decision of CC: _____

last updated 3-17-16



STATE OF DELAWARE DEPARTMENT OF TRANSPORTATION 800 BAY ROAD P.O. BOX 778 DOVER, DELAWARE 19903

NICOLE MAJESKI SECRETARY

February 15, 2021

Mr. Jamie Whitehouse, Director Sussex County Planning & Zoning P.O. Box 417 Georgetown, DE 19947

Dear Mr. Whitehouse:

The Department has completed its review of a Service Level Evaluation Request for the **Michael Parsons** proposed land use application, which we received on February 8, 2021. This application is for an approximately 1.0-acre parcel (Tax Parcel: 234-5.00-49.00). The subject land is located on the south side of Pecan Drive, a privately-maintained subdivision street, east of its intersection with Hopkins Road. The subject land is currently zoned AR-1 (Agricultural Residential) and the applicant seeks a conditional use approval for delivering/receiving of commercial parts for off-site sale (no onsite sales). Deliveries would be on Thursdays.

Per the 2019 Delaware Vehicle Volume Summary, the annual average daily traffic volume along the segment of Hopkins Road where the subject land is located, which is from Fisher Road to Beaver Dam Road, is 917 vehicles per day.

Based on our review, we estimate that the above land use will generate fewer than 50 vehicle trips per day. This number of trips is below DelDOT's minimum warrants for determining that a Traffic Impact Study (TIS) should be required for a particular development. DelDOT's regulations specify the minimum TIS warrants as 50 vehicle trips in any hour and/or 500 vehicle trips per day. Because the proposed land use would generate fewer than 50 vehicle trips per day, we consider the development's traffic impact to be **diminutive** in the context of our agreement with the County regarding land development coordination and we do not recommend that the applicant be required to perform a TIS for the subject application. DelDOT's description of this application as diminutive with regard to warranting a TIS does not mean that it is diminutive in other respects. We recommend that the applicant not be required to perform a TIS for the subject application.

If the County approves this application, the applicant should be reminded that DelDOT requires compliance with State regulations regarding plan approvals and entrance permits, whether or not a TIS is required.



Mr. Jamie Whitehouse Page 2 of 2 February 15, 2021

Please contact Ms. Annamaria Furmato, at (302) 760-2710, if you have questions concerning this correspondence.

Sincerely,

J. William Brochenbrough, J.

T. William Brockenbrough, Jr. County Coordinator Development Coordination

TWB:afm

cc: Michael Parsons, Applicant
 Russell Warrington, Sussex County Planning & Zoning
 Constance C. Holland, Coordinator, Cabinet Committee on State Planning Issues
 Todd Sammons, Assistant Director, Development Coordination
 Scott Rust, South District Public Works Manager, Maintenance & Operations
 Steve McCabe, Sussex County Review Coordinator, Development Coordination
 Derek Sapp, Subdivision Manager, Development Coordination
 Brian Yates, Subdivision Manager, Development Coordination
 Brian Yates, Subdivision Manager, Development Coordination
 John Andrescavage, Subdivision Manager, Development Coordination
 James Argo, South District Project Reviewer, Maintenance & Operations
 Troy Brestel, Project Engineer, Development Coordination
 Claudy Joinville, Project Engineer, Development Coordination

SUSSEX COUNTY ENGINEERING DEPARTMENT **UTILITY PLANNING & DESIGN REVIEW DIVISION** C/U & C/Z COMMENTS

TO:	Jamie Whitehouse
REVIEWER:	Chris Calio
DATE:	10/18/2021
APPLICATION:	CU 2273 Michael Parsons
APPLICANT:	Michael Parsons
FILE NO:	NCPA-5.03
TAX MAP & PARCEL(S):	234-5.00-49.00
LOCATION:	30274 Pecan Drive, Lewes, DE
NO. OF UNITS:	Delivery of commercial parts for offsite sales.
GROSS ACREAGE:	0.99

SYSTEM DESIGN ASSUMPTION, MAXIMUM NO. OF UNITS/ACRE: 2

SEWER:

- (1). Is the project in a County operated and maintained sanitary sewer and/or water district? No 🖾
 - Yes 🗆
 - a. If yes, see question (2).
 - b. If no, see question (7).
- (2).Which County Tier Area is project in? Tier 3
- (3). Is wastewater capacity available for the project? N/A If not, what capacity is available? N/A.
- Is a Construction Agreement required? No If yes, contact Utility Engineering at (4). (302) 855-7717.
- Are there any System Connection Charge (SCC) credits for the project? No If (5). yes, how many? N/A. Is it likely that additional SCCs will be required? N/A If yes, the current System Connection Charge Rate is Unified \$6,600.00 per EDU. Please contact N/A at 302-855-7719 for additional information on charges.

(6). Is the project capable of being annexed into a Sussex County sanitary sewer district? **N/A**

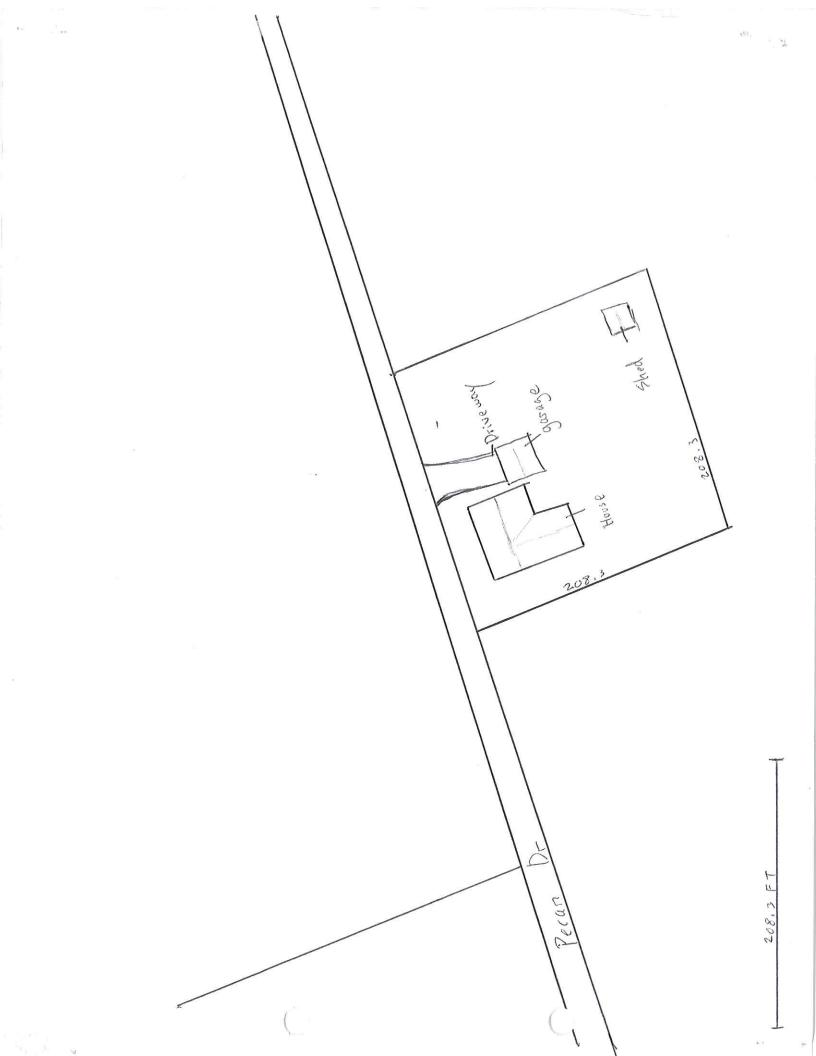
□ Attached is a copy of the Policy for Extending District Boundaries in a Sussex County Water and/or Sanitary Sewer District.

- (7). Is project adjacent to the Unified Sewer District? No
- (8). Comments: The proposed Conditional Use is not located in an area where the Sussex County Engineering Department has a schedule to provide sanitary sewer service.
- (9). Is a Sewer System Concept Evaluation required? Not at this time
- (10). Is a Use of Existing Infrastructure Agreement Required? Not at this time
- (11). <u>All residential roads must meet or exceed Sussex County minimum design</u> <u>standards.</u>

UTILITY PLANNING & DESIGN REVIEW APPROVAL:

John J. Ashman Sr. Manager of Utility Planning & Design Review

Xc: Hans M. Medlarz, P.E. Lisa Walls No Permit Tech Assigned





JAMIE WHITEHOUSE, AICP DIRECTOR OF PLANNING & ZONING (302) 855-7878 T (302) 854-5079 F jamie.whitehouse@sussexcountyde.gov





PLEASE NOTE

This paperless packet is published on the County's website for convenience purposes, and only includes information received up to the close of business on the day before a public hearing. Documents received after this, or documents submitted during the public hearing are not uploaded to the Paperless Packet. The legal record is the paper record maintained in the Offices of the Planning & Zoning Department.



PLANNING & ZONING COMMISSION

ROBERT C. WHEATLEY, CHAIRMAN KIM HOEY STEVENSON, VICE-CHAIRMAN R. KELLER HOPKINS J. BRUCE MEARS HOLLY J. WINGATE





DELAWARE sussexcountyde.gov 302-855-7878 T 302-854-5079 F JAMIE WHITEHOUSE, AICP, MRTPI DIRECTOR OF PLANNING & ZONING

PLANNING AND ZONING AND COUNTY COUNCIL INFORMATION SHEET Planning Commission Public Hearing Date: November 4th, 2021

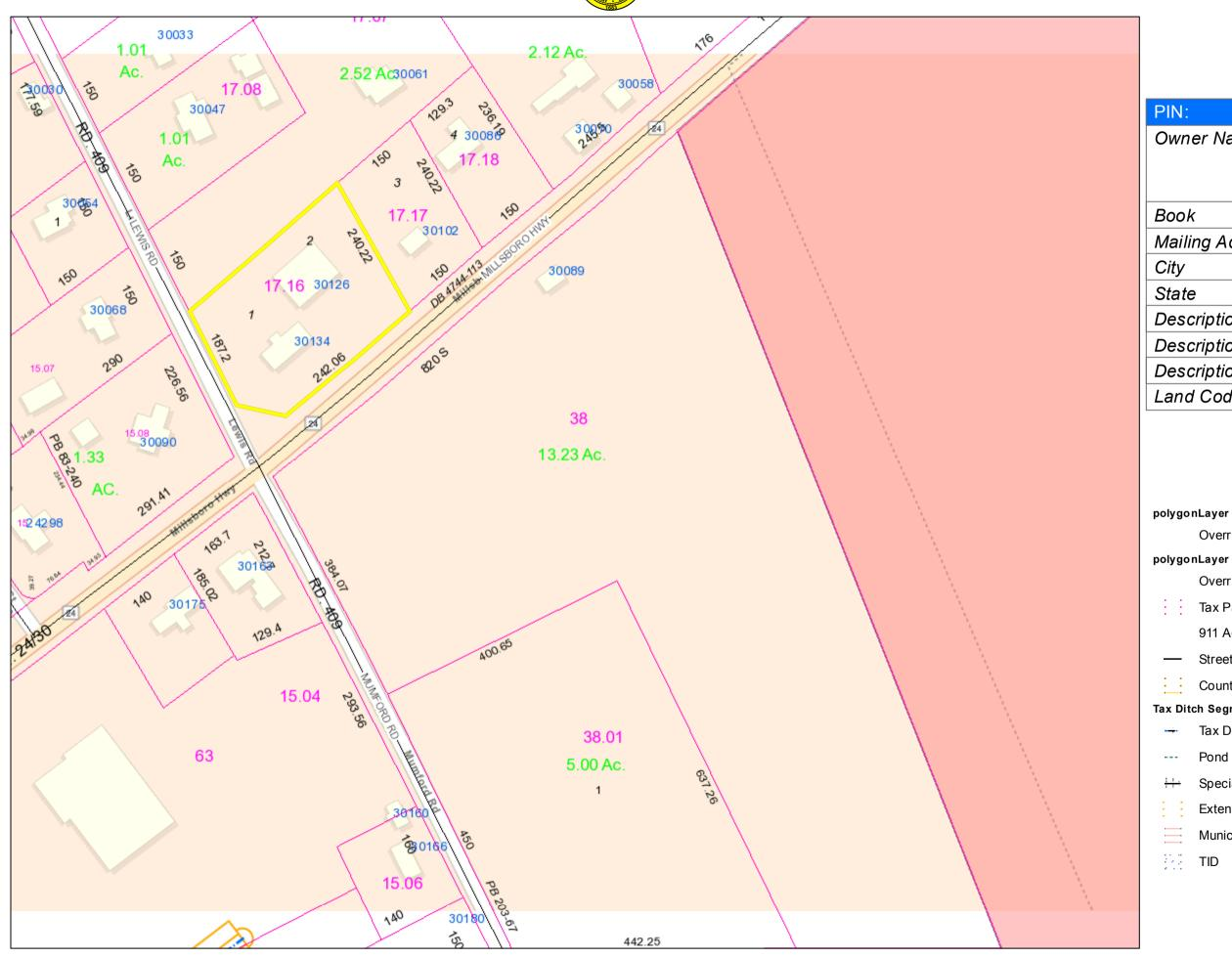
- Application: CU 2314 Millsboro Fire Company
- Applicant: Millsboro Fire Company P.O. Box 83 109 East State Street Millsboro, DE 19966
- Owner: Michael H. Nauman 29 Blairs Pond Road Houston, DE 19954
- Site Location: 30134 Millsboro Highway, Millsboro
- Current Zoning: Agricultural Residential (AR-1) Zoning District
- Proposed Use: Fire Department Substation

Comprehensive Land Use Plan Reference: Developing Area

Councilmanic District: Mr. Rieley

- School District: Indian River School District
- Fire District: Millsboro Fire Department
- Sewer: Septic (Private, On-Site)
- Water: Well (Private, On-Site)
- Site Area: 1.54 acres +/-
- Tax Map ID.: 133-20.00-17.16

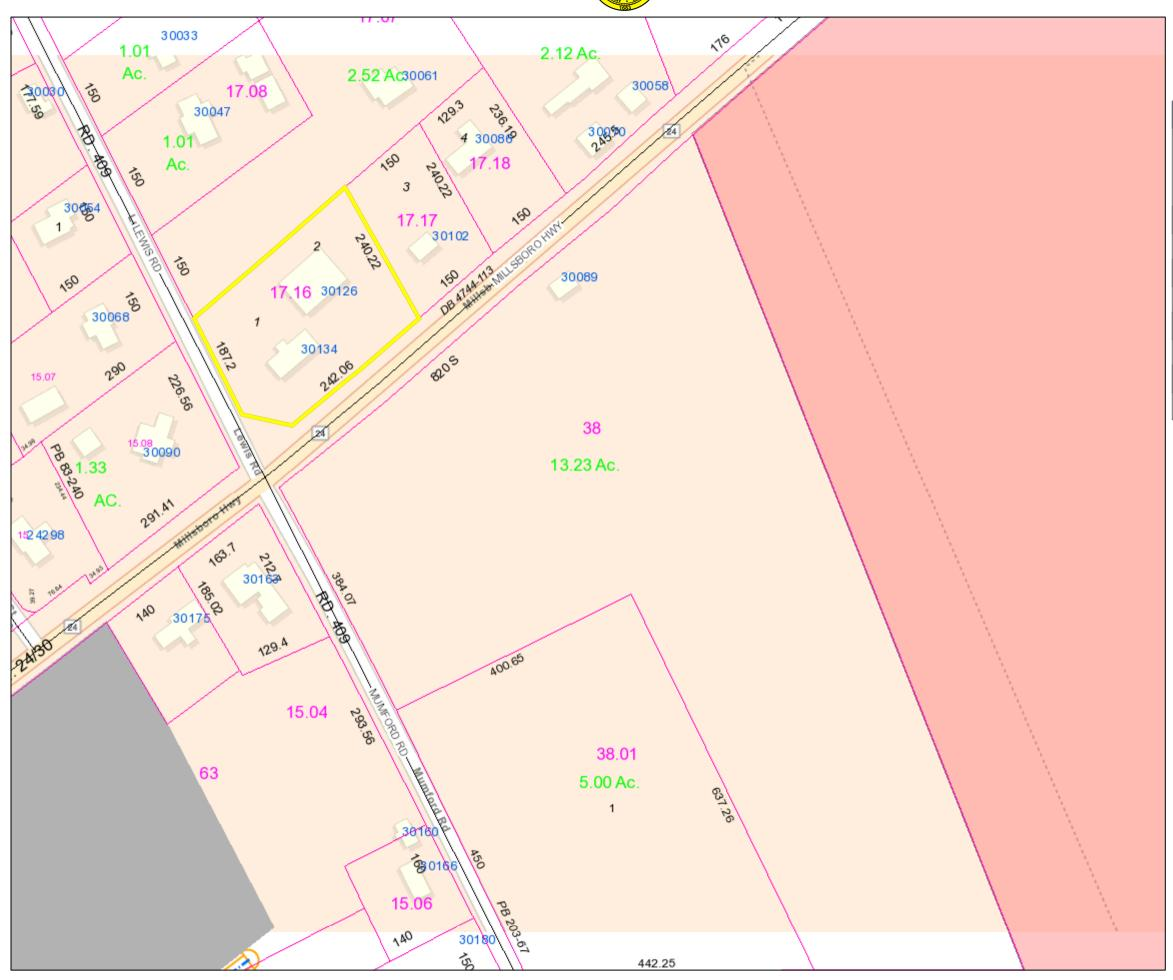




PIN:	133-20.00-17.16
Owner Name	NAUMAN MICHAEL H
Book	4994
Mailing Address	29 BLAIRS POND RD
City	HOUSTON
State	DE
Description	G DONAWAY LANDS
Description 2	LOTS 1 2 NW INT
Description 3	RT 24 RD 409
Land Code	
<u> </u>	

	Override 1		
polygonLayer			
	Override 1		
÷ ÷	Tax Parcels		
	911 Address		
	Streets		
	County Boundaries		
Tax Dito	h Segments		
	Tax Ditch Channel		
	Pond Feature		
<u> </u>	Special Access ROW		
8.8	Extent of Right-of-Way		
-	Municipal Boundaries		
	TID		
	1.2 257		

1:2,257			
0	0.0275	0.055	0.11 mi
0	0.0425	0.085	0.17 km



PIN:	133-20.00-17.16
Owner Name	NAUMAN MICHAEL H
Book	4994
Mailing Address	29 BLAIRS POND RD
City	HOUSTON
State	DE
Description	G DONAWAY LANDS
Description 2	LOTS 1 2 NW INT
Description 3	RT 24 RD 409
Land Code	

polygonLayer

Override 1

polygonLayer

- Tax Parcels
 - 911 Address
- Streets

		1:2,257	
0	0.0275	0.055	 0.11 mi
0	0.0425	0.085	0.17 km



PIN:	133-20.00-17.16
Owner Name	NAUMAN MICHAEL H
Book	4994
Mailing Address	29 BLAIRS POND RD
City	HOUSTON
State	DE
Description	G DONAWAY LANDS
Description 2	LOTS 1 2 NW INT
Description 3	RT 24 RD 409
Land Code	

polygonLayer

Override 1

polygonLayer

- Tax Parcels
 - 911 Address
- Streets

		1:2,257	
0	0.0275	0.055	 0.11 mi
0	0.0425	0.085	 0.17 km

JAMIE WHITEHOUSE, AICP MRTPI PLANNING & ZONING DIRECTOR (302) 855-7878 T (302) 854-5079 F jamie.whitehouse@sussexcountyde.gov





Memorandum

To: Sussex County Planning Commission Members From: Christin Scott, Planner I CC: Vince Robertson, Assistant County Attorney and Applicant Date: October 28, 2021 RE: Staff Analysis for CU 2314 Millsboro Fire Company

This memo is to provide background and analysis for the Planning Commission to consider as a part of application CU 2314 Millsboro Fire Company to be reviewed during the November 4, 2021 Planning Commission Meeting. This analysis should be included in the record of this application and is subject to comments and information that may be presented during the public hearing.

The request is for a Conditional Use for Tax Parcel: 133-20.00-17.16 to allow for a fire department substation. The parcel is lying on the northeast corner or Lewis Road (S.C.R. 409) and Millsboro Highway (Rt. 24). The parcel consists of 0.1.54 acres +/-.

The 2018 Sussex County Comprehensive Plan Update (Comprehensive Plan) provides a framework of how land is to be developed. As part of the Comprehensive Plan, a Future Land Use Map is included to help determine how land should be zoned to ensure responsible development. The Future Land Use map in the plan indicates that the parcel has a designation of "Developing Area." The surrounding and adjacent to the north, south, and east also contain the "Developing Area" land use designation. The properties on the opposite side of Lewis Road contain the "Low Density" land use designation. The property on the southwest side of Millsboro Highway contains the "Industrial" land use designation.

As outlined within the 2018 Sussex County Comprehensive Plan, Developing Areas are newer, emerging growth areas that demonstrate the characteristics of developmental pressures. Most of the proposed Developing Areas are adjacent to municipalities, within or adjacent to potential future annexation areas of a municipality, or adjacent to Town Centers. – A range of housing types are appropriate in Developing Areas, including single family homes, townhouses, and multi-family units. In selected areas and at appropriate intersections, commercial uses should be allowed. A variety of office uses would be appropriate in many areas. Portions of the Developing Areas with good road access and few nearby homes should allow for business and industrial parks. Appropriate mixed-use development should also be allowed. In doing so, careful mixtures of homes with light commercial and institutional uses can be appropriate to provide for convenient services and to allow people to work close to home.

The subject property is zoned Agricultural Residential (AR-1). The adjacent properties to the north, south, east and west of the subject sites are also zoned Agricultural Residential (AR-1). A property further west on the south side of Millsboro Highway is zoned Light Industrial (LI-2).

Since 2011, there has been one (1) Conditional Use application within a 1-mile radius of the application site. Conditional Use No. 2008 was approved by the Sussex County Council on



Tuesday, April 21, 2015, through Ordinance No. 2395, to allow for a trucking business and parking of vehicles.

Based on the analysis of the land use, surrounding zoning and uses, the Conditional use to allow for a fire department substation, subject to considerations of scale and impact, could be considered as being consistent with the land use, area zoning and surrounding uses.

	File #: <u>CU 2314</u>
	21112007
Planning & Zo	oning Commission Application
Suss	ex County, Delaware
Sussex Co	unty Planning & Zoning Department
z ine circle	(P.O. Box 417) Georgetown, DF 19947
302-	855-7878 ph. 302-854-5079 fax / RECEIVED
Type of Application: (please check ap	
Conditional Use	SEP 2 2 2021
Zoning Map Amendment	
	SUSSEX COUNTY
Site Address of Conditional Use/Zoni	ng Man Amendment PLANNING & ZONING
30134 Millsboro Hwy, Millsboro DE 19966	-9 comp concluding if
Type of Conditional Use Requested:	
Request for an ordinance to grant a Condition Department Substation for the Millsboro Fire	al Use of land in an AR-1 Agricultural Residential District for a Fire Company, Inc.
Тах Мар #: 133-20.00-17.16	
	Size of Parcel(s): 1.54 acres
Current Zoning: AR-1 Proposed	Zoning: AR-1 Size of Building: 60' x 80' detached garage
Land Use Classification: RS - Residential	
Water Provider: Private	Sewer Provider: Private
Applicant Information	
Applicant Name: Millsboro Fire Company	
Applicant Address: PO Box 83 109 East St	ate Streat
City: willsboro	
Phone #:(302) 934-8359	State: <u>DE</u> ZipCode: <u>19966</u> E-mall: <u>president@millsborofire.com</u>
Owner Information	- man provide analytic com
Owner Name: Michael H. Nauman	
Owner Address: 29 Blairs Pond Rd	
City: Houston	State: DP
Phone #: (302) 242-7526	State: <u>DB</u> Zip Code: <u>19954</u> E-mail: <u>N/A</u>
Agent/Attorney/Engineer Information	
	N 14
Agent/Attorney/Engineer Name: George	Smith, Esq. (Sergovic, Carmean, Weidman, McCartney, Owens, PA)
Agent/Attorney/Engineer Address: 25 Ch City: Georgetown	estnut Street
Phone #:(302) 542-2216	State: DE Zip Code: 19947
There IT. 2002) 576-2610	E-mail: buck@sussexattornev.com

C

1







Completed Application

Provide eight (8) copies of the Site Plan or Survey of the property

- Survey shall show the location of existing or proposed building(s), building setbacks, parking area, proposed entrance location, etc.
- Provide a PDF of Plans (may be e-mailed to a staff member)
- Deed or Legal description

Provide Fee \$500.00

Optional - Additional information for the Commission/Council to consider (ex. architectural elevations, photos, exhibit books, etc.) If provided submit 8 copies and they shall be submitted a minimum of ten (10) days prior to the Planning Commission meeting.

Please be aware that Public Notice will be sent to property owners within 200 feet of the subject site and County staff will come out to the subject site, take photos and place a sign on the site stating the date and time of the Public Hearings for the application.

DelDOT Service Level Evaluation Request Response

PLUS Response Letter (if required)

The undersigned hereby certifies that the forms, exhibits, and statements contained in any papers or plans submitted as a part of this application are true and correct.

I also certify that I or an agent on by behalf shall attend all public hearing before the Planning and Zoning Commission and the Sussex County Council and any other hearing necessary for this application and that I will answer any questions to the best of my ability to respond to the present and future needs, the health, safety, morals, convenience, order, prosperity, and general welfare of the inhabitants of Sussex County, Delaware.

Signature of Applicant/Agent/Attorney

Signature of

Date:

For office use only: Date Submitted: ______ Staff accepting application: _____ Location of property: _____

Fee: \$500.00 Check #: Application & Case #:

Subdivision:	
Date of PC Hearing:	Recommendation of PC Commission:
Date of CC Hearing:	Decision of CC.

Sussex County P & Z Commission application P a g e | 2

l I



STATE OF DELAWARE DEPARTMENT OF TRANSPORTATION 800 BAY ROAD P.O. BOX 778 Dover, Delaware 19903

NICOLE MAJESKI SECRETARY

August 4, 2021

Mr. Jamie Whitehouse, Director Sussex County Planning & Zoning P.O. Box 417 Georgetown, DE 19947

Dear Mr. Whitehouse:

The Department has completed its review of a Service Level Evaluation Request for the **Millsboro Fire Company** proposed land use application, which we received on July 29, 2021. This application is for an approximately 1.54-acre parcel (Tax Parcel: 133-20.00-17.16). The subject land is located on the northeast corner of Millsboro Highway (State Route 24) and Mumford Road (Sussex Road 409). The subject land is currently zoned AR-1 (Agriculture Residential) with a conditional use approval to replace the existing house and garage with a Fire Department Substation.

Per the 2019 Delaware Vehicle Volume Summary, the annual average and summer average daily traffic volumes along Millsboro Highway from Delaware Avenue to Phillips Hill Road, are 4,790 and 6,159 vehicles per day, respectively. The annual average daily traffic volume along Mumford Road is 1,140 vehicles per day.

Based on our review, we estimate that the above land use will generate fewer than 50 vehicle trips in any hour and fewer than 500 vehicle trips per day. These numbers of trips are DelDOT's minimum warrants for determining that a Traffic Impact Study (TIS) should be required for a particular development. Because the proposed land use would not meet these warrants, we consider the development's traffic impact to be negligible in the context of our agreement with the County regarding land development coordination and we do not recommend that the applicant be required to perform a TIS for the subject application. DelDOT's description of this application as negligible with regard to warranting a TIS does not mean that it is negligible in other respects. We recommend that the applicant not be required to perform a TIS for the subject application.

If the County approves this application, the applicant should be reminded that DelDOT requires compliance with State regulations regarding plan approvals and entrance permits, whether or not a TIS is required.



Mr. Jamie Whitehouse Page 2 of 2 August 4, 2021

Please contact Ms. Annamaria Furmato, at (302) 760-2710, if you have questions concerning this correspondence.

Sincerely,

J. William Brochonbrough, J.

T. William Brockenbrough, Jr. County Coordinator Development Coordination

TWB:afm

cc:

Millsboro Fire Company, Applicant
Nicholas Torrance, Sussex County Planning & Zoning
Elliott Young, Sussex County Planning & Zoning
David Edgell, Coordinator, Cabinet Committee on State Planning Issues
Todd Sammons, Assistant Director, Development Coordination
Scott Rust, South District Public Works Manager, Maintenance & Operations
Steve McCabe, Sussex County Review Coordinator, Development Coordination
Derek Sapp, Subdivision Manager, Development Coordination
Kevin Hickman, Subdivision Manager, Development Coordination
Brian Yates, Subdivision Manager, Development Coordination
John Andrescavage, Subdivision Manager, Development Coordination
James Argo, South District Project Reviewer, Maintenance & Operations
Troy Brestel, Project Engineer, Development Coordination
Claudy Joinville, Project Engineer, Development Coordination

SUSSEX COUNTY ENGINEERING DEPARTMENT UTILITY PLANNING & DESIGN REVIEW DIVISION C/U & C/Z COMMENTS

TO:	Jamie Whitehouse
REVIEWER:	Chris Calio
DATE:	10/18/2021
APPLICATION:	CU 2314 Millsboro Fire Company
APPLICANT:	Millsboro Fire Company
FILE NO:	WSPA -5.02
TAX MAP & PARCEL(S):	133-20.00-17.16
LOCATION:	30134 Millsboro Highway
NO. OF UNITS:	Fire Department Substation
GROSS	

ACREAGE: 1.54

SYSTEM DESIGN ASSUMPTION, MAXIMUM NO. OF UNITS/ACRE: 2

SEWER:

- (1). Is the project in a County operated and maintained sanitary sewer and/or water district?
 - Yes 🗖

No 🛛

- a. If yes, see question (2).
- b. If no, see question (7).
- (2). Which County Tier Area is project in? Municipal Growth & annexation Area
- (3). Is wastewater capacity available for the project? N/A If not, what capacity is available? N/A.
- (4). Is a Construction Agreement required? **No** If yes, contact Utility Engineering at (302) 855-7717.
- (5). Are there any System Connection Charge (SCC) credits for the project? No If yes, how many? N/A. Is it likely that additional SCCs will be required? N/A If yes, the current System Connection Charge Rate is Unified \$6,600.00 per EDU. Please contact N/A at 302-855-7719 for additional information on charges.

(6). Is the project capable of being annexed into a Sussex County sanitary sewer district? **No**

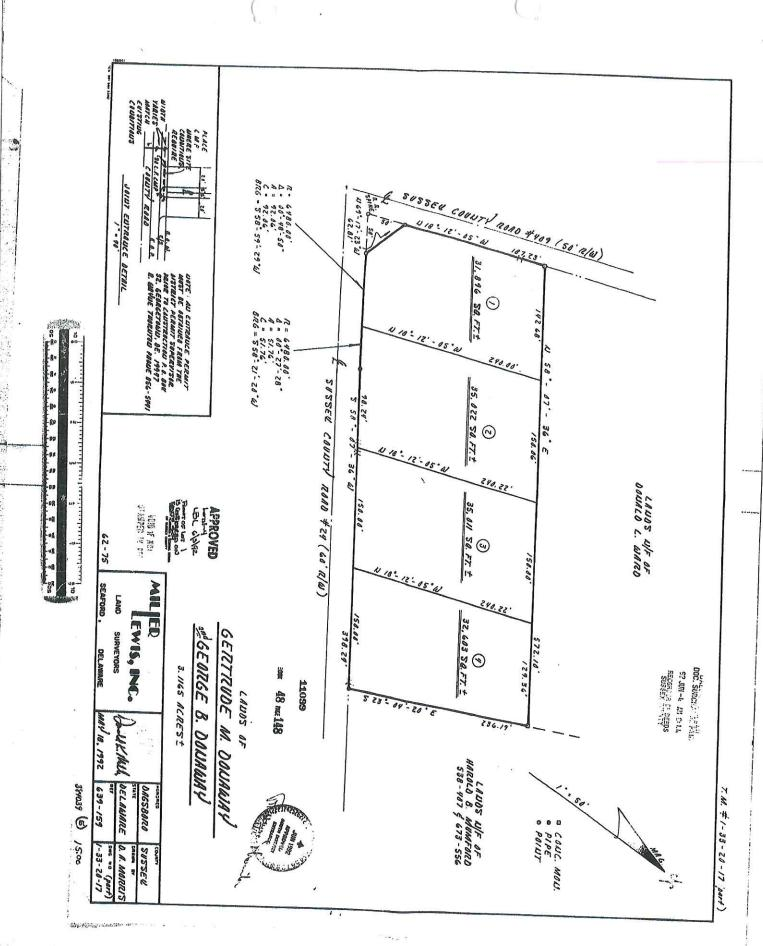
□ Attached is a copy of the Policy for Extending District Boundaries in a Sussex County Water and/or Sanitary Sewer District.

- (7). Is project adjacent to the Unified Sewer District? N/A
- (8). Comments: The proposed Conditional Use is within the Growth and Annexation Area of the Town of Millsboro. Contact the Town of Millsboro to determine the availability of sanitary sewer and water.
- (9). Is a Sewer System Concept Evaluation required? Not at this time
- (10). Is a Use of Existing Infrastructure Agreement Required? Not at this time
- (11). <u>All residential roads must meet or exceed Sussex County minimum design</u> <u>standards.</u>

UTHLITY PLANNING & DESIGN REVIEW APPROVAL:

John J. Ashman Sr. Manager of Utility Planning & Design Review

Xc: Hans M. Medlarz, P.E. Lisa Walls No Permit Tech Assigned



-



Dagsboro Volunteer Fire Department

Serving our Communities Since 1943 FIRE • RESCUE • EMERGENCY MEDICAL SERVICES Physical Address: 28331 Clayton Street Dagsboro, Delaware Mailing Address: PO Box 128 Dagsboro De 19939 Voice: (302) 732-6151 & (302) 732-1089 & Fax: (302) 732-

July 16, 2021

To whom it may concern,

In regards to the request from the leadership of the Millsboro Volunteer Fire Company in an attempt to gain support on future endeavors to obtain additional property for the use of establishing a secondary substation west side of Dupont Boulevard. Following several conversations with Millsboro Fire Chief Dennis Swain, it was explained that with the current traffic conditions additionally showing no signs of relief in or around the town of Millsboro along with the majority of their responding members residing west of Dupont Boulevard, we also feel it would be beneficial to the citizens of the Millsboro Fire Company's current response area and support their decision in obtaining this property. Should anyone have any further questions from the leadership of the Dagsboro Volunteer Fire Department in reference to this matter please feel free to reach out to us at any time.

Respectfully Submitted, Dylan Betts

Jyh Rott

DVFD Fire Chief (302) 245-9814

Alden Townsend Cellon

DVFD President (302) 462-6834



The Desire To Serve, The Ability To Perform, The Courage To Act

P.O. Box 77, Georgetown, DE 19947 • Fire Station (302) 856-7700 • Fax (302) 855-1080

Ron Marvel Chairman, Delaware State Fire Prevention Commission 1463 Chestnut Grove Road Dover, DE. 19904

July 14, 2021

Dear Ron,

The Officers and Members of Georgetown Fire Company submit this correspondence as a letter of support for Millsboro Fire Company and its endeavors towards establishing a substation. Millsboro has been, and continues to be, a well-managed and dedicated partner in the delivery of Fire, Rescue and EMS service and the addition of a substation will serve to improve their already unwavering performance.

Therefore, we respectfully request the Commission grant Millsboro Fire Company permission to operate a substation within their district.

We Remain, At Your Service

Sincerely,

Michael A. Briggs President

Mark Rogers

Mark Rogers Fire Chief





STATE OF DELAWARE STATE FIRE PREVENTION COMMISSION DELAWARE FIRE SERVICE CENTER

(302) 739 - 3160 Fax (302) 739 - 4436 1463 CHESTNUT GROVE ROAD DOVER, DELAWARE 19904

July 22, 2021

President Ron O'Neal Millsboro Fire Company, Inc. P.O. Box 83 Millsboro, DE 19966

Dear President O'Neal:

The Fire Commission made a motion at their regular meeting on July 20, 2022 to grant a 6-month temporary sub-station permit to Millsboro Fire Company as presented on Route 24. Millsboro Fire Company will be responsible to reach out to the appropriate entities to secure all of the proper documents for a certificate of occupancy.


Please feel free to contact us if we can be of any further assistance.

Sincerely,

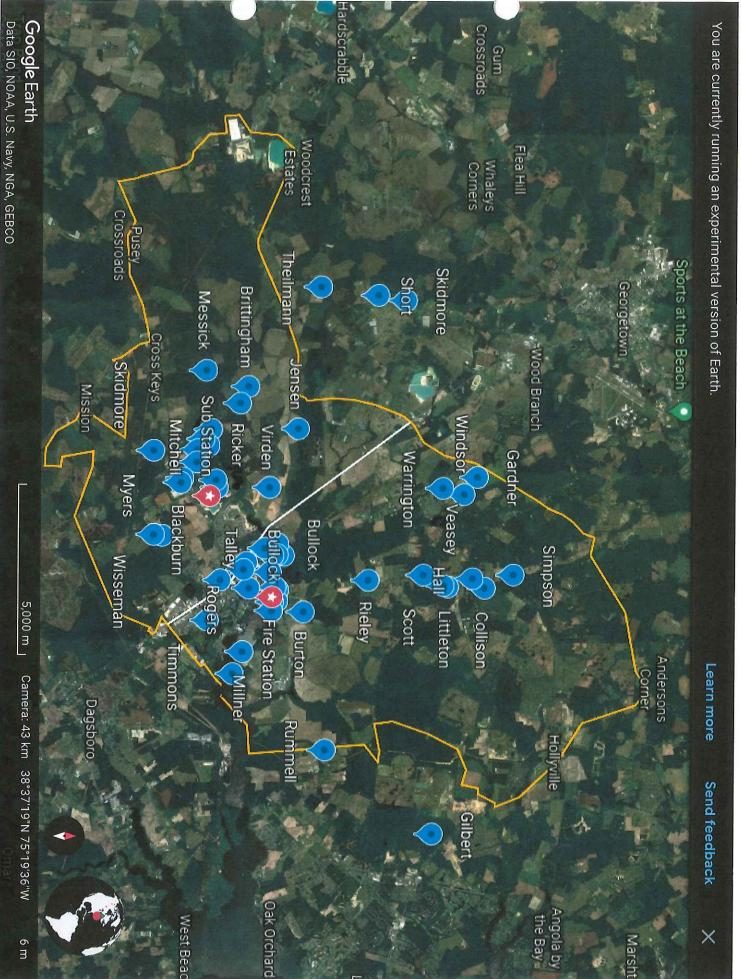
Ronald Amarvel

Ronald H. Marvel Chairman

RM/sl



Google Earth

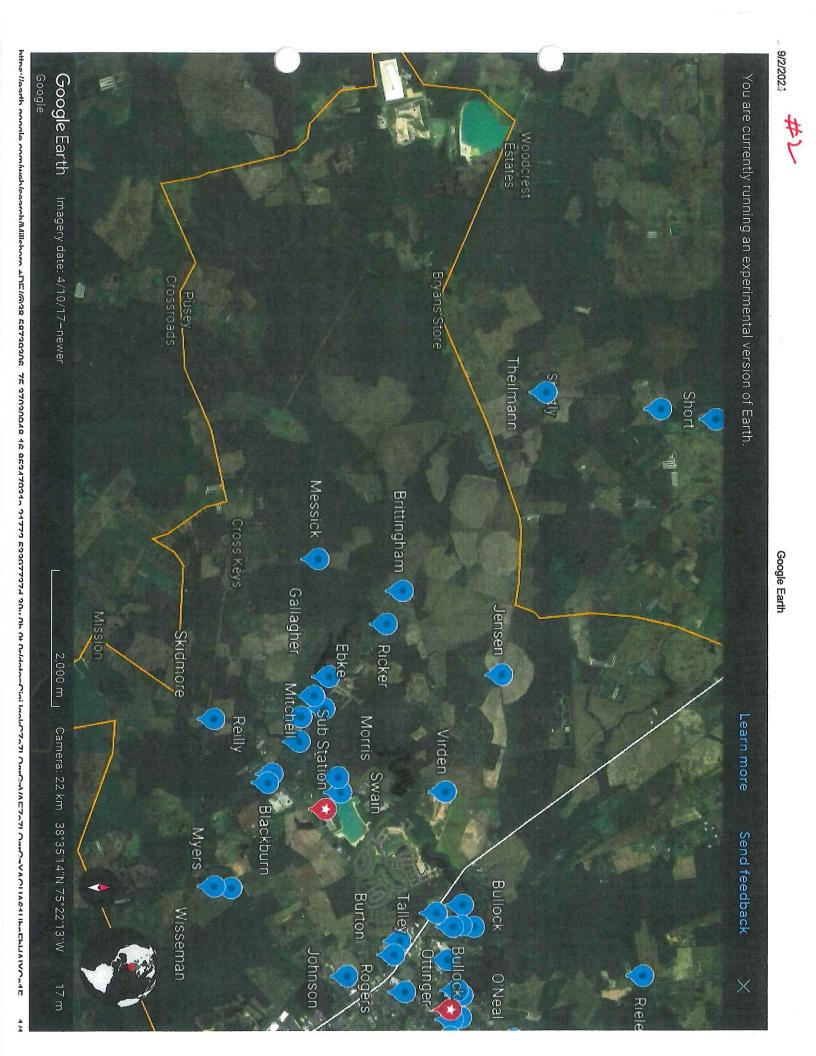


https://earth.google.com/web/search/Millsboro,+DE/@38.62198705,-75.32668608,5.87628905a,43395.71372952d,30y,-0h,0t,0r/data=CigiJgokCZe7LQqrGzVAEZe7LQqrGzXAGUA61UbnFhHAIXCe1Fr... 1/1

Yellow = District boundary of Fire District #83 – Millsboro

White = U. S. Route 113

Blue = Homes of Millsboro Fire Company members



Map Key

Enlarged View of Fire District #83 – Millsboro Fire Company

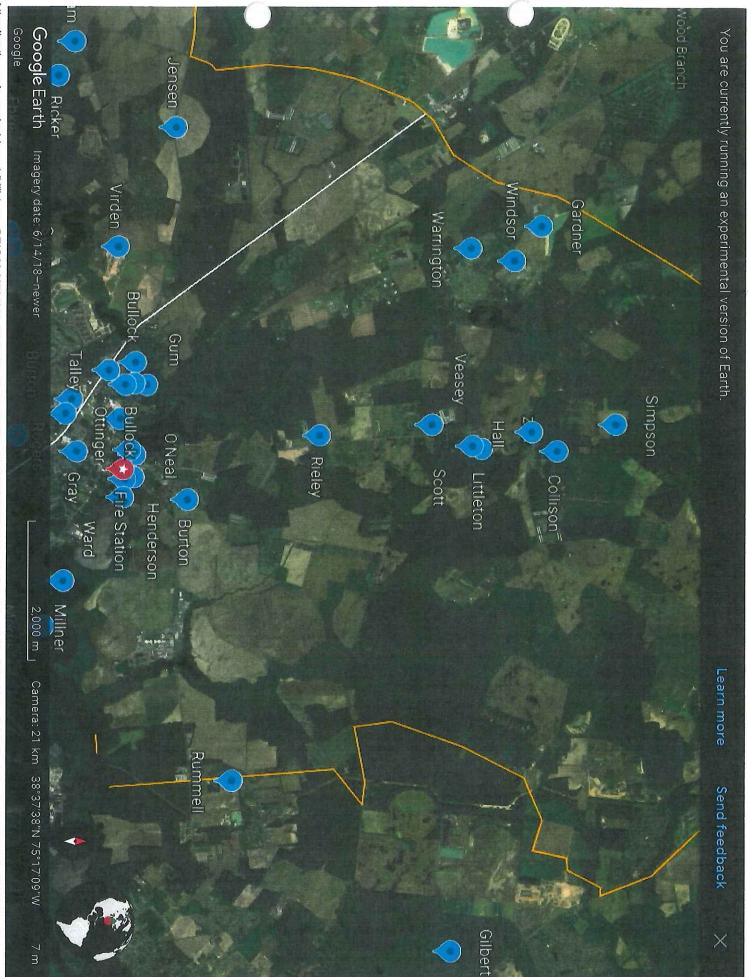
West side of U.S. Route 113

Note Proposed Sub Station at Red balloon

Yellow = District boundary of Fire District #83 – Millsboro

White = U. S. Route 113

Blue = Homes of Millsboro Fire Company members



https://earth.google.com/web/search/Millsboro,+DE/@38.62724985,-75.28607941,6.9861594a,21313.73024589d,30y,0h,0t,0r/data=CiqiJqokCZe7LQqrGzVAEZe7LQqrGzXAGUA61UbnFhHAIXCe1Fr4... 111

Google Earth

9/2/2021 #3

Map Key

Enlarged View of Fire District #83 – Millsboro Fire Company

East side of U.S. Route 113

Note current Main Station at Red balloon

Yellow = District boundary of Fire District #83 – Millsboro

White = U. S. Route 113

Blue = Homes of Millsboro Fire Company members






133-20.00-17.16 30134 MILLSBORO HWY, MILL



MILLSBORO FIRE COMPANY, INC. P.O. BOX 83 MILLSBORO, DELAWARE 19966 STATION PHONE (302) 934-8359 FAX (302) 934-7960

IMAGES OF LEWIS RD PROPERTY



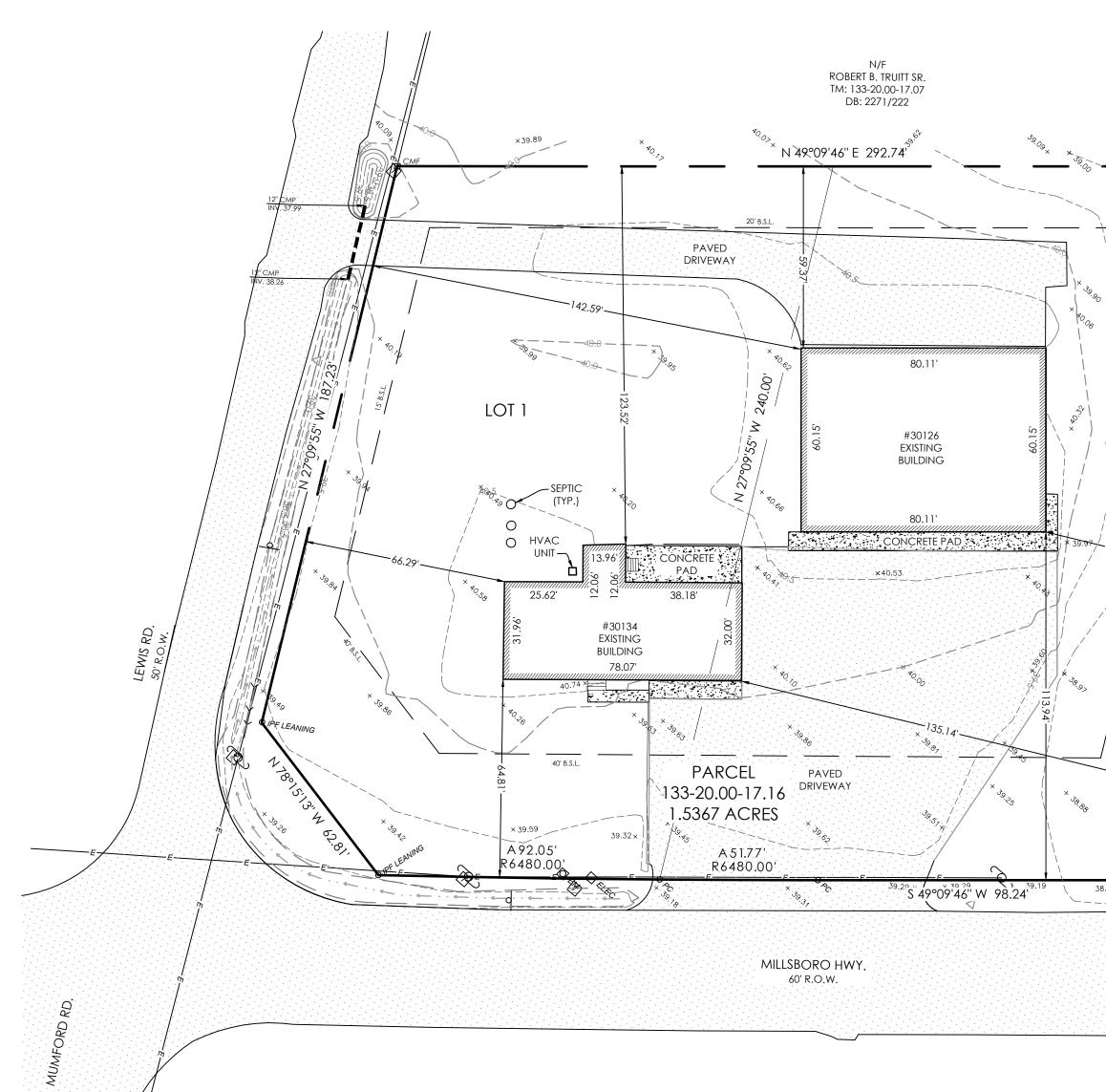




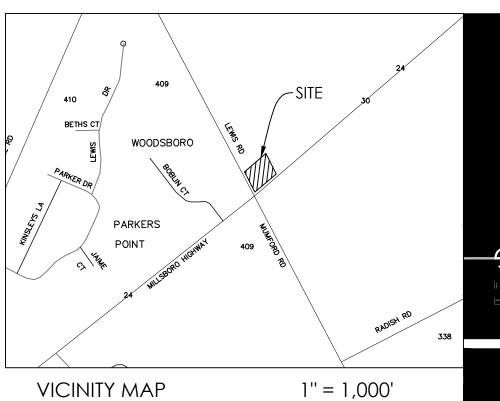












1'' = 1,000'

× 38.10 ×.63.85 1×50.65 LOT 2 \mathfrak{O}' Ш N/F ROY H. WALTERS TRACY L. WALTERS TM: 133-20.00-17.17 DB: 4849/12 °.67 38.74 × P -----

GENERAL NOTES 1. CURRENT OWNER:

2. TAX REFERENCE: 3. DEED REFERENCE: 4. PLAT REFERENCE:

MICHAEL H. NAUMAN SANDRA P. NAUMAN 29 BLAIRS POND RD. HOUSTON, DE 19954 133-20.00-17.16 4994/99

48/148, (LANDS OF GERTRUDE & GEORGE DONAWAY)

5. AREA OF LOT: 66,918 SQ. FT., 1.5362 ACRES

6. BASED UPON F.E.M.A. FLOOD INSURANCE RATE MAP NUMBER 10005C0454K, PANEL 454 OF 660, WITH AN EFFECTIVE DATE OF JULY 16, 2015, THIS SITE IS LOCATED WITHIN FLOOD ZONE X, AREAS DETERMINED TO BE OUTSIDE THE 0.2% ANNUAL CHANCE.

7. SETBACKS PER ZONING CODE. FRONT = 40'

CORNER FRONT (LEWIS ROAD) = 15' SIDE = 15' REAR = 20'

8. ZONED: AR-1, AGRICULTURAL - RESIDENTIAL

9. BEARINGS SHOWN HEREON ARE REFERENCED TO NAD '83 DATUM.

LEGEND

IRON ROD FOUND	O IRF
IRON PIPE FOUND	O IPF
PAVEMENT HATCH	
CONCRETE HATCH	
MAILBOX	\bigtriangleup
WELL	60
ELECTRIC METER	O EM
ELECTRIC SERVICE BOX	
TELEPHONE PEDESTAL	Τ

			Kann		Эł	Ŷ	$\mathbf{\hat{c}}$		
Eng	Integrated Hanning Engineering & Management, LLC <i>Fuller Hall</i> & ASSOCIATES, INC.								
			Owr em.co	Georg 3003 Sa	303 N. getown T. 30 3 Merri lisbury	Bedf n, DE 02.292 tt Mill 7, MD 10.572	ord St. 19947 7.9215 Road 21804 2.8833		
REVISIONS	DESCRIPTION								
	DATE								
CONDITIONAL USE PLAN			MILLSBORO VOLUNIEER	FIRE DEPARTMENT	MILLSBORRO, SUSSEX COUNTY, DELAWARE				
10/00/01	1 7 107 101	S21065	1" = 30'	RAM		SWF	SWF		
-				-	-				
Date:		Job Number:	Scale:			Designed By:	Approved By:		



P.O. BOX 83 MILLSBORO, DELAWARE 19966 STATION PHONE (302) 934-8359 FAX (302) 934-7960 www.millsborofire.com

July 14, 2021

Dear Friends and Neighbors,

The Millsboro Fire Company is looking to purchase the property at Millsboro Highway and Lewes Road to utilize it as a substation.

We currently have thirty-two volunteer members living west of US 113.

With the increasing traffic and the rapid growth of our community, The Millsboro Fire Company is trying to look forward and serve our community in the best way possible.

By having a substation on the west side, our response time to the station would be greatly reduced as well as to the safety of our volunteers responding to the station.

We hope to be good neighbors and stewards to both the families living around this property as well as the community.

Please support our endeavor by signing this letter of intent to help us help you.

Thank you for your support,

The Officers and Members of

The Millsboro Fire Company

Name

Mitre + Judy Hall

Address

23073 Lakeview DR. Mullshopo, DE 1996



P.O. BOX 83 MILLSBORO, DELAWARE 19966 STATION PHONE (302) 934-8359 FAX (302) 934-7960 www.millsborofire.com

July 14, 2021

Dear Friends and Neighbors,

The Millsboro Fire Company is looking to purchase the property at Millsboro Highway and Lewes Road to utilize it as a substation.

We currently have thirty-two volunteer members living west of US 113.

With the increasing traffic and the rapid growth of our community, The Millsboro Fire Company is trying to look forward and serve our community in the best way possible.

By having a substation on the west side, our response time to the station would be greatly reduced as well as to the safety of our volunteers responding to the station.

We hope to be good neighbors and stewards to both the families living around this property as well as the community.

Please support our endeavor by signing this letter of intent to help us help you.

Thank you for your support,

The Officers and Members of

The Millsboro Fire Company

Name

Pristing 7. Chandler

Address

25198 Winter Rd. Millsborg, De. 19966



P.O. BOX 83 MILLSBORO, DELAWARE 19966 STATION PHONE (302) 934-8359 FAX (302) 934-7960 www.millsborofire.com

July 14, 2021

Dear Friends and Neighbors,

The Millsboro Fire Company is looking to purchase the property at Millsboro Highway and Lewes Road to utilize it as a substation.

We currently have thirty-two volunteer members living west of US 113.

With the increasing traffic and the rapid growth of our community, The Millsboro Fire Company is trying to look forward and serve our community in the best way possible.

By having a substation on the west side, our response time to the station would be greatly reduced as well as to the safety of our volunteers responding to the station.

We hope to be good neighbors and stewards to both the families living around this property as well as the community.

Please support our endeavor by signing this letter of intent to help us help you.

Thank you for your support,

The Officers and Members of

Name

Address

Lateries price



P.O. BOX 83 MILLSBORO, DELAWARE 19966 STATION PHONE (302) 934-8359 FAX (302) 934-7960 www.millsborofire.com

July 14, 2021

Dear Friends and Neighbors,

The Millsboro Fire Company is looking to purchase the property at Millsboro Highway and Lewes Road to utilize it as a substation.

We currently have thirty-two volunteer members living west of US 113.

With the increasing traffic and the rapid growth of our community, The Millsboro Fire Company is trying to look forward and serve our community in the best way possible.

By having a substation on the west side, our response time to the station would be greatly reduced as well as to the safety of our volunteers responding to the station.

We hope to be good neighbors and stewards to both the families living around this property as well as the community.

Please support our endeavor by signing this letter of intent to help us help you.

Thank you for your support,

The Officers and Members of

The Millsboro Fire Company

Name

enel Sherke

Address 23020 Lakerian QR. mills band



P.O. BOX 83 MILLSBORO, DELAWARE 19966 STATION PHONE (302) 934-8359 FAX (302) 934-7960 www.millsborofire.com

July 14, 2021

Dear Friends and Neighbors,

The Millsboro Fire Company is looking to purchase the property at Millsboro Highway and Lewes Road to utilize it as a substation.

We currently have thirty-two volunteer members living west of US 113.

With the increasing traffic and the rapid growth of our community, The Millsboro Fire Company is trying to look forward and serve our community in the best way possible.

By having a substation on the west side, our response time to the station would be greatly reduced as well as to the safety of our volunteers responding to the station.

We hope to be good neighbors and stewards to both the families living around this property as well as the community.

Please support our endeavor by signing this letter of intent to help us help you.

Thank you for your support,

The Officers and Members of

Name

Address



P.O. BOX 83 MILLSBORO, DELAWARE 19966 STATION PHONE (302) 934-8359 FAX (302) 934-7960 www.millsborofire.com

July 14, 2021

Dear Friends and Neighbors,

The Millsboro Fire Company is looking to purchase the property at Millsboro Highway and Lewes Road to utilize it as a substation.

We currently have thirty-two volunteer members living west of US 113.

With the increasing traffic and the rapid growth of our community, The Millsboro Fire Company is trying to look forward and serve our community in the best way possible.

By having a substation on the west side, our response time to the station would be greatly reduced as well as to the safety of our volunteers responding to the station.

We hope to be good neighbors and stewards to both the families living around this property as well as the community.

Please support our endeavor by signing this letter of intent to help us help you.

Thank you for your support,

The Officers and Members of

The Millsboro Fire Company

Name

Address

new Mr. Millsberg DE 23082



P.O. BOX 83 MILLSBORO, DELAWARE 19966 STATION PHONE (302) 934-8359 FAX (302) 934-7960 www.millsborofire.com

July 14, 2021

Dear Friends and Neighbors,

The Millsboro Fire Company is looking to purchase the property at Millsboro Highway and Lewes Road to utilize it as a substation.

We currently have thirty-two volunteer members living west of US 113.

With the increasing traffic and the rapid growth of our community, The Millsboro Fire Company is trying to look forward and serve our community in the best way possible.

By having a substation on the west side, our response time to the station would be greatly reduced as well as to the safety of our volunteers responding to the station.

We hope to be good neighbors and stewards to both the families living around this property as well as the community.

Please support our endeavor by signing this letter of intent to help us help you.

Thank you for your support,

The Officers and Members of

Name

4 (will)

Address

1 (Boro



P.O. BOX 83 MILLSBORO, DELAWARE 19966 STATION PHONE (302) 934-8359 FAX (302) 934-7960 www.millsborofire.com

July 14, 2021

Dear Friends and Neighbors,

The Millsboro Fire Company is looking to purchase the property at Millsboro Highway and Lewes Road to utilize it as a substation.

We currently have thirty-two volunteer members living west of US 113.

With the increasing traffic and the rapid growth of our community, The Millsboro Fire Company is trying to look forward and serve our community in the best way possible.

By having a substation on the west side, our response time to the station would be greatly reduced as well as to the safety of our volunteers responding to the station.

We hope to be good neighbors and stewards to both the families living around this property as well as the community.

Please support our endeavor by signing this letter of intent to help us help you.

Thank you for your support,

The Officers and Members of

The Millsboro Fire Company

Name

Address 23561 Willow Drive Millsborn, Del 19966



P.O. BOX 83 MILLSBORO, DELAWARE 19966 STATION PHONE (302) 934-8359 FAX (302) 934-7960 www.millsborofire.com

July 14, 2021

Dear Friends and Neighbors,

The Millsboro Fire Company is looking to purchase the property at Millsboro Highway and Lewes Road to utilize it as a substation.

We currently have thirty-two volunteer members living west of US 113.

With the increasing traffic and the rapid growth of our community, The Millsboro Fire Company is trying to look forward and serve our community in the best way possible.

By having a substation on the west side, our response time to the station would be greatly reduced as well as to the safety of our volunteers responding to the station.

We hope to be good neighbors and stewards to both the families living around this property as well as the community.

Please support our endeavor by signing this letter of intent to help us help you.

Thank you for your support,

The Officers and Members of

The Millsboro Fire Company

Name

uchand Deloto

Address 30068 Lewis Rd



RATI PRODUCT DELOSPARIE 19246 PTATION, DECOMB PTETRICT, DATES PAR COLUS-47980

July 14, 2021

Dear Friends and Neighbors,

The Millsboro Fire Company is looking to purchase the property at Millsboro Highway and Lewes Road to utilize it as a substation.

We currently have thirty-two volunteer members living west of US 113.

With the increasing traffic and the rapid growth of our community, The Millsboro Fire Company is trying to look forward and serve our community in the best way possible.

By having a substation on the west side, our response time to the station would be greatly reduced as well as to the safety of our volunteers responding to the station.

We hope to be good neighbors and stewards to both the families living around this property as well as the community.

Please support our endeavor by signing this letter of intent to help us help you.

Thank you for your support,

The Officers and Members of

The Millsboro Fire Company

Name

Address

441 Tubridge Ct millisboro, DR 199400



PO BOX 82 MAI PROFICE DELAMARE INDEA REALIZE FOOK (1995-150-1555 1995-1995 1995-1995

July 14, 2021

Dear Friends and Neighbors,

The Millsboro Fire Company is looking to purchase the property at Millsboro Highway and Lewes Road to utilize it as a substation.

We currently have thirty-two volunteer members living west of US 113.

With the increasing traffic and the rapid growth of our community, The Millsboro Fire Company is trying to look forward and serve our community in the best way possible.

By having a substation on the west side, our response time to the station would be greatly reduced as well as to the safety of our volunteers responding to the station.

We hope to be good neighbors and stewards to both the families living around this property as well as the community.

Please support our endeavor by signing this letter of intent to help us help you.

Thank you for your support,

The Officers and Members of

The Millsboro Fire Company

Name OFRIP Address

1995



P.O. 构创 ()学 RELEISONCE DELAWARE ISSUE · 你们们还你了开始的心际。 (align print thereit

July 14, 2021

Dear Friends and Neighbors,

The Millsboro Fire Company is looking to purchase the property at Millsboro Highway and Lewes Road to utilize it as a substation.

We currently have thirty-two volunteer members living west of US 113.

With the increasing traffic and the rapid growth of our community, The Millsboro Fire Company is trying to look forward and serve our community in the best way possible.

By having a substation on the west side, our response time to the station would be greatly reduced as well as to the safety of our volunteers responding to the station.

We hope to be good neighbors and stewards to both the families living around this property as well as the community.

Please support our endeavor by signing this letter of intent to help us help you.

Thank you for your support,

The Officers and Members of

The Millsboro Fire Company

Name

Robin Robbert Address 29104 Lewis Rd



MILLSBORO FINE COMPANY, INC. PO DOX 85 RATEBORD DELAMABE 19:36

SHALFAR, FROM 19172-1913 - SAR 19172-1913 - SAR 19172-1913-1918

July 14, 2021

Dear Friends and Neighbors,

The Millsboro Fire Company is looking to purchase the property at Millsboro Highway and Lewes Road to utilize it as a substation.

We currently have thirty-two volunteer members living west of US 113.

With the increasing traffic and the rapid growth of our community, The Millsboro Fire Company is trying to look forward and serve our community in the best way possible.

By having a substation on the west side, our response time to the station would be greatly reduced as well as to the safety of our volunteers responding to the station.

We hope to be good neighbors and stewards to both the families living around this property as well as the community.

Please support our endeavor by signing this letter of intent to help us help you.

Thank you for your support,

The Officers and Members of

Name

Address



P.O. BOX 83 MILLSBORO, DELAWARE 19966 STATION PHONE (302) 934-8359 FAX (302) 934-7960 www.millsborofire.com

July 14, 2021

Dear Friends and Neighbors,

The Millsboro Fire Company is looking to purchase the property at Millsboro Highway and Lewes Road to utilize it as a substation.

We currently have thirty-two volunteer members living west of US 113.

With the increasing traffic and the rapid growth of our community, The Millsboro Fire Company is trying to look forward and serve our community in the best way possible.

By having a substation on the west side, our response time to the station would be greatly reduced as well as to the safety of our volunteers responding to the station.

We hope to be good neighbors and stewards to both the families living around this property as well as the community.

Please support our endeavor by signing this letter of intent to help us help you.

Thank you for your support,

The Officers and Members of

Name

Address



FIRE COMPANY. INC. MULSBORO

操作 格奇米语法 MILLSBORD DELAWARE 19965 STATION PHONE

July 14, 2021

Dear Friends and Neighbors,

The Millsboro Fire Company is looking to purchase the property at Millsboro Highway and Lewes Road to utilize it as a substation.

We currently have thirty-two volunteer members living west of US 113.

With the increasing traffic and the rapid growth of our community, The Millsboro Fire Company is trying to look forward and serve our community in the best way possible.

By having a substation on the west side, our response time to the station would be greatly reduced as well as to the safety of our volunteers responding to the station.

We hope to be good neighbors and stewards to both the families living around this property as well as the community.

Please support our endeavor by signing this letter of intent to help us help you.

Thank you for your support,

The Officers and Members of

Name

<u>nie Utkinson</u> ss <u>Moores Xing li</u>mit 51 Address



P.O. BOX 83 MILLSBORO, DELAWARE 19966 STATION PHONE (302) 934-8359 FAX (302) 934-7960 www.millsborofire.com

July 14, 2021

Dear Friends and Neighbors,

The Millsboro Fire Company is looking to purchase the property at Millsboro Highway and Lewes Road to utilize it as a substation.

We currently have thirty-two volunteer members living west of US 113.

With the increasing traffic and the rapid growth of our community, The Millsboro Fire Company is trying to look forward and serve our community in the best way possible.

By having a substation on the west side, our response time to the station would be greatly reduced as well as to the safety of our volunteers responding to the station.

We hope to be good neighbors and stewards to both the families living around this property as well as the community.

Please support our endeavor by signing this letter of intent to help us help you.

Thank you for your support,

The Officers and Members of

The Millsboro Fire Company

Name

Michael Burni

Address

Aress 30089 Lakevier RJ Millsborg DE 19116



RE COMPANY. INC. MILLSB(1141

P.O. BOX 83 STATION PROME

July 14, 2021

Dear Friends and Neighbors,

The Millsboro Fire Company is looking to purchase the property at Millsboro Highway and Lewes Road to utilize it as a substation.

We currently have thirty-two volunteer members living west of US 113.

With the increasing traffic and the rapid growth of our community, The Millsboro Fire Company is trying to look forward and serve our community in the best way possible.

By having a substation on the west side, our response time to the station would be greatly reduced as well as to the safety of our volunteers responding to the station.

We hope to be good neighbors and stewards to both the families living around this property as well as the community.

Please support our endeavor by signing this letter of intent to help us help you.

Thank you for your support,

The Officers and Members of

Name J

Address



FIRE COMPANY, INC. MILLSBORO 117× 83

()FLA-我為時間 10968

July 14, 2021

Dear Friends and Neighbors,

The Millsboro Fire Company is looking to purchase the property at Millsboro Highway and Lewes Road to utilize it as a substation.

We currently have thirty-two volunteer members living west of US 113.

With the increasing traffic and the rapid growth of our community, The Millsboro Fire Company is trying to look forward and serve our community in the best way possible.

By having a substation on the west side, our response time to the station would be greatly reduced as well as to the safety of our volunteers responding to the station.

We hope to be good neighbors and stewards to both the families living around this property as well as the community.

Please support our endeavor by signing this letter of intent to help us help you.

Thank you for your support,

The Officers and Members of

Name

Address 105 Moores Crussing # 22 Meleboro DE 19966



P.O. BOX 83 MILLSBORO, DELAWARE 19966 STATION PHONE (302) 934-8359 FAX (302) 934-7960 www.millsborofire.com

July 14, 2021

Dear Friends and Neighbors,

The Millsboro Fire Company is looking to purchase the property at Millsboro Highway and Lewes Road to utilize it as a substation.

We currently have thirty-two volunteer members living west of US 113.

With the increasing traffic and the rapid growth of our community, The Millsboro Fire Company is trying to look forward and serve our community in the best way possible.

By having a substation on the west side, our response time to the station would be greatly reduced as well as to the safety of our volunteers responding to the station.

We hope to be good neighbors and stewards to both the families living around this property as well as the community.

Please support our endeavor by signing this letter of intent to help us help you.

Thank you for your support,

The Officers and Members of

Name

Address

300/4 LAKEVIEN RO MILLI BOLG



P.O. BOX 83 MILLSBORO, DELAWARE 19966 STATION PHONE (302) 934-8359 FAX (302) 934-7960 www.millsborofire.com

July 14, 2021

Dear Friends and Neighbors,

The Millsboro Fire Company is looking to purchase the property at Millsboro Highway and Lewes Road to utilize it as a substation.

We currently have thirty-two volunteer members living west of US 113.

With the increasing traffic and the rapid growth of our community, The Millsboro Fire Company is trying to look forward and serve our community in the best way possible.

By having a substation on the west side, our response time to the station would be greatly reduced as well as to the safety of our volunteers responding to the station.

We hope to be good neighbors and stewards to both the families living around this property as well as the community.

Please support our endeavor by signing this letter of intent to help us help you.

Thank you for your support,

The Officers and Members of

Name

Address



PO POX 88 MALSBORO DELAWARE 18060 STATION (PROME (NOS) 9211-3368 CAX (SIG) 534-7500

July 14, 2021

Dear Friends and Neighbors,

The Millsboro Fire Company is looking to purchase the property at Millsboro Highway and Lewes Road to utilize it as a substation.

We currently have thirty-two volunteer members living west of US 113.

With the increasing traffic and the rapid growth of our community, The Millsboro Fire Company is trying to look forward and serve our community in the best way possible.

By having a substation on the west side, our response time to the station would be greatly reduced as well as to the safety of our volunteers responding to the station.

We hope to be good neighbors and stewards to both the families living around this property as well as the community.

Please support our endeavor by signing this letter of intent to help us help you.

Thank you for your support,

The Officers and Members of

Name

m Collins

Address

259 hand hd Milleboro PE 19966



P.O. BOX 83 MILEBORO, DELAWARE 19966 STATION PHONE (362) 931 5369 FAX (362) 934 7969

July 14, 2021

Dear Friends and Neighbors,

The Millsboro Fire Company is looking to purchase the property at Millsboro Highway and Lewes Road to utilize it as a substation.

We currently have thirty-two volunteer members living west of US 113.

With the increasing traffic and the rapid growth of our community, The Millsboro Fire Company is trying to look forward and serve our community in the best way possible.

By having a substation on the west side, our response time to the station would be greatly reduced as well as to the safety of our volunteers responding to the station.

We hope to be good neighbors and stewards to both the families living around this property as well as the community.

Please support our endeavor by signing this letter of intent to help us help you.

Thank you for your support,

The Officers and Members of

The Millsboro Fire Company

Name

ANP,

Address

Rd. Mills 3010 DE Lipmel.



P.O. BOX 85 Matteropic DELARASE 19968 PLACES - 5559 1 LAN (200) STA 7899

July 14, 2021

Dear Friends and Neighbors,

The Millsboro Fire Company is looking to purchase the property at Millsboro Highway and Lewes Road to utilize it as a substation.

We currently have thirty-two volunteer members living west of US 113.

With the increasing traffic and the rapid growth of our community, The Millsboro Fire Company is trying to look forward and serve our community in the best way possible.

By having a substation on the west side, our response time to the station would be greatly reduced as well as to the safety of our volunteers responding to the station.

We hope to be good neighbors and stewards to both the families living around this property as well as the community.

Please support our endeavor by signing this letter of intent to help us help you.

Thank you for your support,

The Officers and Members of

The Millsboro Fire Company

Name

0-111

Address 30498 Junes Store RA Millsborg, DE 19966



P.O. P.OX 85 BALLSHOFAN DELASARE VS266 STATEON: PELASARE VS266 STATEON: PELASARE TATEON: TATEON: TATEON: TATEON: COLLEGIA 7899

July 14, 2021

Dear Friends and Neighbors,

The Millsboro Fire Company is looking to purchase the property at Millsboro Highway and Lewes Road to utilize it as a substation.

We currently have thirty-two volunteer members living west of US 113.

With the increasing traffic and the rapid growth of our community, The Millsboro Fire Company is trying to look forward and serve our community in the best way possible.

By having a substation on the west side, our response time to the station would be greatly reduced as well as to the safety of our volunteers responding to the station.

We hope to be good neighbors and stewards to both the families living around this property as well as the community.

Please support our endeavor by signing this letter of intent to help us help you.

Thank you for your support,

The Officers and Members of

The Millsboro Fire Company

Name

Lestar Bilan

Address

26280 Handy Ad. Millborn De 19966



P.O. BOX 83 MILLSBORO, DELAWARE 19966 STATION PHONE (302) 934-8359 FAX (302) 934-7960 www.millsborofire.com

July 14, 2021

Dear Friends and Neighbors,

The Millsboro Fire Company is looking to purchase the property at Millsboro Highway and Lewes Road to utilize it as a substation.

We currently have thirty-two volunteer members living west of US 113.

With the increasing traffic and the rapid growth of our community, The Millsboro Fire Company is trying to look forward and serve our community in the best way possible.

By having a substation on the west side, our response time to the station would be greatly reduced as well as to the safety of our volunteers responding to the station.

We hope to be good neighbors and stewards to both the families living around this property as well as the community.

Please support our endeavor by signing this letter of intent to help us help you.

Thank you for your support,

The Officers and Members of

Name MOT

Address sbord.



P.O. BOX 83 MILLSBORO, DELAWARE 19966 STATION PHONE (302) 934-8359 FAX (302) 934-7960 www.millsborofire.com

July 14, 2021

Dear Friends and Neighbors,

The Millsboro Fire Company is looking to purchase the property at Millsboro Highway and Lewes Road to utilize it as a substation.

We currently have thirty-two volunteer members living west of US 113.

With the increasing traffic and the rapid growth of our community, The Millsboro Fire Company is trying to look forward and serve our community in the best way possible.

By having a substation on the west side, our response time to the station would be greatly reduced as well as to the safety of our volunteers responding to the station.

We hope to be good neighbors and stewards to both the families living around this property as well as the community.

Please support our endeavor by signing this letter of intent to help us help you.

Thank you for your support,

The Officers and Members of



P.O. BOX 83 MILLSBORO, DELAWARE 19966 STATION PHONE (302) 934-8359 FAX (302) 934-7960 www.millsborofire.com

July 14, 2021

Dear Friends and Neighbors,

The Millsboro Fire Company is looking to purchase the property at Millsboro Highway and Lewes Road to utilize it as a substation.

We currently have thirty-two volunteer members living west of US 113.

With the increasing traffic and the rapid growth of our community, The Millsboro Fire Company is trying to look forward and serve our community in the best way possible.

By having a substation on the west side, our response time to the station would be greatly reduced as well as to the safety of our volunteers responding to the station.

We hope to be good neighbors and stewards to both the families living around this property as well as the community.

Please support our endeavor by signing this letter of intent to help us help you.

Thank you for your support,

The Officers and Members of

Name - 12//

Address Godwin school Road Millsbord DE 19966



FO BOX 83 MHLSBORO, DELAWARE 19960 STATION FHONE (302) 934 5359 FAX (302) 934 7960

July 14, 2021

Dear Friends and Neighbors,

The Millsboro Fire Company is looking to purchase the property at Millsboro Highway and Lewes Road to utilize it as a substation.

We currently have thirty-two volunteer members living west of US 113.

With the increasing traffic and the rapid growth of our community, The Millsboro Fire Company is trying to look forward and serve our community in the best way possible.

By having a substation on the west side, our response time to the station would be greatly reduced as well as to the safety of our volunteers responding to the station.

We hope to be good neighbors and stewards to both the families living around this property as well as the community.

Please support our endeavor by signing this letter of intent to help us help you.

Thank you for your support,

The Officers and Members of

The Millsboro Fire Company

Name

John & Keni Justice

Address

30822 Acud Rd. mills3010 DE 19966

July 14, 2021

Dear Friends and Neighbors,

The Millsboro Fire Company is looking to purchase the property at Millsboro Highway and Lewes Road to utilize it as a substation.

We currently have thirty-two volunteer members living west of US 113.

With the increasing traffic and the rapid growth of our community, The Millsboro Fire Company is trying to look forward and serve our community in the best way possible.

By having a substation on the west side, our response time to the station would be greatly reduced as well as to the safety of our volunteers responding to the station.

We hope to be good neighbors and stewards to both the families living around this property as well as the community.

Please support our endeavor by signing this letter of intent to help us help you.

Thank you for your support,

The Officers and Members of

Name

Address 22750 Carey Campte Address

MILLSBORGFRH COMPANY, INC.

July 14, 2021

Dear Friends and Neighbors,

The Millsboro Fire Company is looking to purchase the property at Millsboro Highway and Lewes Road to utilize it as a substation.

We currently have thirty-two volunteer members living west of US 113.

With the increasing traffic and the rapid growth of our community, The Millsboro Fire Company is trying to look forward and serve our community in the best way possible.

By having a substation on the west side, our response time to the station would be greatly reduced as well as to the safety of our volunteers responding to the station.

We hope to be good neighbors and stewards to both the families living around this property as well as the community.

Please support our endeavor by signing this letter of intent to help us help you.

Thank you for your support,

The Officers and Members of

The Millsboro Fire Company

Name

Nathan & Deth Evans

Address

15 Parkir De millibre De 19966

MILLSBORG FULL COMPARY INC.

July 14, 2021

Dear Friends and Neighbors,

The Millsboro Fire Company is looking to purchase the property at Millsboro Highway and Lewes Road to utilize it as a substation.

We currently have thirty-two volunteer members living west of US 113.

With the increasing traffic and the rapid growth of our community, The Millsboro Fire Company is trying to look forward and serve our community in the best way possible.

By having a substation on the west side, our response time to the station would be greatly reduced as well as to the safety of our volunteers responding to the station.

We hope to be good neighbors and stewards to both the families living around this property as well as the community.

Please support our endeavor by signing this letter of intent to help us help you.

Thank you for your support,

The Officers and Members of

The Millsboro Fire Company

Name

Christopher & Kate Lind

Address

6 Lewis Drive, Millsbord

MILLSBOHO FITE CUMPANY INC

July 14, 2021

Dear Friends and Neighbors,

The Millsboro Fire Company is looking to purchase the property at Millsboro Highway and Lewes Road to utilize it as a substation.

We currently have thirty-two volunteer members living west of US 113.

With the increasing traffic and the rapid growth of our community, The Millsboro Fire Company is trying to look forward and serve our community in the best way possible.

By having a substation on the west side, our response time to the station would be greatly reduced as well as to the safety of our volunteers responding to the station.

We hope to be good neighbors and stewards to both the families living around this property as well as the community.

Please support our endeavor by signing this letter of intent to help us help you.

Thank you for your support,

The Officers and Members of

The Millsboro Fire Company

Name

emmeter Jes

Address

3 Parken On millobers De 19946

July 14, 2021

Dear Friends and Neighbors,

The Millsboro Fire Company is looking to purchase the property at Millsboro Highway and Lewes Road to utilize it as a substation.

We currently have thirty-two volunteer members living west of US 113.

With the increasing traffic and the rapid growth of our community, The Millsboro Fire Company is trying to look forward and serve our community in the best way possible.

By having a substation on the west side, our response time to the station would be greatly reduced as well as to the safety of our volunteers responding to the station.

We hope to be good neighbors and stewards to both the families living around this property as well as the community.

Please support our endeavor by signing this letter of intent to help us help you.

Thank you for your support,

The Officers and Members of

The Millsboro Fire Company

Name

Mark & Paula Rogers

Address

29766 Revel Road, Millsborn



July 14, 2021

Dear Friends and Neighbors,

The Millsboro Fire Company is looking to purchase the property at Millsboro Highway and Lewes Road to utilize it as a substation.

We currently have thirty-two volunteer members living west of US 113.

With the increasing traffic and the rapid growth of our community, The Millsboro Fire Company is trying to look forward and serve our community in the best way possible.

By having a substation on the west side, our response time to the station would be greatly reduced as well as to the safety of our volunteers responding to the station.

We hope to be good neighbors and stewards to both the families living around this property as well as the community.

Please support our endeavor by signing this letter of intent to help us help you.

Thank you for your support,

The Officers and Members of

Name

Jammy

Address

22778 Careys Camp Rd Millsbord DE 19966



P.O. BOX 83 MILLSBORO, DELAWARE 19966 STATION PHONE (302) 934-8359 FAX (302) 934-7960 www.millsborofire.com

July 14, 2021

Dear Friends and Neighbors,

The Millsboro Fire Company is looking to purchase the property at Millsboro Highway and Lewes Road to utilize it as a substation.

We currently have thirty-two volunteer members living west of US 113.

With the increasing traffic and the rapid growth of our community, The Millsboro Fire Company is trying to look forward and serve our community in the best way possible.

By having a substation on the west side, our response time to the station would be greatly reduced as well as to the safety of our volunteers responding to the station.

We hope to be good neighbors and stewards to both the families living around this property as well as the community.

Please support our endeavor by signing this letter of intent to help us help you.

Thank you for your support,

The Officers and Members of

Name

Address

gke view



P.O. BOX 83 MILLSBORO, DELAWARE 19966 STATION PHONE (302) 934-8359 FAX (302) 934-7960 www.millsborofire.com

July 14, 2021

Dear Friends and Neighbors,

The Millsboro Fire Company is looking to purchase the property at Millsboro Highway and Lewes Road to utilize it as a substation.

We currently have thirty-two volunteer members living west of US 113.

With the increasing traffic and the rapid growth of our community, The Millsboro Fire Company is trying to look forward and serve our community in the best way possible.

By having a substation on the west side, our response time to the station would be greatly reduced as well as to the safety of our volunteers responding to the station.

We hope to be good neighbors and stewards to both the families living around this property as well as the community.

Please support our endeavor by signing this letter of intent to help us help you.

Thank you for your support,

The Officers and Members of

Name Address



P.O. BOX 83 MILLSBORO, DELAWARE 19966 STATION PHONE (302) 934-8359 FAX (302) 934-7960 www.millsborofire.com

July 14, 2021

Dear Friends and Neighbors,

The Millsboro Fire Company is looking to purchase the property at Millsboro Highway and Lewes Road to utilize it as a substation.

We currently have thirty-two volunteer members living west of US 113.

With the increasing traffic and the rapid growth of our community, The Millsboro Fire Company is trying to look forward and serve our community in the best way possible.

By having a substation on the west side, our response time to the station would be greatly reduced as well as to the safety of our volunteers responding to the station.

We hope to be good neighbors and stewards to both the families living around this property as well as the community.

Please support our endeavor by signing this letter of intent to help us help you.

Thank you for your support,

The Officers and Members of

Name

Address 23101 Jaken dan



P.O. BOX 83 MILLSBORO, DELAWARE 19966 STATION PHONE (302) 934-8359 FAX (302) 934-7960 www.millsborofire.com

July 14, 2021

Dear Friends and Neighbors,

The Millsboro Fire Company is looking to purchase the property at Millsboro Highway and Lewes Road to utilize it as a substation.

We currently have thirty-two volunteer members living west of US 113.

With the increasing traffic and the rapid growth of our community, The Millsboro Fire Company is trying to look forward and serve our community in the best way possible.

By having a substation on the west side, our response time to the station would be greatly reduced as well as to the safety of our volunteers responding to the station.

We hope to be good neighbors and stewards to both the families living around this property as well as the community.

Please support our endeavor by signing this letter of intent to help us help you.

Thank you for your support,

The Officers and Members of

Name

Address 33096 LAICEVIEW DR



P.O. BOX 83 MILLSBORO, DELAWARE 19966 STATION PHONE (302) 934-8359 FAX (302) 934-7960 www.millsborofire.com

July 14, 2021

Dear Friends and Neighbors,

The Millsboro Fire Company is looking to purchase the property at Millsboro Highway and Lewes Road to utilize it as a substation.

We currently have thirty-two volunteer members living west of US 113.

With the increasing traffic and the rapid growth of our community, The Millsboro Fire Company is trying to look forward and serve our community in the best way possible.

By having a substation on the west side, our response time to the station would be greatly reduced as well as to the safety of our volunteers responding to the station.

We hope to be good neighbors and stewards to both the families living around this property as well as the community.

Please support our endeavor by signing this letter of intent to help us help you.

Thank you for your support,

The Officers and Members of

Name Address



P.O. BOX 83 MILLSBORO, DELAWARE 19966 STATION PHONE (302) 934-8359 FAX (302) 934-7960 www.millsborofire.com

July 14, 2021

Dear Friends and Neighbors,

The Millsboro Fire Company is looking to purchase the property at Millsboro Highway and Lewes Road to utilize it as a substation.

We currently have thirty-two volunteer members living west of US 113.

With the increasing traffic and the rapid growth of our community, The Millsboro Fire Company is trying to look forward and serve our community in the best way possible.

By having a substation on the west side, our response time to the station would be greatly reduced as well as to the safety of our volunteers responding to the station.

We hope to be good neighbors and stewards to both the families living around this property as well as the community.

Please support our endeavor by signing this letter of intent to help us help you.

Thank you for your support,

The Officers and Members of

Name Address



PCO FRONTOS EALES (1990) (ALESCO (ALES

July 14, 2021

Dear Friends and Neighbors,

The Millsboro Fire Company is looking to purchase the property at Millsboro Highway and Lewes Road to utilize it as a substation.

We currently have thirty-two volunteer members living west of US 113.

With the increasing traffic and the rapid growth of our community, The Millsboro Fire Company is trying to look forward and serve our community in the best way possible.

By having a substation on the west side, our response time to the station would be greatly reduced as well as to the safety of our volunteers responding to the station.

We hope to be good neighbors and stewards to both the families living around this property as well as the community.

Please support our endeavor by signing this letter of intent to help us help you.

Thank you for your support,

The Officers and Members of

Name

Address

<u>30371 Mumford Kel</u> Millsboro, De. 19966



12(1) 12(1) (AR)

July 14, 2021

Dear Friends and Neighbors,

The Millsboro Fire Company is looking to purchase the property at Millsboro Highway and Lewes Road to utilize it as a substation.

We currently have thirty-two volunteer members living west of US 113.

With the increasing traffic and the rapid growth of our community, The Millsboro Fire Company is trying to look forward and serve our community in the best way possible.

By having a substation on the west side, our response time to the station would be greatly reduced as well as to the safety of our volunteers responding to the station.

We hope to be good neighbors and stewards to both the families living around this property as well as the community.

Please support our endeavor by signing this letter of intent to help us help you.

Thank you for your support,

The Officers and Members of

Name

Address

undord Rd.



P() EOK 85 EATT SHOLO, IELAAAABE 19300 STATOL, IELAAAABE 19300 (3051 911-5365 TAN (3051 911-5365 TAN (3051 911-5365 TAN (3051 911-5365

July 14, 2021

Dear Friends and Neighbors,

The Millsboro Fire Company is looking to purchase the property at Millsboro Highway and Lewes Road to utilize it as a substation.

We currently have thirty-two volunteer members living west of US 113.

With the increasing traffic and the rapid growth of our community, The Millsboro Fire Company is trying to look forward and serve our community in the best way possible.

By having a substation on the west side, our response time to the station would be greatly reduced as well as to the safety of our volunteers responding to the station.

We hope to be good neighbors and stewards to both the families living around this property as well as the community.

Please support our endeavor by signing this letter of intent to help us help you.

Thank you for your support,

The Officers and Members of

The Millsboro Fire Company

Name

Address

30165



PL) BOX 65 MIT SPOND, DELAWARE 19316 MIT SPOND, DELAWARE 19316 MIT SPOND MIT SPOND MIT SPOND MIT SPOND MIT SPOND

July 14, 2021

Dear Friends and Neighbors,

The Millsboro Fire Company is looking to purchase the property at Millsboro Highway and Lewes Road to utilize it as a substation.

We currently have thirty-two volunteer members living west of US 113.

With the increasing traffic and the rapid growth of our community, The Millsboro Fire Company is trying to look forward and serve our community in the best way possible.

By having a substation on the west side, our response time to the station would be greatly reduced as well as to the safety of our volunteers responding to the station.

We hope to be good neighbors and stewards to both the families living around this property as well as the community.

Please support our endeavor by signing this letter of intent to help us help you.

Thank you for your support,

The Officers and Members of

The Millsboro Fire Company

Name

Address 29980 MINSboro HWY, MINSboro De 19966



PUD PUV 655 PATE GROUND PELAWARE 19966 STATION CHONE PRATECT 19560 CAS (30545366-7850

July 14, 2021

Dear Friends and Neighbors,

The Millsboro Fire Company is looking to purchase the property at Millsboro Highway and Lewes Road to utilize it as a substation.

We currently have thirty-two volunteer members living west of US 113.

With the increasing traffic and the rapid growth of our community, The Millsboro Fire Company is trying to look forward and serve our community in the best way possible.

By having a substation on the west side, our response time to the station would be greatly reduced as well as to the safety of our volunteers responding to the station.

We hope to be good neighbors and stewards to both the families living around this property as well as the community.

Please support our endeavor by signing this letter of intent to help us help you.

Thank you for your support,

The Officers and Members of

The Millsboro Fire Company

Name

Corrado Constarction Company (Kevin Rouce)

Address

29864 Millsborg Hishury Millsborg, DE 19966



PO POX 83 MATSING DELAWARE POTA STATSING PRODE DESCRIPTIONE (202) SOM 7025

July 14, 2021

Dear Friends and Neighbors,

The Millsboro Fire Company is looking to purchase the property at Millsboro Highway and Lewes Road to utilize it as a substation.

We currently have thirty-two volunteer members living west of US 113.

With the increasing traffic and the rapid growth of our community, The Millsboro Fire Company is trying to look forward and serve our community in the best way possible.

By having a substation on the west side, our response time to the station would be greatly reduced as well as to the safety of our volunteers responding to the station.

We hope to be good neighbors and stewards to both the families living around this property as well as the community.

Please support our endeavor by signing this letter of intent to help us help you.

Thank you for your support,

The Officers and Members of

The Millsboro Fire Company

Name Benton - Business amer, State Fam Insur Address

Millsborn, DE 19960

Kim Benton RIC P® Agent 29848 Millsboro High way Millsboro, DE 19966-3604 Bus 302-934-9393 Fax 302-934-9309 kim@kimbenton.com

NMLS #139716 NMLS MLO #1 76725 ML_O License #MLO-176725 The greatest complimer⊐t you can give is a referral.

🙈 State Farn



Lard History (CL 2000 ar 10000 (AATION 710 1400 (AATION 710 1400 (AITON 710 1400 (AITON 710 1400) (AITON 710 1400)

July 14, 2021

Dear Friends and Neighbors,

The Millsboro Fire Company is looking to purchase the property at Millsboro Highway and Lewes Road to utilize it as a substation.

We currently have thirty-two volunteer members living west of US 113.

With the increasing traffic and the rapid growth of our community, The Millsboro Fire Company is trying to look forward and serve our community in the best way possible.

By having a substation on the west side, our response time to the station would be greatly reduced as well as to the safety of our volunteers responding to the station.

We hope to be good neighbors and stewards to both the families living around this property as well as the community.

Please support our endeavor by signing this letter of intent to help us help you.

Thank you for your support,

The Officers and Members of

The Millsboro Fire Company

Name

Red Alask

Address

ed



P.O. BOX 83 MILLSBORO, DELAWARE 19966 STATION PHONE (302) 934-8359 FAX (302) 934-7960 www.millsborofire.com

July 14, 2021

Dear Friends and Neighbors,

The Millsboro Fire Company is looking to purchase the property at Millsboro Highway and Lewes Road to utilize it as a substation.

We currently have thirty-two volunteer members living west of US 113.

With the increasing traffic and the rapid growth of our community, The Millsboro Fire Company is trying to look forward and serve our community in the best way possible.

By having a substation on the west side, our response time to the station would be greatly reduced as well as to the safety of our volunteers responding to the station.

We hope to be good neighbors and stewards to both the families living around this property as well as the community.

Please support our endeavor by signing this letter of intent to help us help you.

Thank you for your support,

The Officers and Members of

The Millsboro Fire Company

Name

Address

16 LAREVIEN I



P.O. BOX 83 MILLSBORO, DELAWARE 19966 STATION PHONE (302) 934-8359 FAX (302) 934-7960 www.millsborofire.com

July 14, 2021

Dear Friends and Neighbors,

The Millsboro Fire Company is looking to purchase the property at Millsboro Highway and Lewes Road to utilize it as a substation.

We currently have thirty-two volunteer members living west of US 113.

With the increasing traffic and the rapid growth of our community, The Millsboro Fire Company is trying to look forward and serve our community in the best way possible.

By having a substation on the west side, our response time to the station would be greatly reduced as well as to the safety of our volunteers responding to the station.

We hope to be good neighbors and stewards to both the families living around this property as well as the community.

Please support our endeavor by signing this letter of intent to help us help you.

Thank you for your support,

The Officers and Members of

Name



EO KOX 83 MALEROND DELAMANE 19966 STATION FROME

July 14, 2021

Dear Friends and Neighbors,

The Millsboro Fire Company is looking to purchase the property at Millsboro Highway and Lewes Road to utilize it as a substation.

We currently have thirty-two volunteer members living west of US 113.

With the increasing traffic and the rapid growth of our community, The Millsboro Fire Company is trying to look forward and serve our community in the best way possible.

By having a substation on the west side, our response time to the station would be greatly reduced as well as to the safety of our volunteers responding to the station.

We hope to be good neighbors and stewards to both the families living around this property as well as the community.

Please support our endeavor by signing this letter of intent to help us help you.

Thank you for your support,

The Officers and Members of

Name Address 29820 Lewis Rd.



F.O. BOX 88 MILLSROFTO DELAWARE 19966 STATION FHOME (302) SE4 5575 TAX (302) SE4 7560

July 14, 2021

Dear Friends and Neighbors,

The Millsboro Fire Company is looking to purchase the property at Millsboro Highway and Lewes Road to utilize it as a substation.

We currently have thirty-two volunteer members living west of US 113.

With the increasing traffic and the rapid growth of our community, The Millsboro Fire Company is trying to look forward and serve our community in the best way possible.

By having a substation on the west side, our response time to the station would be greatly reduced as well as to the safety of our volunteers responding to the station.

We hope to be good neighbors and stewards to both the families living around this property as well as the community.

Please support our endeavor by signing this letter of intent to help us help you.

Thank you for your support,

The Officers and Members of

The Millsboro Fire Company

Name

him T. Mc Comil

Address

30090 2=Wis Kend M:11-1600 DE 19966



PO FOX 85 Mail SEOFIO, DELAWARE 19066 STATION PHONE Land PHONE PAGE 2010 PHONE 2011 SEC (2012) PAA 7800

July 14, 2021

Dear Friends and Neighbors,

The Millsboro Fire Company is looking to purchase the property at Millsboro Highway and Lewes Road to utilize it as a substation.

We currently have thirty-two volunteer members living west of US 113.

With the increasing traffic and the rapid growth of our community, The Millsboro Fire Company is trying to look forward and serve our community in the best way possible.

By having a substation on the west side, our response time to the station would be greatly reduced as well as to the safety of our volunteers responding to the station.

We hope to be good neighbors and stewards to both the families living around this property as well as the community.

Please support our endeavor by signing this letter of intent to help us help you.

Thank you for your support,

The Officers and Members of

The Millsboro Fire Company

Name

Frald W. Hocker, Jn.

Address

30378 Munford Rd Millshoro DE 19946



MILLSBORO FIRE COMPANY, INC. PO BOX 85 MILEROPHO DELAPRAME 19200 SIAT/ON THORE TAX (SIGTS-14/989)

July 14, 2021

Dear Friends and Neighbors,

The Millsboro Fire Company is looking to purchase the property at Millsboro Highway and Lewes Road to utilize it as a substation.

We currently have thirty-two volunteer members living west of US 113.

With the increasing traffic and the rapid growth of our community, The Millsboro Fire Company is trying to look forward and serve our community in the best way possible.

By having a substation on the west side, our response time to the station would be greatly reduced as well as to the safety of our volunteers responding to the station.

We hope to be good neighbors and stewards to both the families living around this property as well as the community.

Please support our endeavor by signing this letter of intent to help us help you.

Thank you for your support,

The Officers and Members of

Name J Jones Store Rd millsbord



BOLISHOLD DELEVERE 19206 和位于2月1日的时代 1406161515699

July 14, 2021

Dear Friends and Neighbors,

The Millsboro Fire Company is looking to purchase the property at Millsboro Highway and Lewes Road to utilize it as a substation.

We currently have thirty-two volunteer members living west of US 113.

With the increasing traffic and the rapid growth of our community, The Millsboro Fire Company is trying to look forward and serve our community in the best way possible.

By having a substation on the west side, our response time to the station would be greatly reduced as well as to the safety of our volunteers responding to the station.

We hope to be good neighbors and stewards to both the families living around this property as well as the community.

Please support our endeavor by signing this letter of intent to help us help you.

Thank you for your support,

The Officers and Members of

The Millsboro Fire Company

Name

ress 11.97 Junes Store Rol Address Millsborg DE 19966



PO NAN 65 MALEBORG, DELAMARE 19366 READINE 1960 PERENDE 1967 PERENDE 1967 (2020 514 7889)

July 14, 2021

Dear Friends and Neighbors,

The Millsboro Fire Company is looking to purchase the property at Millsboro Highway and Lewes Road to utilize it as a substation.

We currently have thirty-two volunteer members living west of US 113.

With the increasing traffic and the rapid growth of our community, The Millsboro Fire Company is trying to look forward and serve our community in the best way possible.

By having a substation on the west side, our response time to the station would be greatly reduced as well as to the safety of our volunteers responding to the station.

We hope to be good neighbors and stewards to both the families living around this property as well as the community.

Please support our endeavor by signing this letter of intent to help us help you.

Thank you for your support,

The Officers and Members of

The Millsboro Fire Company

Name

2801

Address

20958 Brunswick



MO PLAK 65 MALERIKOLO LELAWASHE 19306 SANASH PERME PERAMIAN PERAMIAN PERAMIAN

July 14, 2021

Dear Friends and Neighbors,

The Millsboro Fire Company is looking to purchase the property at Millsboro Highway and Lewes Road to utilize it as a substation.

We currently have thirty-two volunteer members living west of US 113.

With the increasing traffic and the rapid growth of our community, The Millsboro Fire Company is trying to look forward and serve our community in the best way possible.

By having a substation on the west side, our response time to the station would be greatly reduced as well as to the safety of our volunteers responding to the station.

We hope to be good neighbors and stewards to both the families living around this property as well as the community.

Please support our endeavor by signing this letter of intent to help us help you.

Thank you for your support,

The Officers and Members of

Name

Address Millsborg,



P.O FOX 83 RELEBORD DELAWARE WIND 空风空水、南欧地 $\{[a_1^{(i)},a_2^{(i)},a_3^{(i)},a_$ $(\mathbb{P}(j)) \in \mathbb{P}_{2^{k+1}}(\mathbb{P}_{2^{k+1}})$

July 14, 2021

Dear Friends and Neighbors,

The Millsboro Fire Company is looking to purchase the property at Millsboro Highway and Lewes Road to utilize it as a substation.

We currently have thirty-two volunteer members living west of US 113.

With the increasing traffic and the rapid growth of our community, The Millsboro Fire Company is trying to look forward and serve our community in the best way possible.

By having a substation on the west side, our response time to the station would be greatly reduced as well as to the safety of our volunteers responding to the station.

We hope to be good neighbors and stewards to both the families living around this property as well as the community.

Please support our endeavor by signing this letter of intent to help us help you.

Thank you for your support,

The Officers and Members of

Name

<u>EBrenda</u> Hickman <u>tardscrabble</u> Rd Address 03/04



P.O. (SOX 85 RALEBORG: DELASPARE 19060 PLATAIN (PROME PLAY, SOM 55579 1.4.5 (202) 5.567999

July 14, 2021

Dear Friends and Neighbors,

The Millsboro Fire Company is looking to purchase the property at Millsboro Highway and Lewes Road to utilize it as a substation.

We currently have thirty-two volunteer members living west of US 113.

With the increasing traffic and the rapid growth of our community, The Millsboro Fire Company is trying to look forward and serve our community in the best way possible.

By having a substation on the west side, our response time to the station would be greatly reduced as well as to the safety of our volunteers responding to the station.

We hope to be good neighbors and stewards to both the families living around this property as well as the community.

Please support our endeavor by signing this letter of intent to help us help you.

Thank you for your support,

The Officers and Members of

The Millsboro Fire Company

Name

Tim + Vikki Blades

Address

35062 Wright Way Milliam DE 19966



P.O. BOY BE RALESEORO DELASYATIENSEO BLATEON PHONE PARE 904 35459 1 5 4 (202) 934 7890

July 14, 2021

Dear Friends and Neighbors,

The Millsboro Fire Company is looking to purchase the property at Millsboro Highway and Lewes Road to utilize it as a substation.

We currently have thirty-two volunteer members living west of US 113.

With the increasing traffic and the rapid growth of our community, The Millsboro Fire Company is trying to look forward and serve our community in the best way possible.

By having a substation on the west side, our response time to the station would be greatly reduced as well as to the safety of our volunteers responding to the station.

We hope to be good neighbors and stewards to both the families living around this property as well as the community.

Please support our endeavor by signing this letter of intent to help us help you.

Thank you for your support,

The Officers and Members of

Name

ristopher

Conaway of Willsborro, DE Address 30225



PO BOX 83 MITERORO DELAWARE 1996 STATION CROME PLEA 921 5352 CAN (355) 934 5500

July 14, 2021

Dear Friends and Neighbors,

The Millsboro Fire Company is looking to purchase the property at Millsboro Highway and Lewes Road to utilize it as a substation.

We currently have thirty-two volunteer members living west of US 113.

With the increasing traffic and the rapid growth of our community, The Millsboro Fire Company is trying to look forward and serve our community in the best way possible.

By having a substation on the west side, our response time to the station would be greatly reduced as well as to the safety of our volunteers responding to the station.

We hope to be good neighbors and stewards to both the families living around this property as well as the community.

Please support our endeavor by signing this letter of intent to help us help you.

Thank you for your support,

The Officers and Members of

The Millsboro Fire Company

Name

lastit.

Address Millsboro DE 19966



12011 83 MATERIAN DELAMANE 1996 PAGE NO NONE (A.19), Split (Split) 四百万万万万万万

July 14, 2021

Dear Friends and Neighbors,

The Millsboro Fire Company is looking to purchase the property at Millsboro Highway and Lewes Road to utilize it as a substation.

We currently have thirty-two volunteer members living west of US 113.

With the increasing traffic and the rapid growth of our community, The Millsboro Fire Company is trying to look forward and serve our community in the best way possible.

By having a substation on the west side, our response time to the station would be greatly reduced as well as to the safety of our volunteers responding to the station.

We hope to be good neighbors and stewards to both the families living around this property as well as the community.

Please support our endeavor by signing this letter of intent to help us help you.

Thank you for your support,

The Officers and Members of

The Millsboro Fire Company

Name

Address 29806 Lewis Road DE1991000 Ilsbord



P.O. BOX 85 841 (PROPO, DELAMARE 17350 9 (ATP)N 7 POME 1 402, 901 3559 5-44 (302) 5-4-7860

July 14, 2021

Dear Friends and Neighbors,

The Millsboro Fire Company is looking to purchase the property at Millsboro Highway and Lewes Road to utilize it as a substation.

We currently have thirty-two volunteer members living west of US 113.

With the increasing traffic and the rapid growth of our community, The Millsboro Fire Company is trying to look forward and serve our community in the best way possible.

By having a substation on the west side, our response time to the station would be greatly reduced as well as to the safety of our volunteers responding to the station.

We hope to be good neighbors and stewards to both the families living around this property as well as the community.

Please support our endeavor by signing this letter of intent to help us help you.

Thank you for your support,

The Officers and Members of

Name

Address 2976



MILLSBORD FIRE COMPANY, INC.

P.O. ROX 83 MULERACERO DELAMARE 19300 REALEMA CHONE PARA 934 3559 FAR (2021 935 7960

July 14, 2021

Dear Friends and Neighbors,

The Millsboro Fire Company is looking to purchase the property at Millsboro Highway and Lewes Road to utilize it as a substation.

We currently have thirty-two volunteer members living west of US 113.

With the increasing traffic and the rapid growth of our community, The Millsboro Fire Company is trying to look forward and serve our community in the best way possible.

By having a substation on the west side, our response time to the station would be greatly reduced as well as to the safety of our volunteers responding to the station.

We hope to be good neighbors and stewards to both the families living around this property as well as the community.

Please support our endeavor by signing this letter of intent to help us help you.

Thank you for your support,

The Officers and Members of

Name Address

Lewis Road Millshow DE 19966



MILLSBORG FINE COMPANY, INC.

PO BOX 83 MALEBORIO DELAMASE 19366 MALEJN (PONE LENG BOX 3568 1 LENG 804 3568 1 LENG (242) 5 - 27860

July 14, 2021

Dear Friends and Neighbors,

The Millsboro Fire Company is looking to purchase the property at Millsboro Highway and Lewes Road to utilize it as a substation.

We currently have thirty-two volunteer members living west of US 113.

With the increasing traffic and the rapid growth of our community, The Millsboro Fire Company is trying to look forward and serve our community in the best way possible.

By having a substation on the west side, our response time to the station would be greatly reduced as well as to the safety of our volunteers responding to the station.

We hope to be good neighbors and stewards to both the families living around this property as well as the community.

Please support our endeavor by signing this letter of intent to help us help you.

Thank you for your support,

The Officers and Members of

Address



MILLSBORO FIRE COMPANY, INC.

P.O. BOX 83 MILLSBORO, DELAWARE 19966 STATION PHONE (302) 934-8359 FAX (302) 934-7960 www.millsborofire.com

July 14, 2021

Dear Friends and Neighbors,

The Millsboro Fire Company is looking to purchase the property at Millsboro Highway and Lewes Road to utilize it as a substation.

We currently have thirty-two volunteer members living west of US 113.

With the increasing traffic and the rapid growth of our community, The Millsboro Fire Company is trying to look forward and serve our community in the best way possible.

By having a substation on the west side, our response time to the station would be greatly reduced as well as to the safety of our volunteers responding to the station.

We hope to be good neighbors and stewards to both the families living around this property as well as the community.

Please support our endeavor by signing this letter of intent to help us help you.

Thank you for your support,

The Officers and Members of

Name

Address 23557 WILLOW DAV MILLOW DE 19914



MILLSBORO FIRE COMPANY, INC.

P () BOX 83 MULSBORO, DELAWARE 19966 STATION PHONE (902) 833-8359 FAX (302) 934-7900

July 14, 2021

Dear Friends and Neighbors,

The Millsboro Fire Company is looking to purchase the property at Millsboro Highway and Lewes Road to utilize it as a substation.

We currently have thirty-two volunteer members living west of US 113.

With the increasing traffic and the rapid growth of our community, The Millsboro Fire Company is trying to look forward and serve our community in the best way possible.

By having a substation on the west side, our response time to the station would be greatly reduced as well as to the safety of our volunteers responding to the station.

We hope to be good neighbors and stewards to both the families living around this property as well as the community.

Please support our endeavor by signing this letter of intent to help us help you.

Thank you for your support,

The Officers and Members of

Name

Address 113 Moores Xing Unit 51



MILLSBORO FINE COMPANY, INC.

P.O. P.OK 83 MILLISSONO DELASYAPIE 1994 PLANE MONE REPORT SET PAGE 44750

July 14, 2021

Dear Friends and Neighbors,

The Millsboro Fire Company is looking to purchase the property at Millsboro Highway and Lewes Road to utilize it as a substation.

We currently have thirty-two volunteer members living west of US 113.

With the increasing traffic and the rapid growth of our community, The Millsboro Fire Company is trying to look forward and serve our community in the best way possible.

By having a substation on the west side, our response time to the station would be greatly reduced as well as to the safety of our volunteers responding to the station.

We hope to be good neighbors and stewards to both the families living around this property as well as the community.

Please support our endeavor by signing this letter of intent to help us help you.


Thank you for your support,

The Officers and Members of

Name Kust

Address S(d) Millsboro, DE. 19966

Alastaka Laka



MILLSBORD ANE COMPANY, INC.

PO ROX 85 MILENSIO LELAMARE VARA PLATON PROM PLATE PLATER PLATE A 7951

July 14, 2021

Dear Friends and Neighbors,

The Millsboro Fire Company is looking to purchase the property at Millsboro Highway and Lewes Road to utilize it as a substation.

We currently have thirty-two volunteer members living west of US 113.

With the increasing traffic and the rapid growth of our community, The Millsboro Fire Company is trying to look forward and serve our community in the best way possible.

By having a substation on the west side, our response time to the station would be greatly reduced as well as to the safety of our volunteers responding to the station.

We hope to be good neighbors and stewards to both the families living around this property as well as the community.

Please support our endeavor by signing this letter of intent to help us help you.

Thank you for your support,

The Officers and Members of

The Millsboro Fire Company

Name ielle

Address 91 19966 MUINS

ALL I Lalier



MILLSBORD FIRE COMPANY, INC.

PLO 1922-85 MITTRACE OF DELAMADIC 1983 O FINTER FROM FROM FROM FROM FROM FROM FROM FROM FROM

July 14, 2021

Dear Friends and Neighbors,

The Millsboro Fire Company is looking to purchase the property at Millsboro Highway and Lewes Road to utilize it as a substation.

We currently have thirty-two volunteer members living west of US 113.

With the increasing traffic and the rapid growth of our community, The Millsboro Fire Company is trying to look forward and serve our community in the best way possible.

By having a substation on the west side, our response time to the station would be greatly reduced as well as to the safety of our volunteers responding to the station.

We hope to be good neighbors and stewards to both the families living around this property as well as the community.

Please support our endeavor by signing this letter of intent to help us help you.

Thank you for your support,

The Officers and Members of

The Millsboro Fire Company

Name SSICO Whit

Address

Plantion Lakes



RE COMPANY, INC.

OF BOY BE Q11 公式014(1-1)在10月外以内区113410 同義行為国際に感じたか。 $(\alpha_1,\ldots,\alpha_n)^{(n)}$

July 14, 2021

Dear Friends and Neighbors,

The Millsboro Fire Company is looking to purchase the property at Millsboro Highway and Lewes Road to utilize it as a substation.

We currently have thirty-two volunteer members living west of US 113.

With the increasing traffic and the rapid growth of our community, The Millsboro Fire Company is trying to look forward and serve our community in the best way possible.

By having a substation on the west side, our response time to the station would be greatly reduced as well as to the safety of our volunteers responding to the station.

We hope to be good neighbors and stewards to both the families living around this property as well as the community.


Please support our endeavor by signing this letter of intent to help us help you.

Thank you for your support,

The Officers and Members of

Name

Address 249107 Magnolia Cinch Millsboro, DE199166 Mantion Lakes



KILLSBORD HIRE COMPANY, INC.

PLO FOR 35 NATESSONO DELAMAZESSO ALESSON ALESSA ALESSON ALESSA ALESSA AZES

July 14, 2021

Dear Friends and Neighbors,

The Millsboro Fire Company is looking to purchase the property at Millsboro Highway and Lewes Road to utilize it as a substation.

We currently have thirty-two volunteer members living west of US 113.

With the increasing traffic and the rapid growth of our community, The Millsboro Fire Company is trying to look forward and serve our community in the best way possible.

By having a substation on the west side, our response time to the station would be greatly reduced as well as to the safety of our volunteers responding to the station.

We hope to be good neighbors and stewards to both the families living around this property as well as the community.

Please support our endeavor by signing this letter of intent to help us help you.


Thank you for your support,

The Officers and Members of

Name

Elizabeth to Christian Johanstn

Address <u>JU998 Brunswich LN</u>, Millsberg, DE Plantation Lakes



MILLSBORD FIRE COMPANY. INC.

DI MAY AL 的复数感觉的 化电路分离 化合应 网络回阿马克德东 에서 전문을 받았다. Plan Marshall Medicin

July 14, 2021

Dear Friends and Neighbors,

The Millsboro Fire Company is looking to purchase the property at Millsboro Highway and Lewes Road to utilize it as a substation.

We currently have thirty-two volunteer members living west of US 113.

With the increasing traffic and the rapid growth of our community, The Millsboro Fire Company is trying to look forward and serve our community in the best way possible.

By having a substation on the west side, our response time to the station would be greatly reduced as well as to the safety of our volunteers responding to the station.

We hope to be good neighbors and stewards to both the families living around this property as well as the community.

Please support our endeavor by signing this letter of intent to help us help you.

Thank you for your support,


The Officers and Members of

The Millsboro Fire Company

Name

John & Michele Brady Address 20619 Woodlake Circle, Millsboro, DE 19966

Plantation LAKES



COMPANY, INC.

> 1207 83 标准: 你们的话?"【承认对APA的所有它的"点 的意志民间相关的 $\left\{ \left[f_{2}^{(n)} \left[f_{2}^{(n)} \right] f_{1}^{(n)} \right] \right\} = \left\{ \left[f_{2}^{(n)} \left[f_{2}^{(n)} \right] f_{2}^{(n)} \right] \right\} = \left\{ \left[f_{2}^{(n)} \left[f_{2}^{(n)} \right] f_{2}^{(n)} \right] \right\} = \left\{ \left[f_{2}^{(n)} \left[f_{2}^{(n)} \right] f_{2}^{(n)} \right] \right\} = \left\{ \left[f_{2}^{(n)} \left[f_{2}^{(n)} \right] f_{2}^{(n)} \right] \right\} = \left\{ \left[f_{2}^{(n)} \left[f_{2}^{(n)} \right] f_{2}^{(n)} \right] \right\} = \left\{ f_{2}^{(n)} \left[f_{2}^{(n)} \left[f_{2}^{(n)} \right] f_{2}^{(n)} \right] \right\} = \left\{ f_{2}^{(n)} \left[f_{2}^{(n)} \left[f_{2}^{(n)} \right] f_{2}^{(n)} \right] \right\} = \left\{ f_{2}^{(n)} \left[f_{2}^{(n)} \left[f_{2}^{(n)} \right] f_{2}^{(n)} \right] \right\} = \left\{ f_{2}^{(n)} \left[f_{2}^{(n)} \left[f_{2}^{(n)} \right] f_{2}^{(n)} \right] \right\} = \left\{ f_{2}^{(n)} \left[f_{2}^{(n)} \left[f_{2}^{(n)} \right] f_{2}^{(n)} \right] \right\} = \left\{ f_{2}^{(n)} \left[f_{2}^{(n)} \left[f_{2}^{(n)} \right] f_{2}^{(n)} \right] \right\} = \left\{ f_{2}^{(n)} \left[f_{2}^{(n)} \left[f_{2}^{(n)} \right] f_{2}^{(n)} \right] \right\} = \left\{ f_{2}^{(n)} \left[f_{2}^{(n)} \left[f_{2}^{(n)} \right] f_{2}^{(n)} \right] \right\} = \left\{ f_{2}^{(n)} \left[f_{2}^{(n)} \left[f_{2}^{(n)} \right] f_{2}^{(n)} \right] \right\} = \left\{ f_{2}^{(n)} \left[f_{2}^{(n)} \left[f_{2}^{(n)} \right] f_{2}^{(n)} \right] \right\} = \left\{ f_{2}^{(n)} \left[f_{2}^{(n)} \left[f_{2}^{(n)} \left[f_{2}^{(n)} \right] f_{2}^{(n)} \right] \right\} = \left\{ f_{2}^{(n)} \left[f_{2}^{(n)}$ $\sum_{i=1}^{n-1} \sum_{j=1}^{n-1} \sum_{i=1}^{n-1} \sum_{j=1}^{n-1} \sum_{i=1}^{n-1} \sum_{j=1}^{n-1} \sum_{i=1}^{n-1} \sum_{j=1}^{n-1} \sum_{j=1}^{n-1} \sum_{i=1}^{n-1} \sum_{j=1}^{n-1} \sum_{j=1}^{n-1}$

July 14, 2021

Dear Friends and Neighbors,

The Millsboro Fire Company is looking to purchase the property at Millsboro Highway and Lewes Road to utilize it as a substation.

We currently have thirty-two volunteer members living west of US 113.

With the increasing traffic and the rapid growth of our community, The Millsboro Fire Company is trying to look forward and serve our community in the best way possible.

By having a substation on the west side, our response time to the station would be greatly reduced as well as to the safety of our volunteers responding to the station.

We hope to be good neighbors and stewards to both the families living around this property as well as the community.

Please support our endeavor by signing this letter of intent to help us help you.

Thank you for your support,

The Officers and Members of

The Millsboro Fire Company

Name

<u>E Vac 15</u> <u>eville</u> Drive Address M. Ilsboro

Alastata LAKES



MILLSHORO FIRE COMPARY, INC.

46 YON ON ANAY MANALAT CHICASTINA ANONE ACCIATA SELECCERNES CONTRACTOR

July 14, 2021

Dear Friends and Neighbors,

The Millsboro Fire Company is looking to purchase the property at Millsboro Highway and Lewes Road to utilize it as a substation.

We currently have thirty-two volunteer members living west of US 113.

With the increasing traffic and the rapid growth of our community, The Millsboro Fire Company is trying to look forward and serve our community in the best way possible.

By having a substation on the west side, our response time to the station would be greatly reduced as well as to the safety of our volunteers responding to the station.

We hope to be good neighbors and stewards to both the families living around this property as well as the community.

Please support our endeavor by signing this letter of intent to help us help you.

Thank you for your support,

The Officers and Members of

The Millsboro Fire Company

Name seph and Joshue Yoseph Address

29545 Revel Road Millsboro, DE 19966



MILLSBORO FIRE COMPARY, INC.

PLO ROY 83 6411 SEORO DELASARE VICIO PLATELAS ERCIPE FREE FERENCE (SEE 9-1-2750)

July 14, 2021

Dear Friends and Neighbors,

The Millsboro Fire Company is looking to purchase the property at Millsboro Highway and Lewes Road to utilize it as a substation.

We currently have thirty-two volunteer members living west of US 113.

With the increasing traffic and the rapid growth of our community, The Millsboro Fire Company is trying to look forward and serve our community in the best way possible.

By having a substation on the west side, our response time to the station would be greatly reduced as well as to the safety of our volunteers responding to the station.

We hope to be good neighbors and stewards to both the families living around this property as well as the community.

Please support our endeavor by signing this letter of intent to help us help you.

Thank you for your support,

The Officers and Members of

Name Address



MILLSBORD FIRE COMPARY, INC.

POTROX 85 ALESSON CREASARE SOLA ELESSON CREASARE ELESSON CROME COMPLETE TRANSIES TRAN TRANSIES TRAN

July 14, 2021

Dear Friends and Neighbors,

The Millsboro Fire Company is looking to purchase the property at Millsboro Highway and Lewes Road to utilize it as a substation.

We currently have thirty-two volunteer members living west of US 113.

With the increasing traffic and the rapid growth of our community, The Millsboro Fire Company is trying to look forward and serve our community in the best way possible.

By having a substation on the west side, our response time to the station would be greatly reduced as well as to the safety of our volunteers responding to the station.

We hope to be good neighbors and stewards to both the families living around this property as well as the community.

Please support our endeavor by signing this letter of intent to help us help you.

Thank you for your support,

The Officers and Members of

Name

Address



MILLSBORO FIRE COMPARY, INC.

PLO BOY 83 MILL RECEVE OELANOPH (1990) PLANE NOVA PLANE NOVA PLANE NOVA

July 14, 2021

Dear Friends and Neighbors,

The Millsboro Fire Company is looking to purchase the property at Millsboro Highway and Lewes Road to utilize it as a substation.

We currently have thirty-two volunteer members living west of US 113.

With the increasing traffic and the rapid growth of our community, The Millsboro Fire Company is trying to look forward and serve our community in the best way possible.

By having a substation on the west side, our response time to the station would be greatly reduced as well as to the safety of our volunteers responding to the station.

We hope to be good neighbors and stewards to both the families living around this property as well as the community.

Please support our endeavor by signing this letter of intent to help us help you.

Thank you for your support,

The Officers and Members of


The Millsboro Fire Company

Name

Helen + Tim lorray

Address

19966 1illsboro,



MILLSBORO FIRE COMPANY, INC.

PAJ BOY BA MALERANDO DELAMARE PONA PLATON DELAMARE PONA PLATON DELAMARE PLATON DELAMARE PALITON DE TAD

July 14, 2021

Dear Friends and Neighbors,

The Millsboro Fire Company is looking to purchase the property at Millsboro Highway and Lewes Road to utilize it as a substation.

We currently have thirty-two volunteer members living west of US 113.

With the increasing traffic and the rapid growth of our community, The Millsboro Fire Company is trying to look forward and serve our community in the best way possible.

By having a substation on the west side, our response time to the station would be greatly reduced as well as to the safety of our volunteers responding to the station.

We hope to be good neighbors and stewards to both the families living around this property as well as the community.


Please support our endeavor by signing this letter of intent to help us help you.

Thank you for your support,

The Officers and Members of

Name HASSler HISA

Address 30615 Conaway Rd Mullsburg, DR



MILLSBORO FIRE COMPANY, INC.

PLO POP 83 MALERANGES DELAMATING STATE PLATER CHORE CASE OF SMALL CASE OF SMALL

July 14, 2021

Dear Friends and Neighbors,

The Millsboro Fire Company is looking to purchase the property at Millsboro Highway and Lewes Road to utilize it as a substation.

We currently have thirty-two volunteer members living west of US 113.

With the increasing traffic and the rapid growth of our community, The Millsboro Fire Company is trying to look forward and serve our community in the best way possible.

By having a substation on the west side, our response time to the station would be greatly reduced as well as to the safety of our volunteers responding to the station.

We hope to be good neighbors and stewards to both the families living around this property as well as the community.


Please support our endeavor by signing this letter of intent to help us help you.

Thank you for your support,

The Officers and Members of

Name

Address Lungwood (AKES 21331 TREVIEW LANE Millsborn, DE 19966



MILLSBORD FINE COMPANY, INC

P. (2018) 属非正式运行的 的复数动动动动动动动 含14年1月1日日3年1 有效,如何 安静性 建筑专行管理 网络正常航空部队

July 14, 2021

Dear Friends and Neighbors,

The Millsboro Fire Company is looking to purchase the property at Millsboro Highway and Lewes Road to utilize it as a substation.

We currently have thirty-two volunteer members living west of US 113.

With the increasing traffic and the rapid growth of our community, The Millsboro Fire Company is trying to look forward and serve our community in the best way possible.

By having a substation on the west side, our response time to the station would be greatly reduced as well as to the safety of our volunteers responding to the station.

We hope to be good neighbors and stewards to both the families living around this property as well as the community.

Please support our endeavor by signing this letter of intent to help us help you.

Thank you for your support,

The Officers and Members of

The Millsboro Fire Company

Name

<u>Kevin B Rim Cacper</u> Address <u>23491 God win School Rol</u> Millsboko De 19966



COMPANY NC.

1207 83 同时,你能够好了。"他们的你说真正了你说道。 户口对 拉林 计磁路标识 aler was black

July 14, 2021

Dear Friends and Neighbors,

The Millsboro Fire Company is looking to purchase the property at Millsboro Highway and Lewes Road to utilize it as a substation.

We currently have thirty-two volunteer members living west of US 113.

With the increasing traffic and the rapid growth of our community, The Millsboro Fire Company is trying to look forward and serve our community in the best way possible.

By having a substation on the west side, our response time to the station would be greatly reduced as well as to the safety of our volunteers responding to the station.

We hope to be good neighbors and stewards to both the families living around this property as well as the community.

Please support our endeavor by signing this letter of intent to help us help you.

Thank you for your support,

The Officers and Members of

The Millsboro Fire Company

Name

herri Snead

Address 23505 Godwin School Rd Millsbord De 19966



MILLSBORG FIRE COMPANY, INC.

P.O. BOX 88 BALLEREOFICE DELAMANES 192066 PLATESE PHONE PATES WIT SSEP Fait (2023-35-54 7589)

July 14, 2021

Dear Friends and Neighbors,

The Millsboro Fire Company is looking to purchase the property at Millsboro Highway and Lewes Road to utilize it as a substation.

We currently have thirty-two volunteer members living west of US 113.

With the increasing traffic and the rapid growth of our community, The Millsboro Fire Company is trying to look forward and serve our community in the best way possible.

By having a substation on the west side, our response time to the station would be greatly reduced as well as to the safety of our volunteers responding to the station.

We hope to be good neighbors and stewards to both the families living around this property as well as the community.

Please support our endeavor by signing this letter of intent to help us help you.

Thank you for your support,

The Officers and Members of

Name

Address

20578 Overman Way Millsbord DE (Plantation Lances)

On Nov 2, 2021, at 4:47 PM, Ronald O'Neal <<u>roneal@verizon.net</u>> wrote:

CAUTION: This email originated from outside of the organization. Do not click links, open attachments, or reply unless you recognize the sender and know the content is safe. Contact the IT Helpdesk if you need assistance.

Good afternoon Holly,

I wanted to make sure someone from the Millsboro Fire Company had reached out to you regarding the Planning & Zoning public hearing scheduled for Thursday, November 4 at 3pm.

The fire company is in the process of purchasing a parcel of property at 30134 Millsboro Hwy in Millsboro, for use as a sub-station. As you know, traffic in and around Millsboro has increased dramatically over the past few years, to the point where it is extremely difficult for our volunteers who reside on the West side of Rt. 113 to respond to the fire house in a timely manner. This situation is increased during the summer months and on weekends, when the traffic is at it's heaviest.

In order to provide the best possible Fire and EMS coverage to the residents of the Town of Millsboro as well as the surrounding community, the Fire Company determined that a sub-station on Rt. 24 on the western side of Rt. 113 would allow our members to respond in both a safe and timely manner. The site we've selected already has a garage located on property and offers an excellent opportunity for our organization to be up and running quickly.

The Fire Company presented it's case before the Delaware State Fire Prevention Commission in July and was given a temporary permit to operate an emergency sub-station at the property mentioned above. We have been working with George Smith and Rachel Bleshman of Sergovic, Carmean, Weidman, McCartney & Owens and also Christin Scott in the County office in order to secure a Conditional Use for the property, and have been placed on the P & Z schedule for this Thursday and 3pm.

I would be more than happy to answer any questions or concerns you may have regarding this issue. I look forward to meeting you on Thursday.

Respectfully, Ron O'Neal President Millsboro Fire Company Email: <u>roneal@verizon.net</u> Cell: (302)249-3972 JAMIE WHITEHOUSE, AICP DIRECTOR OF PLANNING & ZONING (302) 855-7878 T (302) 854-5079 F jamie.whitehouse@sussexcountyde.gov





PLEASE NOTE

This paperless packet is published on the County's website for convenience purposes, and only includes information received up to the close of business on the day before a public hearing. Documents received after this, or documents submitted during the public hearing are not uploaded to the Paperless Packet. The legal record is the paper record maintained in the Offices of the Planning & Zoning Department.



PLANNING & ZONING COMMISSION

ROBERT C. WHEATLEY, CHAIRMAN KIM HOEY STEVENSON, VICE-CHAIRMAN R. KELLER HOPKINS J. BRUCE MEARS HOLLY J. WINGATE





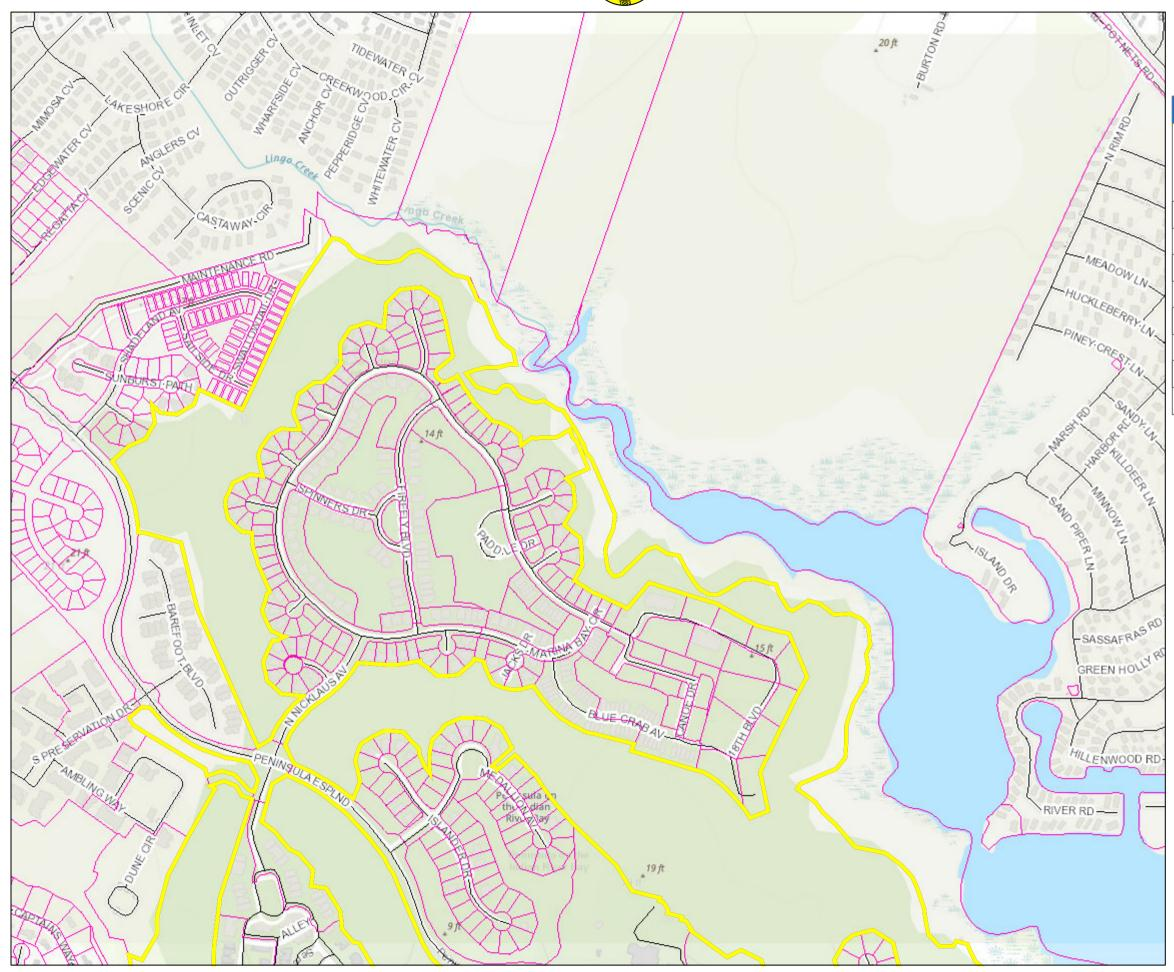
DELAWARE sussexcountyde.gov 302-855-7878 T 302-854-5079 F JAMIE WHITEHOUSE, AICP, MRTPI DIRECTOR OF PLANNING & ZONING

PLANNING AND ZONING AND COUNTY COUNCIL INFORMATION SHEET Planning Commission Public Hearing Date: November 4th, 2021

Application:	CZ 1936 OA-BP Marina Bay-Lakeside, LLC
Applicant:	OA-BP Marina Bay-Lakeside, LLC 20184 Phillips Street Rehoboth Beach, DE 19971
Owner:	OA-BP Marina Bay-Lakeside, LLC 20184 Phillips Street Rehoboth Beach, DE 19971
Site Location:	The property is lying on the south end of Bay Farm Road (S.C.R. 299) and the south side of Trinity Road (S.C.R. 299A).
Current Zoning:	Medium Density Residential - Residential Planned Community (MR-RPC)
Proposed Zoning:	Medium Density Residential – Residential Planned Community (MR-RPC)
Proposed Use:	Increase the number of Single-Family Detached Condominiums permitted under Condition "1" of Ordinance No. 2690 from 388 to 471 (83 units) and decrease the number of Multi-Family Units from 378 to 295 (83 units).
Comprehensive Land Use Plan Reference:	Coastal Area
Councilmanic District:	Mr. Hudson
School District:	Indian River School District
Fire District:	Indian River Fire District
Sewer:	Sussex County Sewer District
Water:	Tidewater Utilities
Site Area:	778.39 +/- acres
Tax Map ID.:	234-30.00-1.00 thru 430.00



Sussex County



PIN:	234-30.00-1.08
Owner Name	OA-BP MARINA BAY- LAKESIDE LLC
Book	4320
Mailing Address	18949 COASTAL HWY
City	REHOBOTH BEACH
State	DE
Description	THE PENINSULA
Description 2	GOLF COURSE
Description 3	PARCELS 1 THRU 6
Land Code	


polygonLayer

Override 1

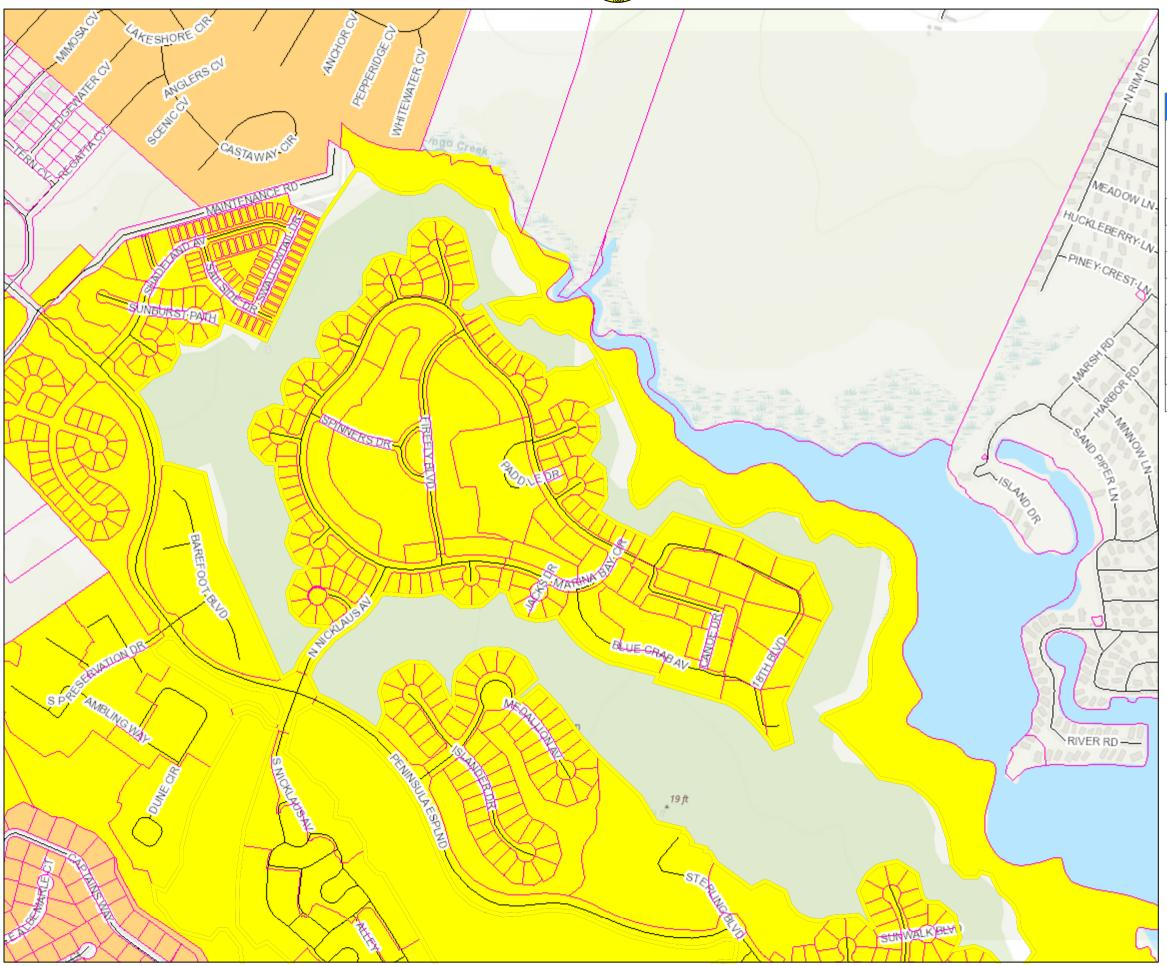
polygonLayer

Override 1

- Tax Parcels
- Streets
- County Boundaries



Sussex County



PIN:	234-30.00-1.08
Owner Name	OA-BP MARINA BAY- LAKESIDE LLC
Book	4320
Mailing Address	18949 COASTAL HWY
City	REHOBOTH BEACH
State	DE
Description	THE PENINSULA
Description 2	GOLF COURSE
Description 3	PARCELS 1 THRU 6
Land Code	

polygonLayer


Override 1

polygonLayer

Override 1

Tax Parcels

- Streets



Sussex County



PIN:	234-30.00-1.08
Owner Name	OA-BP MARINA BAY- LAKESIDE LLC
Book	4320
Mailing Address	18949 COASTAL HWY
City	REHOBOTH BEACH
State	DE
Description	THE PENINSULA
Description 2	GOLF COURSE
Description 3	PARCELS 1 THRU 6
Land Code	


polygonLayer

Override 1

polygonLayer

Override 1

- Tax Parcels
- Streets
- County Boundaries



JAMIE WHITEHOUSE, AICP MRTPI PLANNING & ZONING DIRECTOR (302) 855-7878 T (302) 854-5079 F jamie.whitehouse@sussexcountyde.gov





Memorandum

To: Sussex County Planning Commission Members From: Lauren DeVore, Planner III CC: Vince Robertson, Assistant County Attorney and applicant Date: October 29th, 2021 RE: Staff Analysis for CZ 1936 OA-BP Marina Bay – Lakeside, LLC

This memo is to provide background and analysis for the Planning Commission to consider as a part of application CZ 1936 OA-BP Marina Bay – Lakeside, LLC to be reviewed during the November 4, 2021, Planning Commission Meeting. This analysis should be included in the record of this application and is subject to comments and information that may be presented during the public hearing.

The request is for a Change of Zone for Tax Parcels 234-30.00-1.00 thru 430.00 to allow for a change of zone from a Medium Density Residential, Residential Planned Community (MR-RPC) to a Medium Density Residential, Residential Planned Community (MR-RPC). The parcels are located on the south end of Bay Farm Road (S.C.R. 299) and the south side of Trinity Road (S.C.R. 299A). The parcels to be rezoned contains 778.39 acres +/-.

Specifically, the proposal is to amend Condition #1 of Ordinance No. 2690 by increasing the number of Single-Family Detached Condominiums permitted from 388 to 471 (83 units) and decrease the number of Multi-Family Units from 378 to 295 (83 units).

The 2018 Sussex County Comprehensive Plan Update (Comprehensive Plan) provides a framework of how land is to be developed. As part of the Comprehensive Plan, a Future Land Use Map is included to help determine how land should be zoned to ensure responsible development. The Future Land Use map in the plan indicates that the subject properties have a land use designation of "Coastal Area." The properties to the north, south, east and west also have the land use designation of Coastal Area with four (4) parcels to the west and one parcel to the north having a Future Land Use designation of Commercial Area.

As outlined in the 2018 Sussex County Comprehensive Plan, the Coastal Areas are areas that can accommodate development provided that special environmental concerns are addressed. A range of housing types should be permitted in Coastal Areas, including single-family homes, townhouses, and multi-family units. Retail and office uses are appropriate, but larger shopping centers and office parks should be confined to selected locations with access along arterial roads. Appropriate mixed-use development should all be allowed.

The properties are zoned Medium Density Residential, Residential Planned Community (MR-RPC). The adjacent parcels to the north of the subject properties are zoned General Residential (GR) Zoning District and consist of the Pot Nets Lakeside and Oak Forest Manufactured Home Parks. The properties to the southwest of the subject properties are zoned General Residential (GR) Zoning District and are comprised of the Captain's Way Residential Planned Community



(RPC) and Oak Landing Subdivision. The properties to the northeast, which border the Indian River Bay are zoned Agricultural Residential (AR-1) Zoning District and are included as part of the Pot Nets Bayside and White House Beach Manufactured Home Parks.

The 2018 Sussex County Comprehensive Plan outlines Zoning Districts by their applicability to each Future Land Use category. Under Table 4.5-2 "Zoning Districts Applicable to Future Land Use Categories," the Medium Density Residential Zoning District is listed as an applicable zoning district in the "Coastal Area."

Since 2011, there have been three (3) Change of Zone applications within a 2-mile radius of the application site. The first application is for Change of Zone No. 1801 for a change of zone from an Agricultural Residential (AR-1) Zoning District to a Commercial Residential (CR-1) Zoning District. The application was approved by the Sussex County Council on July 26, 2016 and the change was adopted through Ordinance No. 2459. The second application is for Change of Zone No. 1880 for a change of zone from an Agricultural Residential (AR-1) Zoning District to a Medium Commercial (C-2) Zoning District. The application was approved by the Sussex County Council on July 16, 2019 and adopted through Ordinance No. 2669. The last application is for Change of Zone go Zone from an Agricultural Residential (AR-1) Zoning District to a General Commercial (C-1) Zoning District. The application was approved by the Sussex County Council on April 12, 2016 and adopted through Ordinance No. 2444.

Based on the analysis of the land use, surrounding zoning and uses, a Change of Zone from a Medium Density Residential, Residential Planned Community (MR-RPC) Zoning District to a Medium Density Residential, Residential Planned Community (MR-RPC) for the sole purpose of increasing the number of Single-Family Detached Condominiums permitted under Condition #1 of Ordinance No. 2690 could be considered as being consistent with the land use, area zoning and surrounding uses.

File #: CZ 1936

Planning & Zoning Commission Application

Sussex County, Delaware

Sussex County Planning & Zoning Department 2 The Circle (P.O. Box 417) Georgetown, DE 19947 302-855-7878 ph. 302-854-5079 fax

Type of Application: (please check applicable) Conditional Use ____ Zoning Map Amendment ✓

Site Address of Conditional Use/Zoning Map Amendment

The Peninsula on Indian River Bay

Type of Conditional Use Requested:

Request to amend condition #1 of Ordnance 2690

Freedom and the second s		
Tax Map #: 234-30.00-1.00 thr	1 430.00	Size of Parcel(s): 778.39 Acres
Current Zoning: <u>MR-RPC</u>	Proposed Zoning: <u>MR-RPC</u>	_Size of Building:
Land Use Classification:	dential Subdivision	
Water Provider:	ilities Sewe	r Provider: Sussex County
Applicant Information		
Applicant Name: <u>OA-BP Mari</u> Applicant Address: 20184 PhiI		
oli		ZipCode: <u>19971</u>
Phone #; <u>(302) 227-3573</u>		oacompanies.com
Owner Information		
Owner Name: OA-BP Marina I	Bay-Lakeside, LLC	
Owner Address: 20184 Phillips	Street	
City: Rehoboth Beach	State: DE	Zip Code: 19971
Phone #: (302) 227-3573	E-mail: greg@	loacompanies.com
Agent/Attorney/Engineer In Agent/Attorney/Engineer Na	formation	
Agent/Attorney/Engineer Ad	dress: 1 Park Avenue	
City: Milford	State: DE	Zip Code: 19963

E-mail: wzc@dbfinc.com



Phone #: (302) 424-1441



Check List for Sussex County Planning & Zoning Applications

The following shall be submitted with the application

✓ Completed Application

✓ Provide eight (8) copies of the Site Plan or Survey of the property

- o Survey shall show the location of existing or proposed building(s), building setbacks, parking area, proposed entrance location, etc.
- Provide a PDF of Plans (may be e-mailed to a staff member) 0
- Deed or Legal description

✓ Provide Fee \$500.00

- ✓ Optional Additional information for the Commission/Council to consider (ex. architectural elevations, photos, exhibit books, etc.) If provided submit 8 copies and they shall be submitted a minimum of ten (10) days prior to the Planning Commission meeting.
- ✓. Please be aware that Public Notice will be sent to property owners within 200 feet of the subject site and County staff will come out to the subject site, take photos and place a sign on the site stating the date and time of the Public Hearings for the application.
- **DelDOT Service Level Evaluation Request Response**
- PLUS Response Letter (if required)

The undersigned hereby certifies that the forms, exhibits, and statements contained in any papers or plans submitted as a part of this application are true and correct.

I also certify that I or an agent on by behalf shall attend all public hearing before the Planning and Zoning Commission and the Sussex County Council and any other hearing necessary for this application and that I will answer any questions to the best of my ability to respond to the present and future needs, the health, safety, morals, convenience, order, prosperity, and general welfare of the inhabitants of Sussex County, Delaware.

Signature of Applicant/Agent/Attorney

Signature of Owner

For office use only: Date Submitted: Staff accepting application: Location of property:

Date:

Fee: \$500.00 Check #: Application & Case #:

Date: 8-30-

Subdivision:	
Date of PC Hearing:	Recommendation of PC Commission:
Date of CC Hearing:	Decision of CC:

Sussex County P & Z Commission application Page | 2

last updated 3-17-16

SUSSEX COUNTY ENGINEERING DEPARTMENT UTILITY PLANNING & DESIGN REVIEW DIVISION C/U & C/Z COMMENTS

TO: Jamie Whitehouse **REVIEWER**: Chris Calio DATE: 10/18/2021 APPLICATION: CZ 1936 OA-BP Marina Bay – Lakeside, LLC APPLICANT: OA-BP Marina Bay – Lakeside LLC FILE NO: OM-7.12 TAX MAP & PARCEL(S): 234-30.00-1.00 through 430.00 LOCATION: Lying on the south end of Bay Farm Road (SCR 299) and the south side of Trinity Road (SCR 299A).

NO. OF UNITS: Increase the number of single family units by 83 and decrease the number of Multi-Family Units by 83

GROSS ACREAGE: **788.39**

SYSTEM DESIGN ASSUMPTION, MAXIMUM NO. OF UNITS/ACRE: 4

SEWER:

- (1). Is the project in a County operated and maintained sanitary sewer and/or water district?
 - Yes 🛛

No 🗖

- a. If yes, see question (2).
- b. If no, see question (7).
- (2). Which County Tier Area is project in? Tier 1
- (3). Is wastewater capacity available for the project? **Yes** If not, what capacity is available? **N/A**.
- (4). Is a Construction Agreement required? **Yes** If yes, contact Utility Engineering at (302) 855-7717.
- (5). Are there any System Connection Charge (SCC) credits for the project? No If yes, how many? N/A. Is it likely that additional SCCs will be required? Yes If yes, the current System Connection Charge Rate is Unified \$6,600.00 per EDU. Please contact Choose an item. at 302-855-7719 for additional information on charges.

(6). Is the project capable of being annexed into a Sussex County sanitary sewer district? **N/A**

Attached is a copy of the Policy for Extending District Boundaries in a Sussex County Water and/or Sanitary Sewer District.

- (7). Is project adjacent to the Unified Sewer District? N/A
- (8). Comments: Developer will be required to add/remove sanitary sewer laterals where appropriate to accommodate the changes requested.
- (9). Is a Sewer System Concept Evaluation required? No
- (10). Is a Use of Existing Infrastructure Agreement Required? Yes
- (11). <u>All residential roads must meet or exceed Sussex County minimum design</u> <u>standards.</u>

UTILITY PLANNING & DESIGN REVIEW APPROVAL:

John J. Ashman Sr. Manager of Utility Planning & Design Review

Xc: Hans M. Medlarz, P.E. Lisa Walls Nicole Messeck

ORDINANCE NO. 2690

AN ORDINANCE TO AMEND THE COMPREHENSIVE ZONING MAP OF SUSSEX COUNTY FROM A MR-RPC MEDIUM DENSITY RESIDENTIAL DISTRICT-RESIDENTIAL PLANNED COMMUNITY TO A MR-RPC MEDIUM DENSITY RESIDENTIAL DISTRICT-RESIDENTIAL PLANNED COMMUNITY TO AMEND CONDITIONS OF APPROVAL OF CHANGE OF ZONE NO. 1475 (ORDINANCE NO. 1573) FOR A CERTAIN PARCEL OF LAND LYING AND BEING IN INDIAN RIVER HUNDRED, SUSSEX COUNTY, CONTAINING 787.787 ACRES, MORE OR LESS

WHEREAS, on the 19th day of March 2019, a zoning application, denominated Change of Zone No. 1883, was filed on behalf of OA-BP Marina Bay-Lakeside, LLC; and

WHEREAS, on the 27th day of June 2019, a public hearing was held, after notice, before the Planning and Zoning Commission of Sussex County and on the 18th day of July 2019, said Planning and Zoning Commission recommended that Change of Zone No. 1883 be approved; and

WHEREAS, on the 30th day of July 2019, a public hearing was held, after notice, before the County Council of Sussex County and the County Council of Sussex County has determined, based on the findings of facts, that said change of zone is in accordance with the Comprehensive Development Plan and promotes the health, safety, morals, convenience, order, prosperity and welfare of the present and future inhabitants of Sussex County.

NOW, THEREFORE, THE COUNTY OF SUSSEX HEREBY ORDAINS:

Section 1. That Chapter 115, Article II, Subsection 115-7, Code of Sussex County, be amended by deleting from the Comprehensive Zoning Map of Sussex County the zoning classification of [MR-RPC Medium Density Residential District-Residential Planned Community] and adding in lieu thereof the designation of MR-RPC Medium Density Residential District-Residential Planned Community as it applies to the property hereinafter described.

Section 2. The subject property is described as follows:

ALL that certain tract, piece or parcel of land lying and being situate in Indian River Hundred, Sussex County, Delaware, and lying on the south end of Bay Farm Road and the south side of Trinity Road, and being more particularly described in the attached legal description prepared by McCrone, said parcel containing 787.787 acres, more or less. This Ordinance shall take effect immediately upon its adoption by majority vote of

all members of the County Council of Sussex County, Delaware.

This Ordinance was adopted subject to the following conditions:

Condition No. 1 of Change of Zone No. 1475 and Ordinance No. 1573 is hereby amended as

follows:

"The maximum number of units shall not exceed 1,394 units completed, as follows:

358 Single Family Lots
388 Single Family Detached Condominiums
270 Single Family Attached Town Houses
378 Multi-Family Units"

I DO HEREBY CERTIFY THAT THE FOREGOING IS A TRUE AND CORRECT COPY OF ORDINANCE NO. 2690 ADOPTED BY THE SUSSEX COUNTY COUNCIL ON THE 8TH DAY OF OCTOBER 2019.

ROBIN A. GRIFFITH

CLERK OF THE COUNCIL

The Council found that the Change of Zone was appropriate legislative action based on the following Findings of Fact:

- A. This is the application of OA-BP Marina Bay-Lakeside, LLC to amend the Comprehensive Zoning Map of Sussex County from a MR-RPC Medium Density Residential District - Residential Planned Community to a MR-RPC Medium Density Residential District - Residential Planned Community to amend conditions of approval of Change of Zone No. 1475 (Ordinance No. 1573) for a certain parcel of land lying and being in Indian River Hundred, Sussex County, containing 787.787 acres, more or less (Tax I.D. No. 234-30.00-1.00 through 430.00) (911 Address: None Available).
- В. Based on the record before the Planning and Zoning Commission and the hearing before the Sussex County Council, Council found that Zac Crouch with Davis, Bowen & Friedel, Inc. was present at the Planning and Zoning Commission hearing, and Ring Lardner with Davis Bowen & Friedel, Inc. was present at the Sussex County Council hearing, on behalf of the application; that the application is for an amendment to Condition #1 to Ordinance No. 1573; that the original condition stated that the number of units shall not exceed 1,404 consisting of 323 single-family lots, 378 single-family detached condos, 325 single-family attached townhouses, and 378 multi-family units; that the Applicant wishes to reduce the number of townhouses and increase the number of single-family and single-family detached condos; that the overall number requested shall not exceed 1,394 units comprised of 358 single-family lots, 388 single-family detached condos, 270 single-family attached townhouses, and 370 multi-family units; that this amendment will result in an increase of 35 single-family lots, an increase of 10 single-family detached condominiums, a reduction of 55 single-family attached townhouses, and no change in the number of multi-family units; that there would be a total reduction of 10 units; that the request is due to market and trend changes; and that the market indicates that more single-family units are desired.
- C. Based on the record and recommendation of the Planning and Zoning Commission and the Planning and Zoning Commission's Findings (1 through 6), Council found that:
 - 1. C/Z # 1475, which was identified as Ordinance No. 1573, included a condition identifying the number and types of uses allowed within this MR-RPC as follows:

"The maximum number of units shall not exceed 1,404 units comprised, as follows: 323 Single Family Lots 378 Single Family Detached Condominiums 325 Single Family Attached Town Houses 378 Multi-Family Units"

- 2. This MR-RPC was approved in 2002 and is still being built out today.
- 3. As the master developer of this project, the Applicant has stated that there is no longer as strong demand for townhouse units within this project. Based upon the market, they are seeking to replace certain townhouse units with single-family units and detached condominium units. This will also result in a reduction in the total number of units that will be built in the MR-RPC.
- 4. The Peninsula Owners Association representatives testified during the hearing that they do not object to this request, subject to confirmation of the reduced number of units that will be allowed as a result of this request.
- 5. This request will not adversely affect the overall design of the MR-RPC, or the current and future residents of the development.
- 6. For these reasons, and at the Applicant's request, Condition #1 of C/Z #1475 and Ordinance #1573 is hereby amended to state as follows:

"The maximum number of units shall not exceed 1,394 units comprised, as follows: 358 Single Family Lots 388 Single Family Detached Condominiums 270 Single Family Attached Town Houses 378 Multi-Family Units"

D. Based on the record created before the Planning and Zoning Commission and the Sussex County Council, the Council approved this application with the amended condition set forth herein.

Planning and Zoning Commission Minutes June 27, 2019 P a g e | 7

further consideration. Motion carried 4-0.

C/Z 1883 OA-BP Marina Bay-Lakeside, LLC

An Ordinance to amend the Comprehensive Zoning Map of Sussex County from a MR-RPC Medium Density Residential District - Residential Planned Community to a MR-RPC Medium Density Residential District - Residential Planned Community to amend conditions of approval of Change of Zone no. 1475 (Ordinance no. 1573) for a certain parcel of land lying and being in Indian River Hundred, Sussex County, containing 787.787 acres, more or less. The property is lying on the south end of Bay Farm Rd. and the south side of Trinity Rd. 911 Address: N/A. Tax Parcels: 234-30.00-1.00 through 430.00

Ms. Cornwell advised the Commission that submitted into the record were a Site Plan, a staff analysis, comments from the Sussex County Engineering Department – Utility Planning Division, and comments from the Sussex Conservation District. Ms. Cornwell noted that the request is to amend the condition regarding the number of units and the type of number of units. Originally, the condition was that the number of units shall not exceed 1,404 consisting of 323 single-family lots, 378 single-family detached condos, 325 single-family attached townhouses, and 378 multi-family units. The Applicant is requesting that the overall number not to exceed 1,394 units comprised of 358 single-family lots, 388 single-family detached condos, 270 single-family attached townhouses, and 370 multi-family units. The Applicant wishes to reduce the number of townhouses and increase the number of single-family and single-family detached condos.

The Commission found that Mr. Zac Crouch with Davis, Bowen & Friedel, Inc. was present on behalf of the application; that Mr. Crouch stated Ms. Cornwell summed up the request; this Application was from November 2002; the Applicant requests to decrease the townhouses and increase the single-family lots, the total number of units will decrease from 1,404 to 1,394.

Mr. Robertson outlined the changes in the numbers of each unit type, and explained the overall calculation of the revised unit total.

Ms. Cornwell asked the Applicant to confirm that they wanted to lose 10 lots because if it is decided in the future that additional units are needed, it would require a new application before the Planning and Zoning Commission and County Council. Mr. Wheatley clarified that the request could be to change the number and the mix of the units, but the Applicant could request not to decrease the maximum number. Mr. Crouch stated that the Applicant would prefer to keep to their request for the change in the mix of units and to decrease the total number from 1,404 to 1,394.

Ms. Cornwell asked the Applicant if they have verified with the other engineer/builder within the development whether the proposal would impact upon them. Mr. Jon Horner, attorney for Ocean Atlantic Companies stated that this request will not impact anything that is currently approved in the other sections of the community. Mr. Horner stated that the other sections of the community that are owned by other parties already have their approvals, and that the requested change would not affect the approved numbers of those other sections.

Ms. Jennifer Cinelli-Miller from DelDOT did not wish to comment on the proposal, but understood that the request was to reduce the overall number of units within the RPC. Mr. Crouch pointed out that, as the units were being reduced, the overall impact would be less from a Transportation

Planning and Zoning Commission Minutes June 27, 2019 P a g e | 8

perspective.

Mr. John Gee stated that he is a member of the Peninsula Homeowners Action Committee and has been a resident for fifteen years; that he supports the Application but he would like clarification as to why the request is for 1,394 units but the submitted map lists 1,336 units; and is requesting more clarity and transparency.

Mr. Crouch stated that the number shown on the submitted masterplan is the total number of homes already built in this development throughout all existing phases; that it does not reflect the current Application which seeks to reduce the number of units from 1,404 to 1,394 with a change in the type of units as stated previously. Mr. Crouch pointed out that the submitted masterplan was prepared when the previous 'Sailside' Phase was previously submitted to the Commission.

Mr. Joseph Andrea-Bronski stated that he has been a resident of the Peninsula for twelve years and supports the Application; that the 'Marina Bay' phase was planned for thirteen buildings, but only two have been built; and he would applaud a lower density in the RPC and greater transparency as to the implementation of the various phases, including 'Marina Bay'.

Chairman Wheatley explained that the decision as to whether individual units are built is not a matter before the Commission, and that the matter before the Commission is the requested change in the housing types.

The Commission found that no one spoke in opposition to the application.

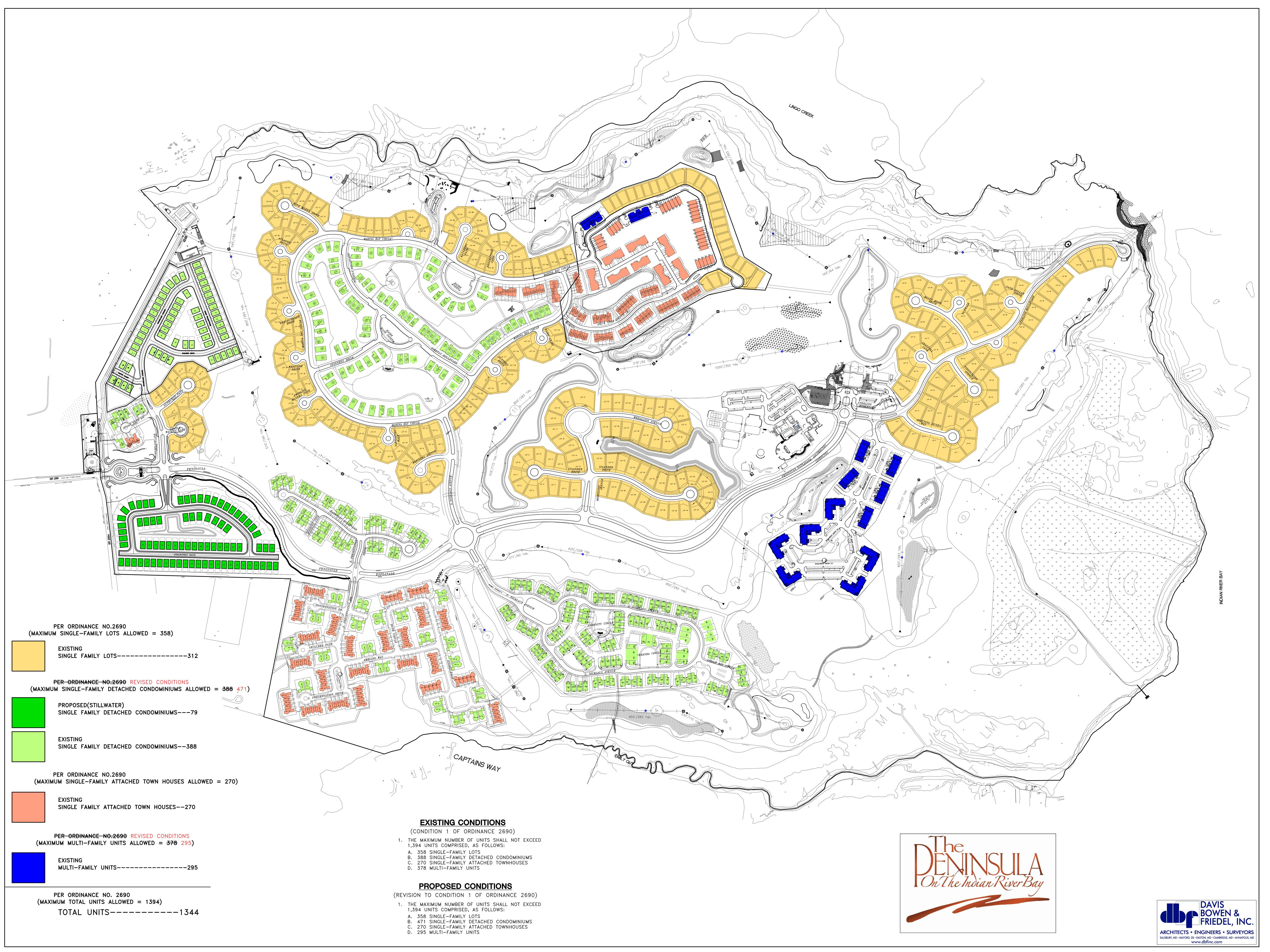
Ms. Suzanne Laws, Sussex County Review Coordinator with DelDOT recommended that the Applicant contact DelDOT regarding the project. Mr. Wheatley stated as the request is for a reduction in units it should reduce the amount of traffic and the Applicant should make the decision if they need to coordinate with DelDOT regarding this Application.

Motion by Mr. Hopkins, seconded by Ms. Wingate and carried unanimously to defer action for further consideration. Motion carried 4-0.

C/Z 1882 Nassau DE Acquisition Co., LLC

An Ordinance to amend the Comprehensive Zoning Map of Sussex County from an AR-1 Agricultural Residential District and C-2 Medium Commercial District to a HR-1 High-Density Residential District – Residential Planned Community for a certain parcel of land lying and being in Lewes and Rehoboth Hundred, Sussex County, containing 15.2 acres, more or less. The property is lying on the east side of Coastal Hwy. (Rt. 1), approximately 150 ft. north of Old Mill Rd, and on the north side of Old Mill Rd., approximately 708 ft. east of Coastal Hwy. (Rt. 1). 911 Address: N/A. Tax Parcels: 334-1.00-15.00 and 334-1.00-15.03.

Ms. Cornwell advised the Commission that submitted into the record were a Site Plan, an exhibit booklet, a staff analysis, comments from the Sussex County Engineering Department – Utility Planning Division, comments from the Sussex Conservation District, comments from the DelDOT Service Level Evaluation Request, PLUS comments and the response to PLUS comments, and several letters in opposition.



Jamie Whitehouse

From:	Judith Siegel <siegeljp@hotmail.com></siegeljp@hotmail.com>
Sent:	Saturday, October 23, 2021 11:34 AM
То:	Planning and Zoning
Subject:	Letter to zoning commissioners ahead of public hearing Nov 4 re zone change by
	Ocean Atlantic
Attachments:	Sussex Zoning appeal.docx; OceanAtlanticLennar1.jpg; OceanAtlanticzone2.jpg;
	OceanAtlantic3.jpg

Opposition

CAUTION: This email originated from outside of the organization. Do not click links, open attachments, or reply unless you recognize the sender and know the content is safe. Contact the IT Helpdesk if you need assistance.

Dear members of the commission, I have attached this letter and referenced photos for your review.

I am a resident of The Penninsula development at 26937 Bay Farm Road in Millsboro and am writing to request that you deny Ocean Atlantic/Lennar Builder's request to change the zoning (I believe it is case # CZ1936.)

Like the other 12 existing townhome owners whose backyards are adjacent to the field in question, I was blindsided by the sudden announcement of 8 new townhomes for sale in a field that was never intended or approved for housing construction. In 2020 the Lennar sales representatives assured me and the other home buyers that the field behind our townhomes was "not suitable or zoned for building." You can see on the map of existing and planned building that this field was never intended for new housing. Yet, Lennar/Ocean Atlantic is so sure of your approval that they have already leveled and elevated the proposed sites and are advertising new townhomes for purchase (see attached photos).

The field provides a badly needed green space in an area that is already over-crowded by townhouses and condominiums. The proposed townhomes will compromise privacy and reduce the value of our homes. Many of us chose our homes in 2020/21 because of the small field that provided green space and privacy.

Furthermore, the sites under development have been raised 3-4 feet above what is left of the field. Rain will runoff and swamp that area and the backyards of the existing townhomes (see photos). In the interest of the wellbeing of Sussex County residents and the integrity of the builders in our area, the request to allow new construction and rezone should be denied. Should Ocean Atlantic/Lennar's request to rezone be approved they should, at minimum, be required to build a barrier to prevent the remaining field and existing back yards from flooding, and plant trees between the existing and new townhomes to help maintain privacy.

1

Dear members of the Zoning Commission,

I am a resident of The Penninsula development at 26937 Bay Farm Road in Millsboro and am writing to request that you deny Ocean Atlantic/Lennar Builder's request to change the zoning (I believe it is case # CZ1936.)

Like the other 12 existing townhome owners, whose backyards are adjacent to the field in question, I was blindsided by the sudden announcement of 8 new townhomes for sale in a field that was never intended or approved for housing construction. In 2020 the Lennar sales representatives assured me and the other home buyers that the field behind our townhomes was "not suitable or zoned for building." You can see on the map of existing and planned building that this field was never intended for new housing. Yet, Lennar/Ocean Atlantic is so sure of your approval that they have already leveled and elevated the proposed sites and are advertising new townhomes for purchase (see attached photos).

The field provides a badly needed green space in an area that is already over-crowded by townhouses and condominiums. The proposed townhomes will compromise privacy and reduce the value of our homes. Many of us chose our homes in 2020/21 because of the small field that provided green space and privacy.

Furthermore, the sites under development have been raised 3-4 feet above what is left of the field. Rain will runoff and swamp that area and the backyards of the existing townhomes (see photos).

In the interest of the wellbeing of Sussex County residents and the integrity of the builders in our area, the request to allow new construction and rezone should be denied. Should Ocean Atlantic/Lennar's request to rezone be approved they should, at minimum, be required to build a barrier to prevent the remaining field and existing back yards from flooding, and plant trees between the existing and new townhomes to help maintain privacy.

Thank you for your time and consideration,

Judy Siegel, 24231 Canoe Drive, Millsboro DE 19966.







Opposition Exhibit

Dear members of the Zoning Commission,

I am a resident of The Peninsula development at 26937 Bay Farm Road in Millsboro and am writing to request that you deny Ocean Atlantic/Lennar Builder's request to change the zoning (case # CZ1936, OA BP Marina Bay)

Like the other 12 existing townhome owners, whose backyards are adjacent to the field in question, I was blindsided by the sudden announcement of 8 new townhomes for sale in a field that was never intended or approved for housing construction. In 2020 the Lennar sales representatives assured the home buyers that the field behind our townhomes was "not suitable or zoned for building." You can see on the map of existing and planned building that this field was never intended for new housing. Yet, Lennar/Ocean Atlantic is so sure of your approval that they have already leveled and elevated the proposed sites and are advertising new townhomes for purchase (see attached photos).

One major concern is that the sites under development have been raised 3-4 feet above what is left of the field. Rain will runoff and swamp that area and the backyards of the existing townhomes (see photos). This area has no drainage and there are no plans to protect the backyards of the existing townhomes. This will become especially problematic once the square footage with houses will no longer absorb rain.

The field provides a badly needed green space in an area that is already over-crowded by townhouses and condominiums. The proposed townhomes will compromise privacy and reduce the value of our homes.

In the interest of the wellbeing of Sussex County residents and the integrity of the builders in our area, the request to allow new construction and rezone should be denied. Should Ocean Atlantic/Lennar's request to rezone be approved they should, at minimum, be required to build a barrier or proper drainage to prevent the remaining field and existing back yards from flooding, and landscape the project in a way that helps maintain privacy.

Thank you for your time and consideration,

Judy Siegel, 24231 Canoe Drive, Millsboro DE 19966.

RECEIVED

NOV 0 3 2021 SUSSEX COUNTY PLANNING & ZONING

TO: Sussex County Council November 19, 2021

FROM: Stephen Dulin, 33579 Windswept Dr., # 8404, Millsboro, DE.

SUBJECT: Chronology of The Peninsula's Multifamily Condo Buildings

In January, 2009 I became a citizen of Sussex County, DE and closed on newly constructed 3 bed-room condo in the Windswept community of The Peninsula, Millsboro, DE. I put down approximately \$250k in cash against a closing price of \$603K; a mandatory 10% down went the builder, Ocean Atlantic (OA), the remainder going to my mortgage lender. Most of my life savings went toward this down payment. I did this in order to lower my mortgage rate. I used my IRA funds knowing I could borrow from the equity in my new home when the time came to settle IRA tax obligations. I was pleased to have bought a home in TP and was comfortable knowing that with all the guaranteed first class amenities and inducements to buy I could always sell without fear of losing my money should I have to re-locate due to health or other unforeseen reasons.

(2)

PROMISES MADE - Not long after moving into my new home I became aware that things were not going as promised. (1) The "Club's" clubhouse, a keystone of the community, had a promised construction start date no later than when TP had 350 members. TP had over 400 members in January of 2009 but there was no clubhouse being constructed (2.) The fully completed educational, retail and recreational Nature Center was not being built nor was it going to be built as promised. (3) Membership Escrow Agreement – Peninsula home buyers were required to pay .005% of their homes purchase price that was to be held in escrow at a local financial institution guaranteeing completion of Club Facilities. In my case I paid approximately \$3,000. In 2009 there was approximately \$1.5 million paid into that homeowners escrow account and Club facilities were being not built out as promised. The escrow funds went missing and homeowners were never returned their escrow deposits. I sometime later made a written request to see a copy of Members Escrow Agreement contract which was to be made available to all members in the Clubs Memberships office. I was denied access to view the Members Escrow Agreement by the Clubs manager.

PRESTON SCHELL-OA – was the contractor/owner and agreed to build out the Windswept and 18th on the Bay MF building communities. By January of 2009 OA had built out 13 of the promised 25 MF buildings leaving 12 yet to be built. The 13 completed buildings housed a total of 207 individual family units. OA had sold 147 of those 207 units as of January, 2009. The real estate market had dried up and OA stopped construction on the remaining 12 MF buildings it had promised to build out in 18th on the Bay. This left OA and owning 60 units in Windswept and 18th on the Bay in January of 2009; or for that matter Wilmington Trust since Preston Schell/OA could not meet loan obligations tied to those unsold properties.

"WILMINGTON TRUST Merger tied to Sussex loans" (Cape Gazette) – Preston Schell-OA was having financial problems with lenders and could not meet its residential development loan obligations at Willington Trust. Preston Schell-OA was named in the Wilmington Trust Bank fraud case against. "Wilmington Trust offered loans valued at \$130.6 million in two pools. One pool had an outstanding balance of \$76.3 m the other consists of \$54.3 m in loans in varying degrees of distress. The bulk of the collateral is in raw land and residential developments in Delaware. The loans were made to two developers hit hard by the economic downturn: Preston Schell and Michael Zimmerman." – Commercial Mortgage Alert

Preston Schell-OA did not have the stated resources for meeting loan obligations with WT. WT either accepted, approved of or wrote false loans application from/for Preston Schell-OA; WT was approving false loan applications that were tied to two Sussex County developers, Preston Schell/OA and Michael Zimmerman. WT was convicted of bank fraud for accepting or making false loan applications.

AGREEMENT - With the merger of WT&MT Preston Schell-OA worked out an agreement to have OA's loans written down. WT and or MT wrote down OA's loan balances with the stipulation that OA rid itself of all non performing assets, i.e. reduce liabilities.

THE ABSOLUTE AUCTION – Preston Schell-OA still owned 60 condos that it had not been able to sell in Windswept and 18th on the Bay. OA also had an obligation to build out the remaining 12 MF buildings in 18th on the Bay as promised. On May 20th 2009, 100 days after I put down over quarter of a million dollars when closing on my condo, Preston Schell-OA announced; "Because of slow sales Ocean Atlantic would be holding an Absolute Auction for selling a few condos, just to test the market. Homeowners need not be concerned because our financial situation is good. This is not a fire-sale." FIRE SALE – Preston Schell-OA's Absolute Auction did not sell "just a few units," it sold all the remaining 60 condo units it owned in Windswept and 18th on the Bay at .30 to .40 cents on the dollar, i.e. my 3-bedroom "Marco" # 8404 in building 8 closed at \$603k and the Absolute Auction price for the identical Marco unit in the adjacent building 7 (#7404) sold for \$227k (63% less than what I had just paid for my unit. A 4 bedroom Clearwater at #8403 sold pre-auction for \$904k while the identical unit one door away at #8405 sold at auction \$291k (68% less). All the Absolute Auction reduce prices are to be found in the County records. How could there be any other interpretation than the banks and Preston Schell colluded to dump non-performing assets in order to write-down his residential development loans. Preston Schell-OA was forgiven debt at the expense of the homeowners whom had been deceived.

TRAPPED – Once those 60 condo units closed lenders immediately wrote down the values of every condo equal to the AbsoluteAuction sale prices. Windswept and 18th on the Bay homeowners were now trapped with no way out short of foreclosures, sheriff sales or short sales. Every pre-auction homeowners likely put at least 20% down on their condos (mandatory 10% to builder OA plus 10% to mortgage lender). These homeowners were now backed into a corner with no way out while having to pay high monthly club and community fees. To exacerbate the situation no one was interested in buying in TP due to the lack of promised facilities i.e., the grand clubhouse and full service Nature Center, etc. People ended up losing their life savings due to the actions of Preston Schell-OA and Wilmington Trust and or M&T.

GOING BROKE – Windswept and 18th on the Bay condo owners were going broke trying to stay above water while having to pay high HOA,

Condo and Club fees (without a Club House). One couldn't sell their condo because they were 60% under water in value due to WT/MT, OA's Absolute Auction. The only way to not have to pay Club dues and fees was to sell your house and for the new owner to assume the membership. Perspective buyers were not interested in buying without into TP without completed amenities. One could not resign and stop the monthly club bills as members homes were tied to the membership agreement and any delinquencies in club fees would result in the Club placing a lien against one's property.

FORCLOSURE – The peninsula went into receivership followed by Wells Fargo's foreclosing on the development. Preston Schell-OA reached an agreement with Wells Fargo to purchase TP project and confirmed the sale in August 2014. Wells Fargo continued to hold the deed on properties that weren't sold.

CONCLUSION – homeowners in the MF condominium developments of TP have made many written requests dating back years to Ocean Atlantic's COO, Tom Tipton, for a meeting Preston Schell-OA. The purpose of these requests were to see if OA would work with homeowners whom had suffered financially as a result OA's Absolute Auction and satisfying their assist homeowners in some way in order to restore value to their properties. Preston Schell ignored those requests and has never met or addressed home owner's grievances.

CHANGE IN ORDINANCE 1883 - The declarant came before Sussex County in July of 2019 and requested to simply "tweak" by reducing the number of homes by 10 units while keeping the Multifamily condo units at 378. Now in the fall of 2021 the declarant wants to eliminate the remaining 12 MF condo units (180 families). This would not only reduce the number of promised units for supporting the development from the originally promised 1404 to approximately 1344 the community's upkeep.

SELLING PROPERTY - I put my \$603k condo, totally furnished, on the market from March 2014 thru March 2015 with an asking price of \$399, with no offers. After one year Jeffrey Fowler (realtor) recommended I lower the starting asking price to \$299 if I hope to sell. My identical style Marco unit in building 6 just sold (totally furnished) in August, 2021 for \$359k making its value approximately 60% of original my 2009 purchase price. All of these factors had a hand in devaluating my property value.

*The Club's membership agreement and its up-capped obligatory fees, dues, and minimums were tied to a member's deeded property, i.e., if one's Club membership was delinquent the Club would place a lien on a member's property. I wrote a letter to the Club's current ownership, asking it to provide me with a new membership agreement, since The Club had broken its promise in my contract by not building the clubhouse as promised.



October 25, 2021

Dear Members of the Sussex County Zoning Commission,



As homeowners in The Peninsula community, my husband and I are writing to share our concerns regarding impending new development by Lennar Builders, Case # CZ1936. Having purchased a Lennar townhome in July 2020, we were verbally assured that the common property behind our home would be kept as a natural area with a plan of adding a walking path at some point. Imagine our dismay when heavy machinery appeared on the common ground a few weeks ago moving ground, while large loads of dirt were brought in to prepare for what appears to be the construction of eight new Lennar townhomes.

In the fifteen months of living here, we have experienced the change of seasons. During times of heavy rain, the area in question holds water to the point where, last spring, the mallard ducks and flocks of geese found a new home for weeks on end. All of the land directly behind the townhomes on the north side of Canoe Drive does not drain well; standing water can remain for months. Our property has lost shrubbery due to the extremely damp conditions. You may wonder how this applies to our concern regarding the construction of housing on this property. The prepared land that will hold future housing has already been built up by a couple of feet of dirt. When these building sites are completed, that square footage will no longer absorb water and stress the remaining property to do so. The property behind our home is already soggy long after a rain because the water does not all flow to the nearby pond. Any future rainwater drainage will naturally flow into the back yards of the Canoe Drive residents, creating an even greater water retention problem than already exists.

It has been brought to our attention that the pre-construction preparation of adding fill dirt may have begun without the zoning approval of the Sussex County Zoning Commission. No evidence of proper drainage or consideration for how additional construction will affect the Canoe Drive townhomes has been produced. The addition of eight new homes, we fear, will only negatively impact the standing water situation and lack of proper drainage in the common area. In addition, the property in question is the only property in our subdivision of The Peninsula, Marina Bay, that did not already have water and sewer installed. This leads us to believe that it was never planned to be built upon.

We are requesting that the Zoning Commission deny Ocean Atlantic/Lennar's request for new construction.

Should you decide in their favor, we would ask that there be strict requirements for insuring the addition of proper drainage of the land, as well as addition of landscaping which aids in prevention of land erosion and offers privacy to existing homeowners. This past week, our area experienced a nor'easter with significant rain. Attached, you will see evidence of how the area in question has poor drainage. The pictures show the pooling of water on days one and two after the storm. The Peninsula is the Forever Home for most residents. We ask for fair and balanced consideration of our request. Thank you for your time.

Sincerely

Mike and Patti Edison 24241 Canoe Drive Millsboro, DE 19966

edisonj@fortrex.com 240-994 6790

, 101 h M M T


a set of the set of


FILE COPY


where the set of the s

ا با با با با با با الم معالم المستقل الم المعالم المستقل الم المعالم المعالي المحمد المعالم المعالم المعالم ا المحمد المحم

The selection of the selection







Jamie Whitehouse

From:	Patti Edison <serenitynow80@hotmail.com></serenitynow80@hotmail.com>
Sent:	Sunday, October 31, 2021 8:27 PM
To:	Planning and Zoning; honey edison
Subject:	Information regarding case CZ1936 OA-BP Marina Bay-Lakeside, LLC
Attachments:	Case CZ1936.pdf; Water Retention Picture Day 1.jpg; Water Retention Picture Day 2.jpg
Follow Up Flag:	Follow up
Flag Status:	Flagged

CAUTION: This email originated from outside of the organization. Do not click links, open attachments, or reply unless you recognize the sender and know the content is safe. Contact the IT Helpdesk if you need assistance.

To whom it may concern,


Please see the attached letter and pictures relating to case CZ1936.


Best Regards,


Patti & Mike Edison


Sent from Mail for Windows













DELAWARE'S FIRST PRIVATE JACK NICKLAUS SIGNATURE COURSE



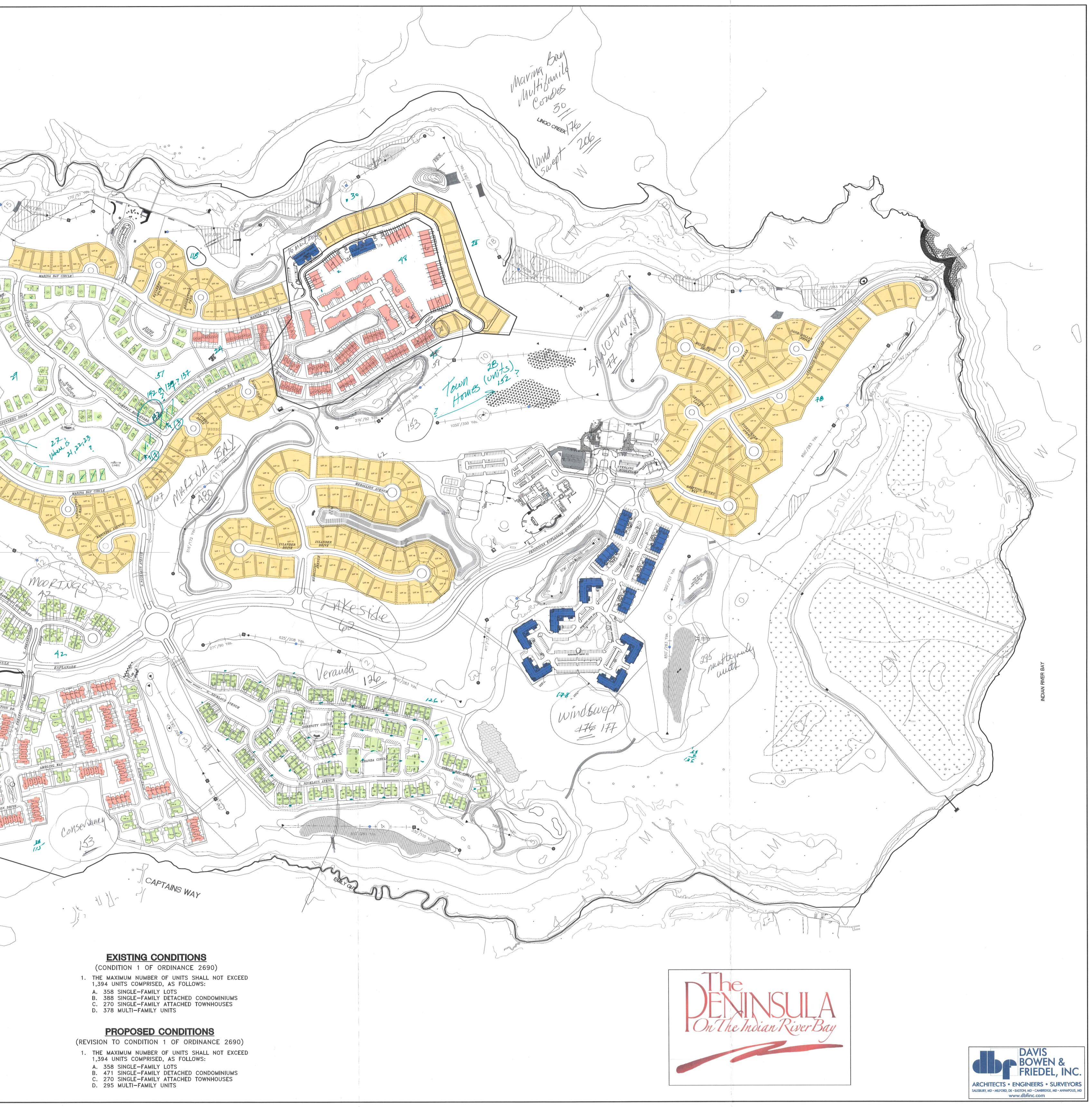




THE DISCOVERY CENTER 26937 BAY FARM ROAD, MILLSBORO, DE 19966 302-947-4717 • TOLL FREE: 866-PEN-DELA WWW.PENINSULADELAWARE.COM



SR 299 (AKA BAY FARM ROAD PER ORDINANCE NO.2690 (MAXIMUM SINGLE-FAMILY LOTS ALLOWED = 358) EXISTING SINGLE FAMILY LOTS-----312 PER ORDINANCE NO.2690 REVISED CONDITIONS (MAXIMUM SINGLE-FAMILY DETACHED CONDOMINIUMS ALLOWED = 388 471) PROPOSED(STILLWATER) SINGLE FAMILY DETACHED CONDOMINIUMS---79 EXISTING SINGLE FAMILY DETACHED CONDOMINIUMS--388 PER ORDINANCE NO.2690 (MAXIMUM SINGLE-FAMILY ATTACHED TOWN HOUSES ALLOWED = 270) EXISTING SINGLE FAMILY ATTACHED TOWN HOUSES--270 24 × 16-657 = PER ORDINANCE NO.2690 REVISED CONDITIONS (MAXIMUM MULTI-FAMILY UNITS ALLOWED = (378) 295) EXISTING MULTI-FAMILY UNITS-----295 [undgwept 176 + Maring Bay 30 = 206 = -89 PER ORDINANCE NO. 2690 (MAXIMUM TOTAL UNITS ALLOWED = 1394) TOTAL UNITS-----1344



October 18, 2021

You may have noticed the public hearing advertisement that was displayed this past weekend at Peninsula. The public hearing is for a condition change to the ordinance that created the Peninsula Master Plan approval. The ordinance conditions are particular about the number of each home type we can build at Peninsula.

With the current home type counts and changes, specifically 18th on the Bay, we are removing multi-family homes and converting them into single-family detached homes. I have attached the request for the public hearing to this email.

Click HERE for the requist for a public hearing

The total number of potential homes at Peninsula is not changing. We are dedensitying by removing some of the multi-family or condo home products and converting them into single-family detached homes. The change removes 93 multifamily homes (Windswept/18th on the Bay type units) and adds 93 single-family detached homes. These are the type of single-family homes found in Moorings/MBTH association/Veranda/Sailside Villa. Stillwater will most closely resemble Sailside Villa going forward.

Please reply to this email with your questions, which will be forwarded to me for review and a follow up response, if necessary.

Regards, Tom Tipton PCA Board President

To all,

Clubhouse drama rolls on

The seventh hole is seen at the Peninsula Golf and Country Club on the Indian River Bay. The community is still awaiting a clubhouse.

\$00-675-0123 THE NEWS JOURNAL

A marketing

Bank asks for another extension to add amenity to community

By James Fisher The News Journal

The Peninsula on the Indian River Bay, a Millsboroarea gated community not quite halfway filled to its 1,400-home capacity, has numerous luxury amenities: indoor and outdoor pools; a Jack Nicklaus-branded golf course; a staffed spa; a nature center with boardwalks over marshland; a restaurant; tennis and basketball courts.

Still not impressed? Try the wave pool.

What it's supposed to have, but doesn't yet, is a golf clubhouse. And its residents' alternating efforts to delay, and then speed up, the clubhouse's construction has tangled the development in years of litigation and government oversight. Beginning in 2002, the Sussex County Council set several deadlines for the clubhouse to be built. All of them were missed, including the most recent requirement that construction commence by this past March.

Now, a bank that owns The Peninsula's more than 700 unsold lots is asking County Council for one more delay that would let it start construction by October 2015, finishing the job within a year.

The County Council is considering adding drastic penalties to the sought-after extension if the deadline is missed again, including a ban on any building permits for new homes there until the clubhouse is finally done.

"From my perspective, I've had about enough of The Peninsula," councilmember Vance Phillips said Tuesday when the bank, Wells Fargo, appeared to ask for extra time.

The Peninsula was an ambitious boom-era housing development. It is the brainchild of a Washington, D.C.area developer, Larry Goldstein, who bought its undeveloped land in 2002 for \$34 million. He got permission to build as he liked through a conditional use granted by the county, which called for a clubhouse and other amenities to be built.

When homes went on sale the following year, demand was high, and so were prices. Many homes went for north of \$1 million. Nicklaus himself showed up to open the links.

But the swoon in housing prices starting around 2006 and the economic recession stunted sales at the Peninsula. By 2009, Wells Fargo – which had bought the original lender, Wachovia – foreclosed on the development company, saying it owed the bank \$72 million.

The original clubhouse mandate has been revised several times by County Council at the request of the various developers who tried to make a go of selling lots at The Peninsula. But each time, the new deadline passed without dirt moving an inch. "Our property values have suffered," said John Gee,



a Peninsula resident who's led a group of his neighbors in talks with Wells Fargo and the county. "There is that cloud over us."

After a drawn-out foreclosure process, more than 700 unsold lots went up for grabs at a sheriff's sale last year. Wells Fargo, the lender, now owns them through a subsidiary company. Dan Bartok, a Wells Fargo executive, told the County Council the bank expects to sell the lots to a new developer by the end of the year.

Wells Fargo is asking for a basic extension, but the county's Planning & Zoning Commission recommended strings attached: A requirement that Wells Fargo or the developer draw up blueprints and a cost estimate for the clubhouse, and produce a letter of credit covering 125 percent of its expected cost. If that's not done, the commission advised, Sussex County shouldn't allow the construction of any more homes in The Peninsula.

Recent estimates by a consultant of the clubhouse's cost call for a \$19 million building or a smaller \$11 million one.

said, homeowners agreed with construction delays because they didn't want the clubhouse built cheaply because of lack of funds.

An attorney for Wells Fargo, James Fuqua, asked County Council to extend the deadline without adding the P&Z conditions. But Gee told the Council his group of 400 property owners wants penalties imposed for missing the new deadline. Councilmembers said they'd consider the penalties, but put off a final vote until Aug. 19.

Rich Abbott, an attorney who represented property owner Dennis Silicato in legal tussles over the foreclosure process, said Peninsula property owners deserve to get the clubhouse they've been promised since 2002.

"Residents of the community who bought in would like to get an amenity that they paid a premium for," Abbott said. "It doesn't really have any difference from a municipal golf course, because it doesn't have a clubhouse. It's a promise made years ago that has not been kept."

An earlier construction bond required by the county was for far less: \$1.4 million, or what some of the development's single-family homes cost. In the past, Gee

Contact James Fisher at (302) 983-6772, on Twitter @JamesFisherTNJ or jfisher@delawareonline.com.

Wilmington Trust merger tied to Sussex loans

Henry J. Evans Jr. December 7, 2010

One of Delaware's oldest and once-presumed financially solid banks was forced into a merger with another bank, and a local legislator wants to know the reasons why.

"It just seems like someone wasn't watching what was going on. A lot of loans were put out to different LLCs [limited liability corporations], and a bank with such a large financial portfolio was sinking so much into commercial real estate loans, much of which was in Sussex County," said Sen. George Bunting, D-Bethany Beach.

He said Wilmington Trust's employees, who had invested in the bank for years, would be most hurt financially. Bunting said he does not hold stock in the bank.

On Nov. 1, Wilmington Trust Corp. and M&T Bank Corp. announced an agreement to merge, ending the existence of Wilmington Trust. Under the terms of the agreement, Wilmington Trust common stock shareholders will receive shares of M&T common stock in exchange for shares of Wilmington Trust common stock they own in a stock-for-stock transaction valued at \$351 million. M &T will also assume \$330 million in Troubled Asset Relief Program preferred stock.

Bunting said as a result of the merger, Wilmington Trust stockholders are taking a financial beating.

According to Commercial Mortgage Alert, Wilmington Trust offered loans valued \$130.6 million of loans in two pools. One pool has an outstanding balance of \$76.3 million, about half of which is distressed. The other pool consists of \$54.3 million in loans in varying stages of distress.

"The bulk of the collateral is raw land and residential developments in Delaware. The loans were made to two Delaware developers hit hard by the economic downturn: Preston Schell and Michael Zimmerman. The portfolio's average loan balance is \$1.6 million," a Commercial Mortgage Alert document stated.

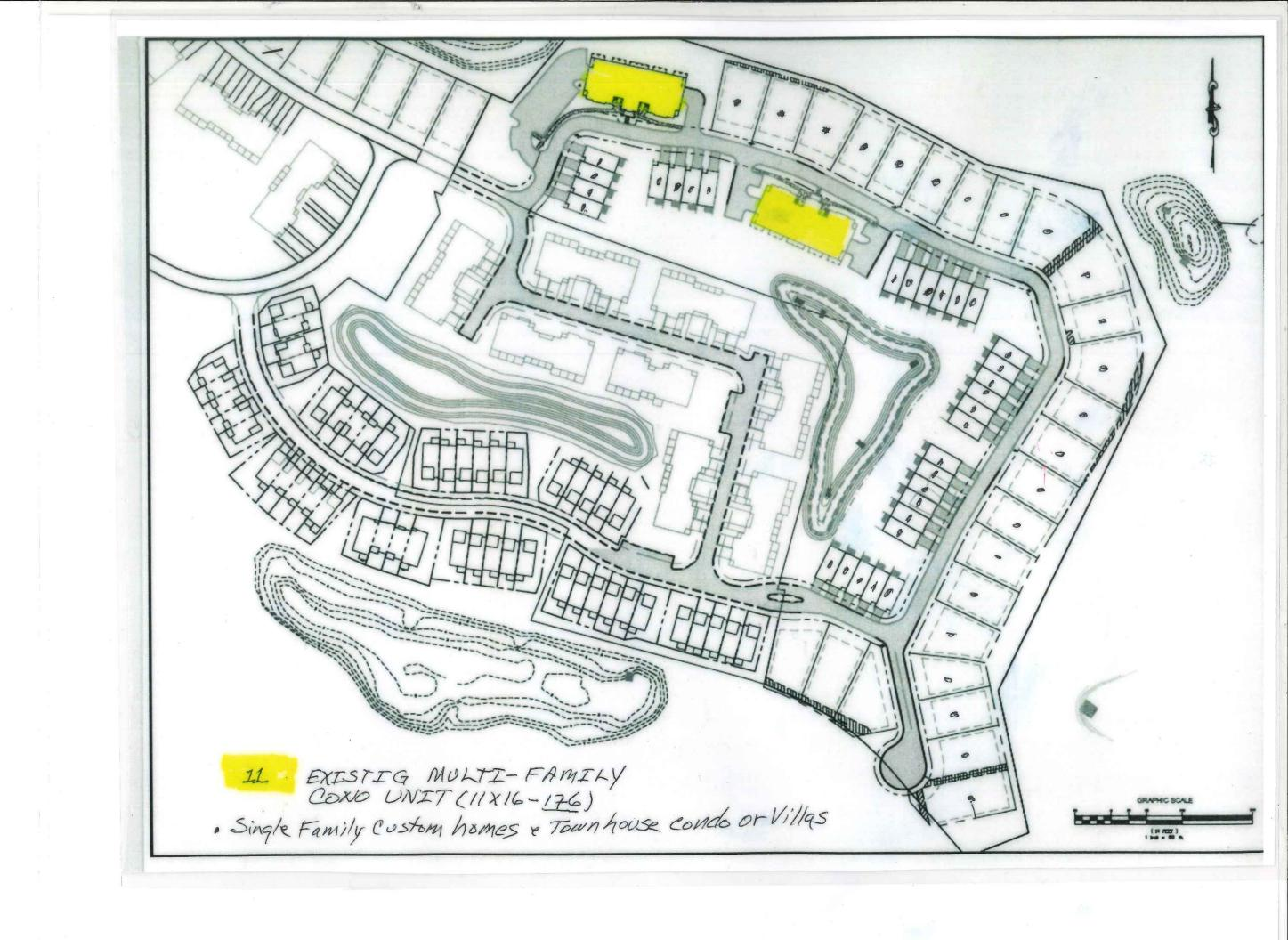
In an interview, Preston Schell said Wilmington Trust asked him if would allow the bank to seek a buyer of his loan. Last month he told the Cape Gazette he had approved the bank's plan.

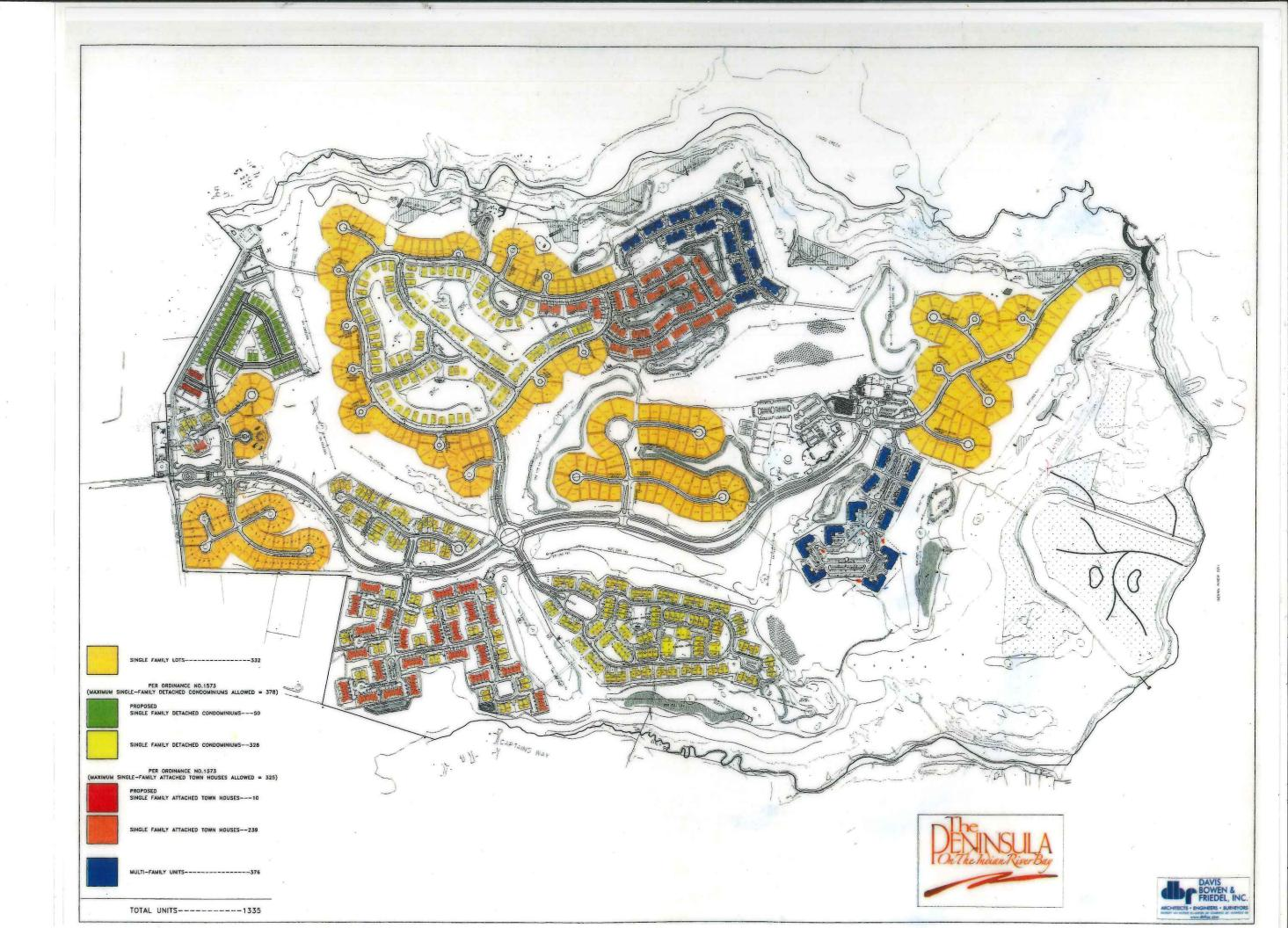
Schell on Monday, Dec. 6, declined to comment on the status of the loan sale because of an agreement with Wilmington Trust and his desire to keep personal financial matters between himself and the bank. Wilmington Trust spokesman Bill Benintende said Dec. 6, the bank merger is still pending and he would not comment on sale of loan portfolios.

Zimmerman did not return phone calls. A commercial mortgage loan is similar to a residential mortgage except the collateral is a commercial building or other business real estate.

In addition, commercial mortgages are typically taken on by businesses instead of individual borrowers. The borrower may be a partnership, incorporated business or limited company, so assessment of the creditworthiness of the business can be more complicated. Some commercial mortgages, in the event of default in repayment, the creditor can seize only the collateral and has no further claim against the borrower for any remaining deficiency.

Bunting said he received information in mid-October that the federal government had been considering closing Wilmington Trust. On Oct. 14, Bunting sent a letter to the Federal Reserve Board asking it to look into the bank's actions and also asking the board to have the FBI investigate for any criminal wrongdoing. He said it appears there was "a lot of bad mismanagement."







DELAWARE'S FIRST PRIVATE JACK NICKLAUS SIGNATURE COURSE







TOWNHOMES

THE DISCOVERY CENTER 26937 BAY FARM ROAD, MILLSBORO, DE 19966 302-947-4717 • TOLL FREE: 866-PEN-DELA WWW.PENINSULADELAWARE.COM

