JAMIE WHITEHOUSE, AICP DIRECTOR OF PLANNING & ZONING (302) 855-7878 T (302) 854-5079 F jamie.whitehouse@sussexcountyde.gov





### PLEASE NOTE

This paperless packet is published on the County's website for convenience purposes, and only includes information received up to the close of business on the day before a public hearing. Documents received after this, or documents submitted during the public hearing are not uploaded to the Paperless Packet. The legal record is the paper record maintained in the Offices of the Planning & Zoning Department.



### **PLANNING & ZONING COMMISSION**

ROBERT C. WHEATLEY, CHAIRMAN KIM HOEY STEVENSON, VICE-CHAIRMAN R. KELLER HOPKINS J. BRUCE MEARS HOLLY J. WINGATE





DELAWARE sussexcountyde.gov 302-855-7878 T 302-854-5079 F JAMIE WHITEHOUSE, AICP, MRTPI DIRECTOR OF PLANNING & ZONING

## PLANNING AND ZONING AND COUNTY COUNCIL INFORMATION SHEET Planning Commission Public Hearing Date: February 17<sup>th</sup>, 2022

Application: CZ 1951 Shiloh Investments

Applicant: Shiloh Investments, LLC

33712 Wescoats road, suite 5

Lewes, DE 19958

Owner: Shiloh Investments, LLC

33712 Wescoats road, suite 5

Lewes, DE 19958

Site Location: Lying on the south side of Lewes Georgetown Highway (Rt. 9)

approximately 0.15-miles northeast of the intersection of Hudson Road

(S.C.R. 258) and Fisher Road (S.C.R. 262).

Current Zoning: Agricultural Residential (AR-1) Zoning District

Proposed Zoning: Medium Commercial (C-2) Zoning District

Comprehensive Land

Use Plan Reference: Low Density

Councilmanic

District: Mr. Schaeffer

School District: Cape Henlopen School District

Fire District: Milton Fire Department

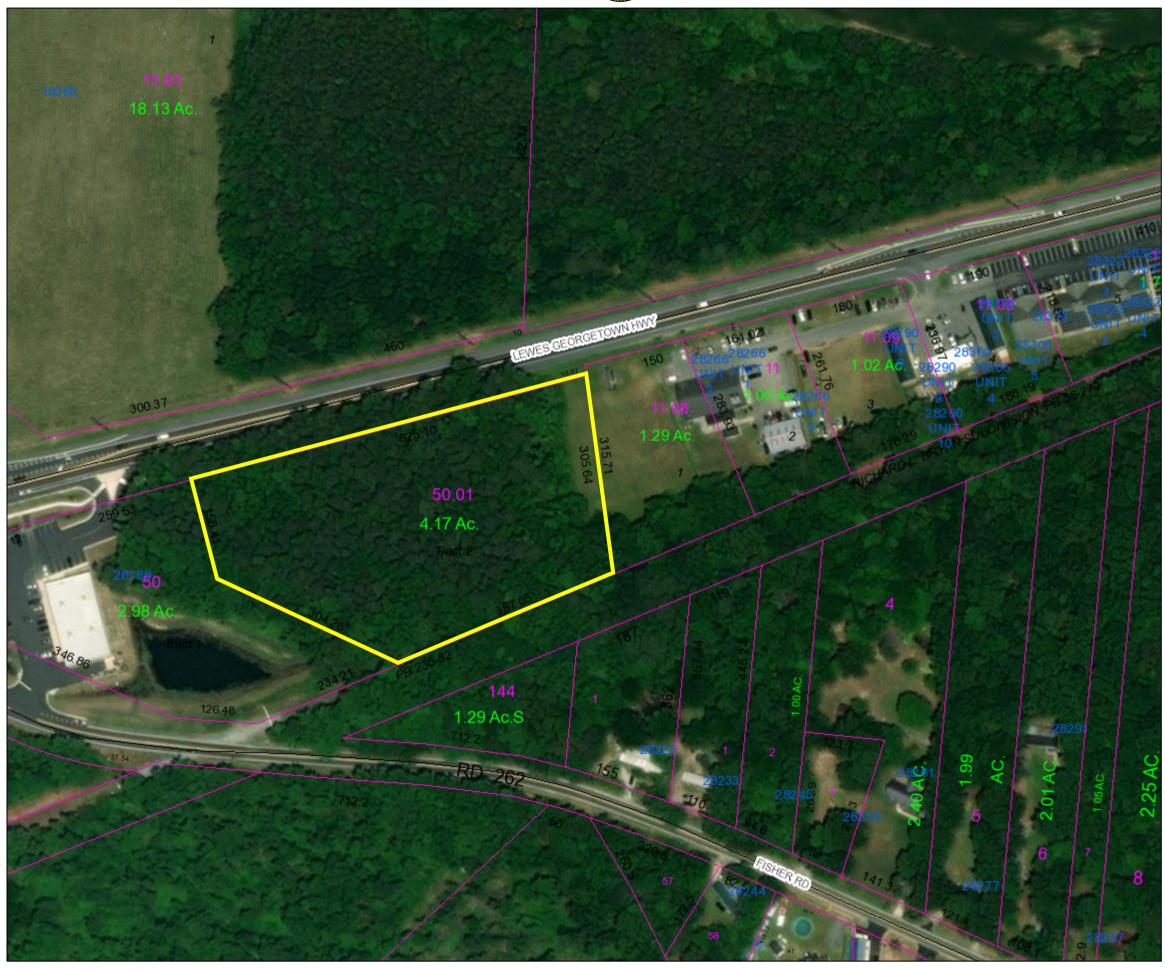
Sewer: Septic

Water: Well

Site Area: 4.17 acres +/-

Tax Map IDs.: 235-30.00-50.01





PIN:	235-30.00-50.01
Owner Name	SHILOH INVESTMENTS LLC
Book	5511
Mailing Address	33712 WESCOATS RD STE
City	LEWES
State	DE
Description	SE OF RT 404/9 APPR
Description 2	361 NE OF RD 262
Description 3	TRACT 2
Land Code	

polygonLayer

Override 1

polygonLayer

Override 1

Tax Parcels

911 Address

Streets

County Boundaries

1:2,257

0 0.0275 0.055 0.11 mi 0 0.0425 0.085 0.17 km



PIN:	235-30.00-50.01
Owner Name	SHILOH INVESTMENTS LLC
Book	5511
Mailing Address	33712 WESCOATS RD STE
City	LEWES
State	DE
Description	SE OF RT 404/9 APPR
Description 2	361 NE OF RD 262
Description 3	TRACT 2
Land Code	

polygonLayer

Override 1

polygonLayer

Override 1 Tax Parcels

911 Address

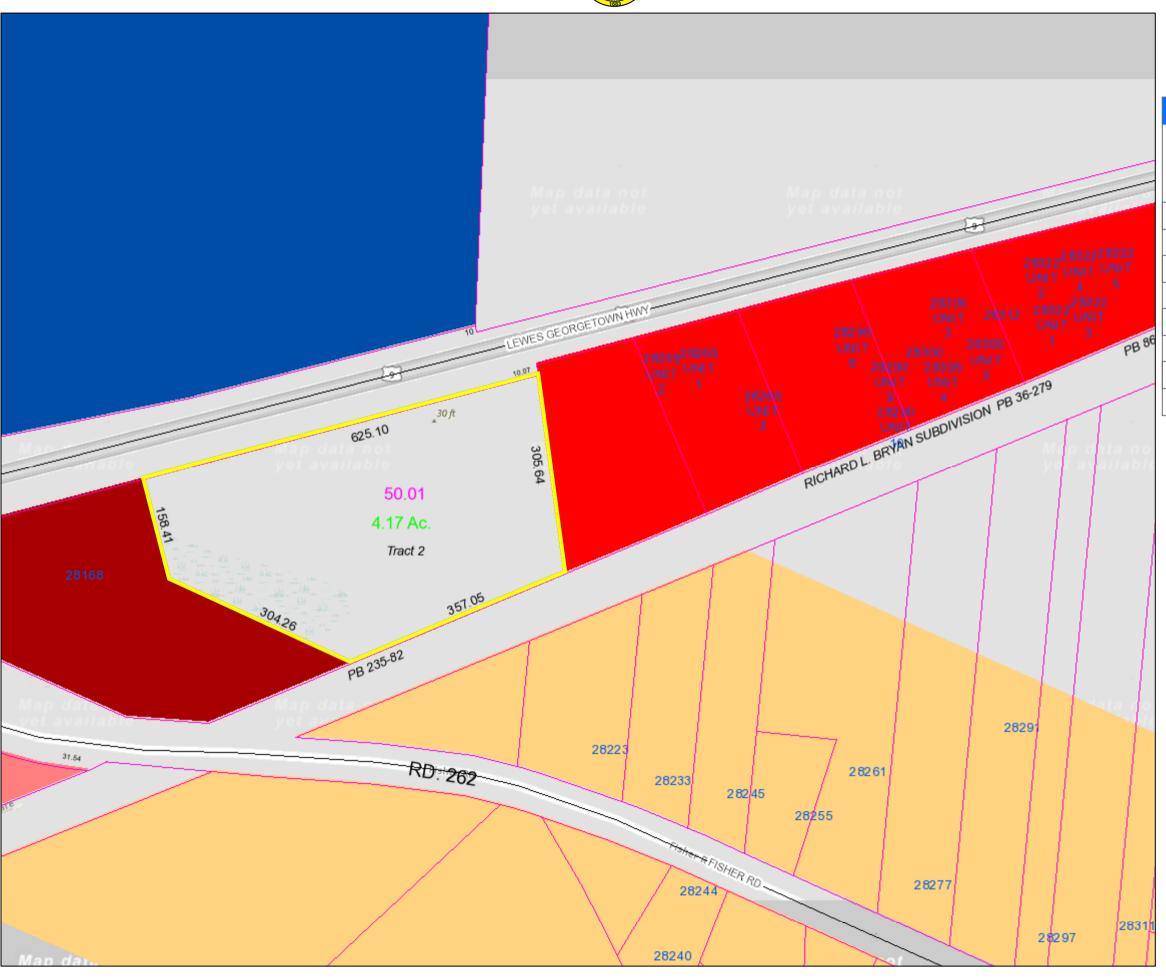
0.0425

Streets

**County Boundaries** 

1:2,257 0.055 0.11 mi 0.085 0.17 km

0.0275



PIN:	235-30.00-50.01
Owner Name	SHILOH INVESTMENTS LLC
	INVESTIMENTS LLC
Book	5511
Mailing Address	33712 WESCOATS RD STE
City	LEWES
State	DE
Description	SE OF RT 404/9 APPR
Description 2	361 NE OF RD 262
Description 3	TRACT 2
Land Code	

polygonLayer
Override 1
polygonLayer
Override 1
Tax Parcels
911 Address
— Streets

1:2,257 0 0.0275 0.055 0.11 mi 0 0.0425 0.085 0.17 km



File #: <u>CU</u> , 2287) 202108<sup>2</sup>40

## Planning & Zoning Commission Application Sussex County, Delaware

Sussex County Planning & Zoning Department 2 The Circle (P.O. Box 417) Georgetown, DE 19947 302-855-7878 ph. 302-854-5079 fax

Type of Application: (please check ap	plicable)							
Conditional Use 4								
Zoning Map Amendment  Site Address of Conditional Use/Zoning Map Amendment  22928 Pine Road Lewes, DE 19958								
						Type of Conditional Use Requested: Storage of materials (barrels) in driveway		
						Tax Map #: <sup>2-34-12.18ԱՄ OO</sup>		Size of Parcel(s): 14,757 square feet
Current Zoning: GR Propose	d Zoning:	Size of Building:						
Land Use Classification: Residential								
Water Provider: Well	Sew	er Provider: Sussex County						
Applicant Information	:							
Applicant Name: Danielle Roach								
Applicant Address: 22928 Pine Road		·						
	State: <u>DE</u>	ZipCode: <u>19958</u>						
Phone #: <u>(302) 841-5742</u>	E-mail: drenl	ken4@gmail.com						
Owner Information								
Owner Name: Danielle Roach								
Owner Address: 22928 Pine Road								
City: Lewes	State: DE	Zip Code: <u>19958</u>						
hone #: <u>(302) 841-5742</u> E-mail: <u>drenken4@gmail.com</u>								
Agent/Attorney/Engineer Information	1							
Agent/Attorney/Engineer Name: Agent/Attorney/Engineer Address:								
City:								
	E mail:							





### **Check List for Sussex County Planning & Zoning Applications**

The following shall be submitted with the application

Completed Application	
o Survey shall show the loo parking area, proposed e	nay be e-mailed to a staff member)
Provide Fee \$500.00	
architectural elevations, photos,	en for the Commission/Council to consider (ex. exhibit books, etc.) If provided submit 8 copies and they f ten (10) days prior to the Planning Commission meeting.
subject site and County staff wil	ice will be sent to property owners within 200 feet of the I come out to the subject site, take photos and place a sign time of the Public Hearings for the application.
DelDOT Service Level Evaluation	Request Response
PLUS Response Letter (if require	d)
The undersigned hereby certifies that the for plans submitted as a part of this application a	ms, exhibits, and statements contained in any papers or are true and correct.
Zoning Commission and the Sussex County Co and that I will answer any questions to the be	hall attend all public hearing before the Planning and ouncil and any other hearing necessary for this application est of my ability to respond to the present and future ce, order, prosperity, and general welfare of the inhabitants
Signature of Applicant/Agent/Attorney Davil Roach	Date: 5-20-21
Signature of Owner  Danill Roach	Date: <u>5-20-2</u>
For office use only:  Date Submitted: 6/1/2  Staff accepting application: 6/1/2  Location of property:	Fee: \$500.00 Check #:
Subdivision: Date of PC Hearing:	Recommendation of PC Commission:

### JAMIE WHITEHOUSE, AICP MRTPI

PLANNING & ZONING DIRECTOR (302) 855-7878 T (302) 854-5079 F jamie.whitehouse@sussexcountyde.gov





### Memorandum

To: Sussex County Planning Commission Members

From: Elliott Young, Planner I

CC: Vince Robertson, Assistant County Attorney and Applicant

Date: February 9, 2022

RE: Staff Analysis for CZ 1951 Shiloh Investments, LLC

This memo provides background and an analysis for the Planning Commission to consider as part of application CZ 1951 to be reviewed during the February 17, 2022 Planning Commission Meeting. This analysis should be included in the record for this application and is subject to comments and information that may be presented during the public hearing.

The request is for a Change of Zone for parcel 235-30.00-50.01 from an Agricultural Residential District (AR-1) to a Medium Commercial District (C-2). The parcel is located on the south side of Lewes Georgetown Highway (Route 9), approximately 0.15-miles northeast of the intersection of Hudson Road (S.C.R. 258) and Fisher Road (S.C.R. 262). The size of the property is 4.17 acres +/-.

The 2018 Sussex County Comprehensive Plan Update (Comprehensive Plan) provides a framework of how land is to be developed. As part of the Comprehensive Plan a Future Land Use Map is included to help determine how land should be zoned to ensure responsible development. The Future Land Use map in the plan indicates that the property has the land use designation of "Low Density." The areas to the to the north are also designated "Low Density".

The adjacent parcels to the south, east and west are designated "Existing Development Area". The uses that the Low-Density Area land use designation recognizes are primarily agricultural activities and homes. Business development should be largely confined those that address the needs of these two uses. Industrial and agribusiness uses that support or depend on agriculture should be permitted. The focus of retail and office uses in Low Density should be for providing convenience goods and services to nearby residents. Commercial uses in these residential areas should be limited in their location, size and hours of operation. More intense commercial uses should generally be avoided in these areas.

As outlined in the 2018 Sussex County Comprehensive Plan, Existing Development Areas primarily consist of existing residential development under the current General Residential and Medium Density Residential zoning districts, as well as some commercial uses. These areas are found throughout the County. The full range of housing types allowed in the existing underlying zoning districts are appropriate in these residential areas, including single-family homes, townhouses, and multi-family units.

The Medium Commercial (C-2) Zoning District is listed as an applicable zoning district for the Low Density Area under Table 4.5-2 "Zoning Districts Applicable to Future Land Use Categories" of the 2018 Sussex County Comprehensive Plan.



### JAMIE WHITEHOUSE, AICP MRTPI

PLANNING & ZONING DIRECTOR

(302) 855-7878 T (302) 854-5079 F jamie.whitehouse@sussexcountyde.gov





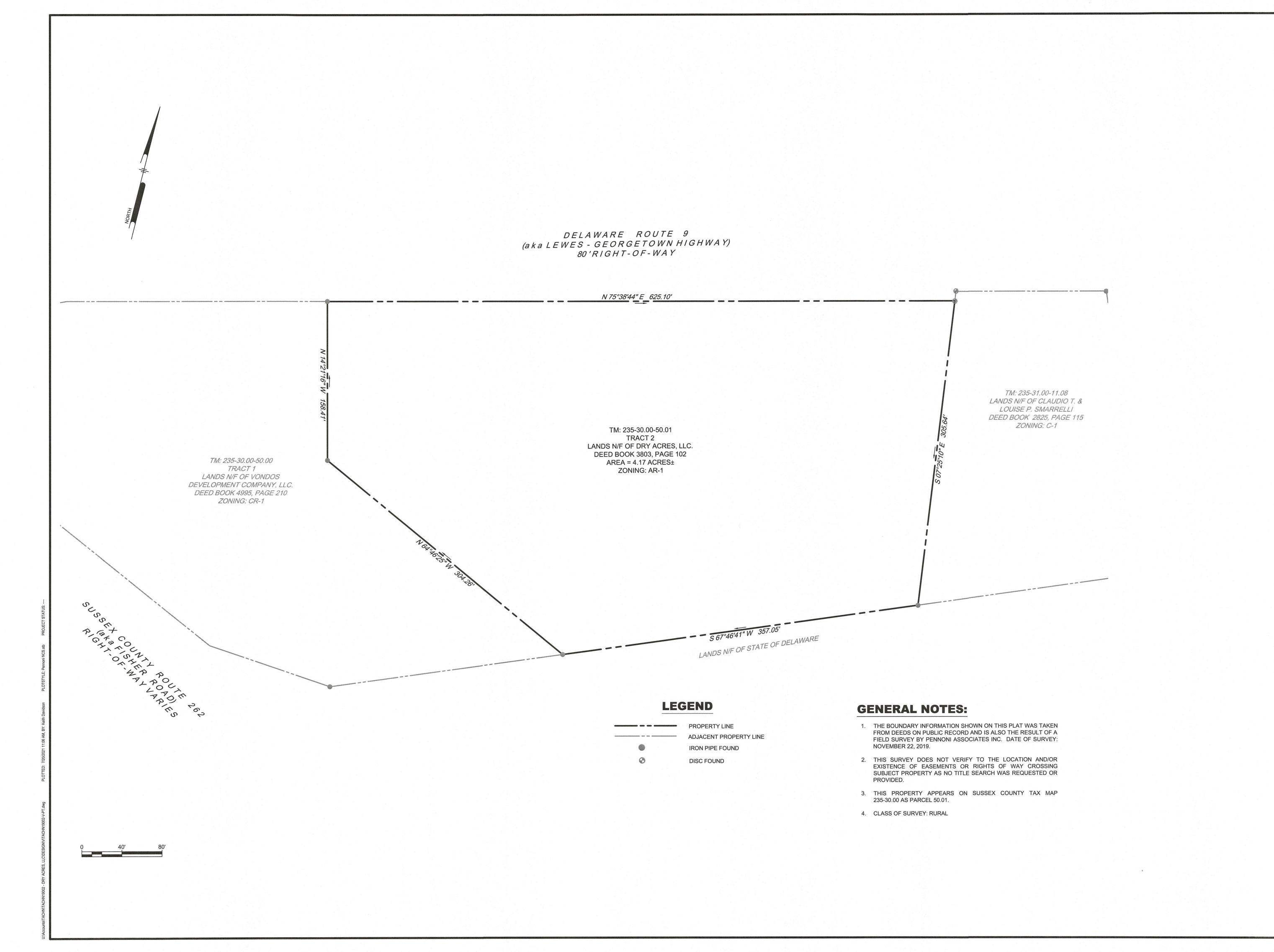
DELAWARE sussexcountyde.gov

The property is currently within an Agricultural Residential (AR-1) Zoning District. The adjacent properties that lie on the east and west sides of the subject site are zoned CR-1 and C-1. The parcel to the north across Lewes Georgetown Highway is zoned Agricultural Residential (AR-1). Parcels to the south which exist on north side of Fisher Road, are zoned General Residential (GR).

Since 2011, there has been one Change of Zone application within a one-mile radius of the subject site, CZ 1866 was approved by the County Council on February 5, 2019.

Based on the analysis of the land use, surrounding zoning and uses, a change of zone to allow for a property to be zoned Medium Commercial (C-2) could be considered as being consistent with the land use, area zoning, and surrounding uses.





Pennoni

PENNONI ASSOCI 18072 Davidson Milton, DE 19

DIMENSIONS MUST BE VERIFIED BY CONTRACTC AND OWNER MUST BE NOTIFIED OF ANY CREPANCIES BEFORE PROCEEDING WITH WORK MINIMUM MINI

DISCREPANCIES BEFORE PROCEEDII

DRED, SUSSEX COUNTY, DELAWARE

A: 235-30.00-50.01

IDARY SURVEY

TM: 235-30.00-50 BOUNDARY SU

NAME OF TAXABLE PARTY.	THE RESIDENCE OF THE PERSON NAMED IN	SANGER OF THE PROPERTY OF THE PARTY OF THE P	THE RESERVE AND ADDRESS OF THE PARTY OF THE	ACAD SAFETY CONTROL OF THE PARTY OF THE PART	TO DO SHOULD AND A	CONTRACTOR DESCRIPTION OF THE PARTY OF THE P
#	#	#	#	#	#	ВУ
						REVISIONS
#	#	#	#	#	#	
#	#	#	#	#	#	NO.
#	#	#	#	#	#	DATE

ALL DOCUMENTS PREPARED BY PENNONI ASSOCIATES
ARE INSTRUMENTS OF SERVICE IN RESPECT OF THE
PROJECT. THEY ARE NOT INTENDED OR REPRESENTED
TO BE SUITABLE FOR REUSE BY OWNER OR OTHERS ON
THE EXTENSIONS OF THE PROJECT OR ON ANY OTHER
PROJECT. ANY REUSE WITHOUT WRITTEN VERIFICATION
OR ADAPTATION BY PENNONI ASSOCIATES FOR THE
SPECIFIC PURPOSE INTENDED WILL BE AT OWNERS
SOLE RISK AND WITHOUT LIABILITY OR LEGAL
EXPOSURE TO PENNONI ASSOCIATES; AND OWNER
SHALL INDEMNIFY AND HOLD HARMLESS PENNONI
ASSOCIATES FROM ALL CLAIMS, DAMAGES, LOSSES AND
EXPENSES ARISING OUT OF OR RESULTING THEREFROM.

PROJECT	TACHN19002
DATE	2021-07-20
DRAWING SCALE	1" = 40'
DRAWN BY	KMD

VR-0201

APPROVED BY

SHEET 1 OF



www.pennoni.com

### SHILOH INVESTMENTS, LLC

CASE NO. CZ1951

ZONING MAP AMENDMENT FROM AR-1 TO C-2

### **OWNER/DEVELOPER:**

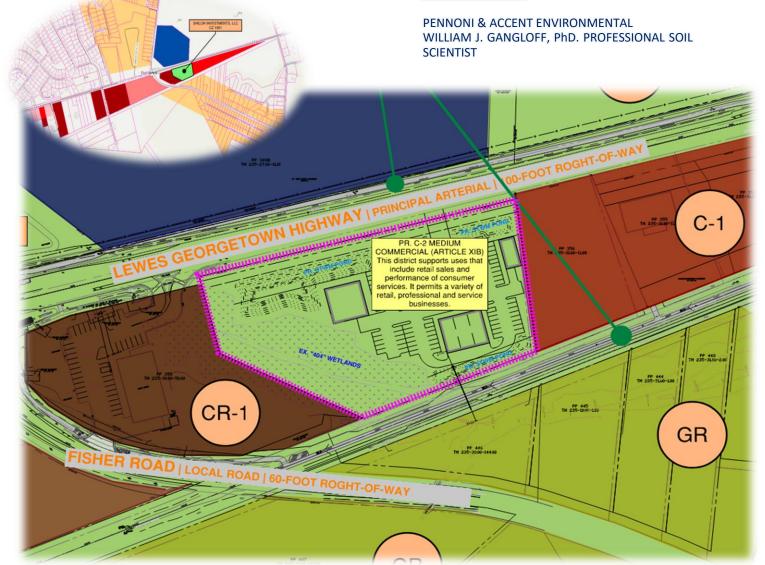
SHILOH INVESTMENTS, LLC 33712 WESCOATS ROAD, SUITE 5 LEWES, DELAWARE 19958

SHILOH INVESTMENTS, LLC 33712 WESCOATS ROAD, SUITE 5 LEWES, DELAWARE 19958

### PLANNER/ENGINEER/SURVEYOR:

PENNONI
18072 DAVIDSON DRIVE
MILTON, DE 19968
MARK H. DAVIDSON, PRINCIPAL LAND PLANNER
ALAN DECKTOR, PE., ENV SP
ERIC WAHL, RLA
JOHN W. HAUPT, PLS

### **ENVIRONMENTAL:**



### **TABLE OF CONTENTS**

### TAB 1 APPLICATION

- a. CZ APPLICATION
- b. BOUNDARY PLAT
- c. DB5511 PG118 235-30.00-50.01
- d. METES AND BOUNDS DESCRIPTION

### TAB 2 EXHIBITS

- a. REZONING ILLUSTRATIVE CONCEPT
- b. REZONING PLAN ILLUSTRATIVE CONCEPT
- c. SUSSEX COUNTY ZONING MAP
- d. SUSSEX COUNTY CONDITIONAL USE MAP
- e. SUSSEX COUNTY 2019 FUTURE LAND USE MAP
- f. ARTESIAN WASTEWATER CPCN
- g. ARTESIAN TIDEWATER WATER CPCN
- h. SFR RESPONSE
- i. DelDOT DRAINAGE REQUEST APPROVAL
- i. SCD APPROVAL FOR PIPE CROSSING
- k. DelDOT BIKE TRAIL DRAWING
- I. SUSSEX COUNTY TAX MAP

### TAB 3 MAPS

a. 2019 AERIAL, 2017, 2012, 2007, 2002, 1997, 1992, 1968, 1961, 1954, 1937 ORTHO— 2020 STATE SRATEGIES, COUNTY ZONING, LAND USE/LAND COVER, NRCS SOILS, STATE WETLANDS, FEMA FLOODPLAIN, GROUNDWATER RECHARGE POTENTIAL, USGS TOPOGRAPHIC AND AREA COMMERCIAL USES AND REZONING APPLICATIONS MAP(S)

### TAB 4 FINDINGS

a. FINDINGS OF FACT

## Mark H. Davidson / Vice President

### **Principal Land Planner/Office Director**

### **EDUCATION**

University of Delaware; Civil Engineering, (1986-1990)

Land Surveying, Delaware Technical & Community College (1984-1986) and Wastewater Microbiology Diploma (1997)

Land Planning, Institute for Public Administration (2006)

### **CERTIFICATIONS**

DNREC Class A Percolation Tester & Class B Septic Designer, (DE #2418)

Sediment & Stormwater Management, Responsible Personnel, DE (#8760) and MD (#4914)

DNREC Certified Construction Reviewer: DE (#1270)

**Delaware Notary** 

### **TRAININGS**

Hydrology, Delaware TR-20 (1993)

Reducing Flood Hazard in Coastal Development (1996)

Law for Managers/Supervisors (1999)

State and Federal Laws (2000)

Advanced Real Estate Law in Delaware (2002)

Land Conservation and Historic Preservation (2003)

Land Surveying Business Diploma (1998)

Project Manager Training I, Pennoni (2015)

### PROFESSIONAL AFFILIATIONS

National Onsite Wastewater Recycling Association

Delaware Onsite Wastewater Recycling Association

American Planning Association

American Institute of Certified Planners

### **HONORS/AWARDS**

Association of Professionals Philanthropy, Brandywine Chapter Fundraising Nominee (2014)

Notable Networker Award, BNI (2013)

### **EXPERIENCE SUMMARY**

Mark H. Davidson serves as Vice President of Pennoni and Office Director for our Southern Delaware, Milton Office. Mark also serves as the Principal Land Planner for Pennoni. He has over 35-years of past experience in Surveying, Engineering, Consulting, Construction and Land Planning. For 12-years he owned a professional engineering, surveying, land planning, environmental and consulting firm that provided professional consulting and design in land planning for residential, industrial, institutional, municipal and commercial applications to a wide range of clients in Delaware and Maryland. Mr. Davidson's project experience includes land development planning, surveying, engineering, environmental design and permitting; construction and project consulting, management and inspection; water resource consulting, management and inspection and municipal consulting, planning and inspection for residential, industrial, institutional, municipal and commercial applications.

Mark is a past director of the Delaware Onsite Wastewater Recycling Association as well as a member of the American Planning Association, American Institute of Certified Planners and has served in the past as a committee member of Delaware Low Impact Development Roundtable Committee, Delaware Pollution Control Strategy Committee, Delaware Sediment & Stormwater Regulatory Advisory Committee, and the Delaware Technical & Community College A/E Curriculum Committee. Past Board Member for the On Site Septic Advisory Board for the State of Delaware. He was also nominated for the Brandywine Chapter Association of Fundraising Professionals Philanthropy Award and has won the BNI Notable Networker Award.

Along with all the experience and education stated and with many years of combined experience in Surveying, Engineering, Consulting and Land Planning, he has been responsible for providing consulting, layout and design in surveying, engineering and land planning for residential, industrial, institutional, municipal and commercial applications to a wide range of clients in Delaware, Maryland, Virginia and West Virginia. He has project managed, studied, planned, surveyed, designed and engineered sustainable, masterplanned communities, commercial and urban redevelopment projects, and the public infrastructure that supports them.

Mark has provided nationwide land planning consulting services to a variety of clientele to help coordinate project startups as well as final construction consulting services when it came to commercial, residential, industrial, municipal, educational and community land planning. Provided additional consulting in civil/site engineering, stormwater management, erosion and sediment control, wastewater collection and disposal, transportation, and environmental. Market areas practiced; Delaware, Maryland, West Virginia, Virginia, North Carolina, South Carolina, North Dakota, Puerto Rico, Canada and Panama.

Additional Project experience includes cutting edge design and technology as well as value engineering and construction to help clients through the ever-changing market including but not limited to solar voltaic and wind generation projects.



# TAB 1 APPLICATION

File #:	
---------	--

## Planning & Zoning Commission Application Sussex County, Delaware

Sussex County Planning & Zoning Department 2 The Circle (P.O. Box 417) Georgetown, DE 19947 302-855-7878 ph. 302-854-5079 fax

Type of Application: (please check applicate Conditional Use	ble)			
Zoning Map Amendment   Zoning Map Amendment				
Site Address of Conditional Use/Zoning Map Amendment				
S. Side of US RT 9 360'+/- E of Fisher Road, Broad	lkill Hundred   Tr	act 2		
Type of Conditional Use Requested: N/A	<u> </u>			
Tax Map #: 235-30.00-50.01		_ Size of Parcel(s):	4.17 +/- AC	
Current Zoning: AR-1 Proposed Zon	ning: C2	_ Size of Building:	ТВО	
Land Use Classification: Low Density   Level 3	Between Exis	ting Developing Areas	and C-1 and CR-1 properties	
Water Provider: PRIVATE	Sewe	r Provider: PRIVAT	E	
Applicant Information				
Applicant Name: SHILOH INVESTMENTS, LL	C			
Applicant Address: 33712 WESCOATS ROAD,	SUITE 5			
City: <u>LEWES</u>	State: DE	ZipCode:	19958	
		@LANDVENTURES, COM	and MDYER@IPMEQUITIES.COM	
Owner Information				
Owner Name: SHILOH INVESTMENTS, LLC				
Owner Address: 33712 WESCOATS ROAD, SUI	ITE 5			
City: LEWES	State: DE	Zip Code:	: 19958	
Phone #: (302) 644-1400	E-mail: PDYER		and MDYER@IPMEQUITIES.COM	
Agent/Attorney/Engineer Information				
Agent/Attorney/Engineer Name: PENNONI	I   MR. MARK H	DAVIDSON		
Agent/Attorney/Engineer Address: 18072 DA	AVIDSON DRIV	E		
City: MILTON	State: DE	Zip Code	: 19960	
Phone #: (302) 684-8030		IDSON@PENNONI.		



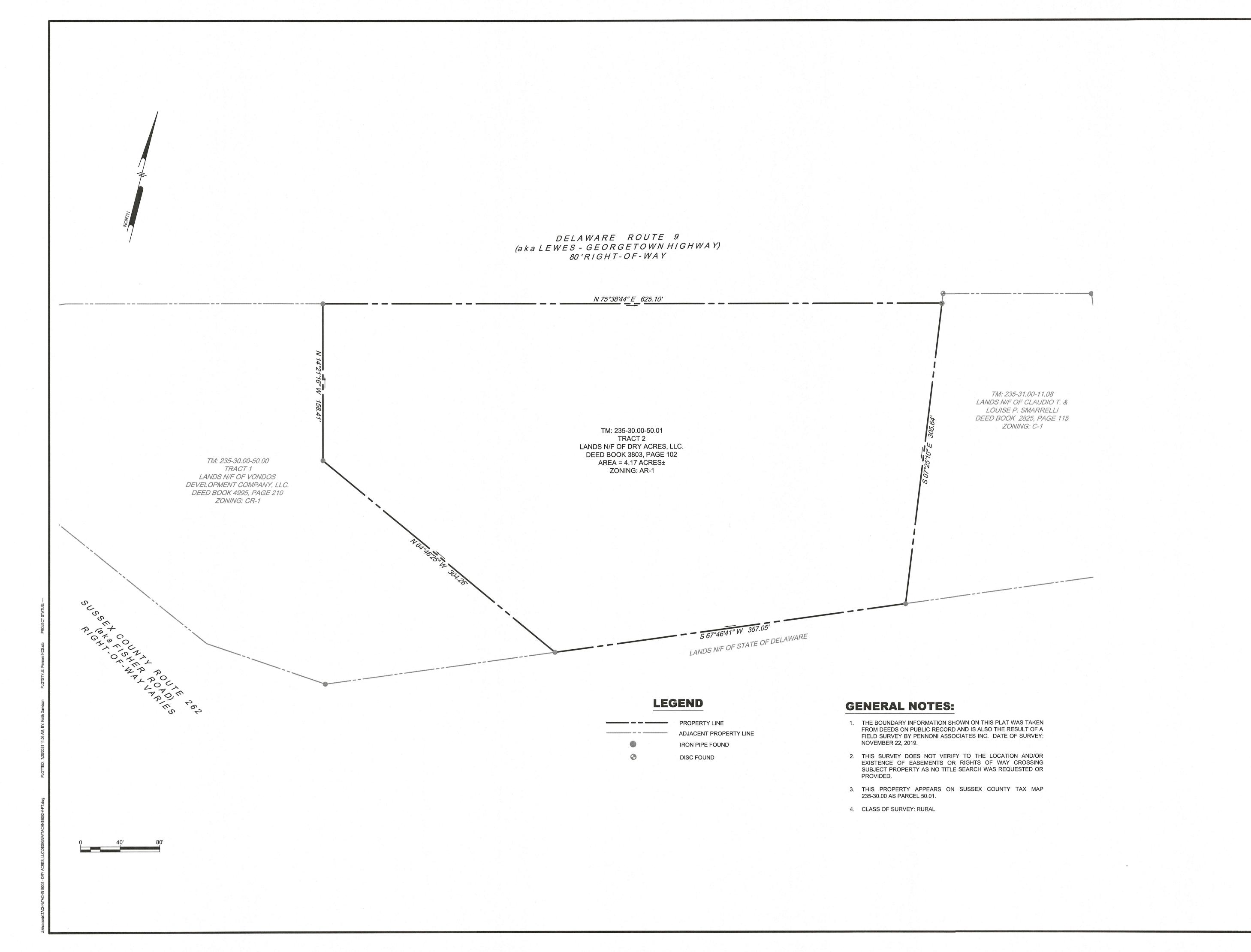


## Check List for Sussex County Planning & Zoning Applications The following shall be submitted with the application

	the following shall be submitted with the application
<u> </u>	Completed Application
✓	Provide eight (8) copies of the Site Plan or Survey of the property  Survey shall show the location of existing or proposed building(s), building setbacks, parking area, proposed entrance location, etc.  Provide a PDF of Plans (may be e-mailed to a staff member)  Deed or Legal description
<u> </u>	Provide Fee \$500.00
<u> </u>	Optional - Additional information for the Commission/Council to consider (ex. architectural elevations, photos, exhibit books, etc.) If provided submit 8 copies and they shall be submitted a minimum of ten (10) days prior to the Planning Commission meeting.
<u> </u>	Please be aware that Public Notice will be sent to property owners within 200 feet of the subject site and County staff will come out to the subject site, take photos and place a sign on the site stating the date and time of the Public Hearings for the application.
<u>✓</u>	DelDOT Service Level Evaluation Request Response
<u> </u>	PLUS Response Letter (if required)
	igned hereby certifies that the forms, exhibits, and statements contained in any papers or itted as a part of this application are true and correct.
Zoning Com and that I w needs, the I	y that I or an agent on by behalf shall attend all public hearing before the Planning and nmission and the Sussex County Council and any other hearing necessary for this application will answer any questions to the best of my ability to respond to the present and future health, safety, morals, convenience, order, prosperity, and general welfare of the inhabitants ounty, Delaware.
Signature (	of Applicant/Agent/Attorney
	Date: 8-40-4/
Signature o	of Owner
	Date: 8-40-41
Subdivision:	
Date of PC He	earing: Recommendation of PC Commission:

Decision of CC: \_\_\_\_\_

Date of CC Hearing:



ANDS N/F OF DRY ACRES, BROADKILL HUNDRED, SUSSEX COUNTY, DELAW.

PROGRAMMENT CONTRACTOR	THE RESERVE AND ADDRESS OF THE PARTY OF THE	CONTRACTOR AND ADDRESS OF THE PARTY OF THE P	processation	Management of the last		The state of the s
#	#	#	#	#	#	ВУ
						REVISIONS
#	#	#	#	#	#	*************
#	#	#	#	#	#	NO.
#	#	#	#	#	#	DATE

ALL DOCUMENTS PREPARED BY PENNONI ASSOCIATES ARE INSTRUMENTS OF SERVICE IN RESPECT OF THE PROJECT. THEY ARE NOT INTENDED OR REPRESENTED TO BE SUITABLE FOR REUSE BY OWNER OR OTHERS ON THE EXTENSIONS OF THE PROJECT OR ON ANY OTHER PROJECT. ANY REUSE WITHOUT WRITTEN VERIFICATION OR ADAPTATION BY PENNONI ASSOCIATES FOR THE SPECIFIC PURPOSE INTENDED WILL BE AT OWNERS SOLE RISK AND WITHOUT LIABILITY OR LEGAL EXPOSURE TO PENNONI ASSOCIATES; AND OWNER SHALL INDEMNIFY AND HOLD HARMLESS PENNONI ASSOCIATES FROM ALL CLAIMS, DAMAGES, LOSSES AND EXPENSES ARISING OUT OF OR RESULTING THEREFROM.

	PROJECT	TACHN19002
	DATE	2021-07-20
	DRAWING SCALE	1" = 40'
- 1		

KMD APPROVED BY

Electronically Recorded Document# 2021000046152 BK: 5511 PG: 118 Recorder of Deeds, Scott Dailey On 7/20/2021 at 2:19:09 PM Sussex County, DE

Consideration: \$225,000.00 County/Town: \$3,375.00 State: \$5,625.00 Total: \$9,000.00

Doc Surcharge Paid Town: SUSSEX COUNTY

TAX MAP AND PARCEL #: 2-35 30.00 50.01 PREPARED BY & RETURN TO: Baird Mandalas Brockstedt LLC 1413 Savannah Road Lewes, DE 19958 File No. RE21-0953/HG

THIS DEED, made this 20th day of July, 2021,

- BETWEEN -

<u>DRY ACRES, LLC, A DELAWARE LIMITED LIABILITY COMPANY</u>, of 16793 Island Farm lane, Milton, DE 19968, party of the first part,

- AND -

SHILOH INVESTMENTS, LLC, A DELAWARE LIMITED LIABILITY COMPANY, of 33712 Wescoats Road, Suite 5, Lewes, DE 19958, party of the second part.

WITNESSETH: That the said party of the first part, for and in consideration of the sum of Two Hundred Twenty-Five Thousand and 00/100 Dollars (\$225,000.00), lawful money of the United States of America, the receipt whereof is hereby acknowledged, hereby grants and conveys unto the party of the second part, and its heirs and assigns, in fee simple, the following described lands, situate, lying and being in Sussex County, State of Delaware:

**ALL** that certain lot or parcel of land situate, lying and being in Broadkiln Hundred, Sussex County and State of Delaware, and being more particularly described as follows:

BEGINNING at a rebar set along the southern 80 foot right-of-way line of US Route 9 (SCR 018) at the corner of lands n/f Vondos Development Co. LLC; thence along said southern right-of-way line, North 75 degrees 38 minutes 44 seconds East for a distance of 625.10 feet to a Deldot disk found at a point on the property line of lands n/f Claudio T. & Louise P. Smarrelli; thence along said lands of Smarrelli, South 07 degrees 25 minutes 10 seconds East for a distance of 305.64 feet to an iron pipe found along the northern property line of lands n/f Penn Railroad (DM&V Branch); thence along said lands, South 67 degrees 46 minutes 41 seconds West for a distance of 357.05 feet to a point in United States regulated non-tidal wetlands; thence passing through said wetlands, North 64 degrees 46 minutes 25 seconds West for a distance of 304.26 feet to a point; thence continuing through said wetlands, North 14 degrees 21 minutes 16 seconds West for a distance of 158.41 feet to the place of beginning.

Document# 2021000046152 BK: 5511 PG: 119
Recorder of Deeds, Scott Dailey On 7/20/2021 at 2:19:09 PM Sussex County, DE Doc Surcharge Paid

**CONTAINING** 4.17 acres± and being all of tract 2, including 1.02 acres± of Non-Tidal U.S. Wetlands along the western portion of said property and delineated as Area B as shown on a plat prepared by Axiom Engineering, LLC and recorded in the Sussex County Recorder of Deeds office on September 13, 2016 in Plot Book 235 page 82.

**BEING** part of the same lands conveyed to Dry Acres, LLC, a Delaware limited liability company from The Island Farm, Inc, a Delaware Corporation, by Deed dated June 30, 2010, recorded in the Office of the Recorder of Deeds in and for Sussex County, Delaware, on July 2, 2010, in Deed Book 3802, Page 102.

**SUBJECT** to any and all restrictions, reservations, conditions, easements and agreements of record in the Office of the Recorder of Deeds in and for Sussex County, Delaware.

THIS PROPERTY is located in the vicinity of land used primarily for agricultural purposes on which normal agricultural uses and activities have been afforded the highest priority use status. It can be anticipated that such agricultural uses and activities may now or in the future involve noise, dust, manure and other odors, the use of agricultural chemicals and nighttime farm operations. The use and enjoyment of this property is expressly conditioned on acceptance of any annoyance or inconvenience which may result from such normal agricultural uses and activities.

**IN WITNESS WHEREOF**, the said Dry Acres, LLC, a Delaware Limited Liability Company has caused its name to be hereunto set, and its common and corporate seal to be hereunto affixed, duly attested, the day and year first above written.

DRY ACRES, LLC, A DELAWARE LIMITED LIABILITY COMPANY

Witness

By: Shauna L. Thompson, President

STATE OF DELAWARE, COUNTY OF SUSSEX: to-wit

**BE IT REMEMBERED**, that on this 20th day of July, A.D. 2021, personally appeared before me, the Subscriber, a Notary Public in and for the State and County aforesaid, Shauna L. Thompson, President of Dry Acres, LLC, a Delaware Limited Liability Company, party to this Indenture, known to me personally to be such, and acknowledged this Indenture to be her act and deed and the act and deed of said corporation; that the signature of the President is in her own proper handwriting and the seal affixed is the common and corporate seal of said corporation; and that her act of signing, sealing, acknowledging and delivering said Indenture was first duly authorized by a resolution of the Board of Directors of said corporation.

GIVEN under my Hand and Seal of Office the day and year aforesaid.

HEIDI J. A. GILMORE ATTORNEY AT LAW WITH POWER TO ACT AS NOTARY PUBLIC PER 29 DEL. C SEC 4323 (A)3

Nøtary Public

My Commission Expires:



www.pennoni.com

### **METES AND BOUNDS DESCRIPTION**

### TRACT 2

### LANDS NOW OR FORMERLY OF DRY ACRES, L.L.C.

### TAX MAP 235-30.00-50.01

**All that certain piece,** parcel and tract lying and being situate on the south side of Lewes Georgetown Highway (U.S. Route 9), Broadkill Hundred, Sussex County, Delaware and being more particularly described as follows:

**BEGINNING** at a disk found on the southerly right-of-way of U.S. Route 9 (a.k.a. Lewes Georgetown Highway), said road having a width of 80 feet, said disk being a common corner for this tract and the Lands now or formerly of Claudio T. & Louise P. Smarrelli, Trustees; thence from the point of beginning, by and with the common line between this tract and Smarrelli, **South o7 degrees, 25 minutes, 10 seconds East, 305.64 feet** to an iron pipe found on the northerly line of Lands Now or Formerly of The State Of Delaware (formerly once the Delaware Central Railroad); thence by and with the line of The State of Delaware **South 67 degrees, 46 minutes, 41 seconds West, 357.05 feet** to an iron pipe found, said iron pipe being a common corner for this tract and the Lands of Now or Formerly of Vondos Development Company, LLC (Tract 1); thence by and with the common line for this tract and the said Tract 1 the following two (2) courses and distances;

- 1. North 64 degrees, 46 minutes, 25 seconds West, 304.26 feet to an iron pipe found;
- 2. **North 14 degrees, 21 minutes, 16 seconds West, 158.41 feet** to an iron pipe found;

Tax Map 233-30-50.01

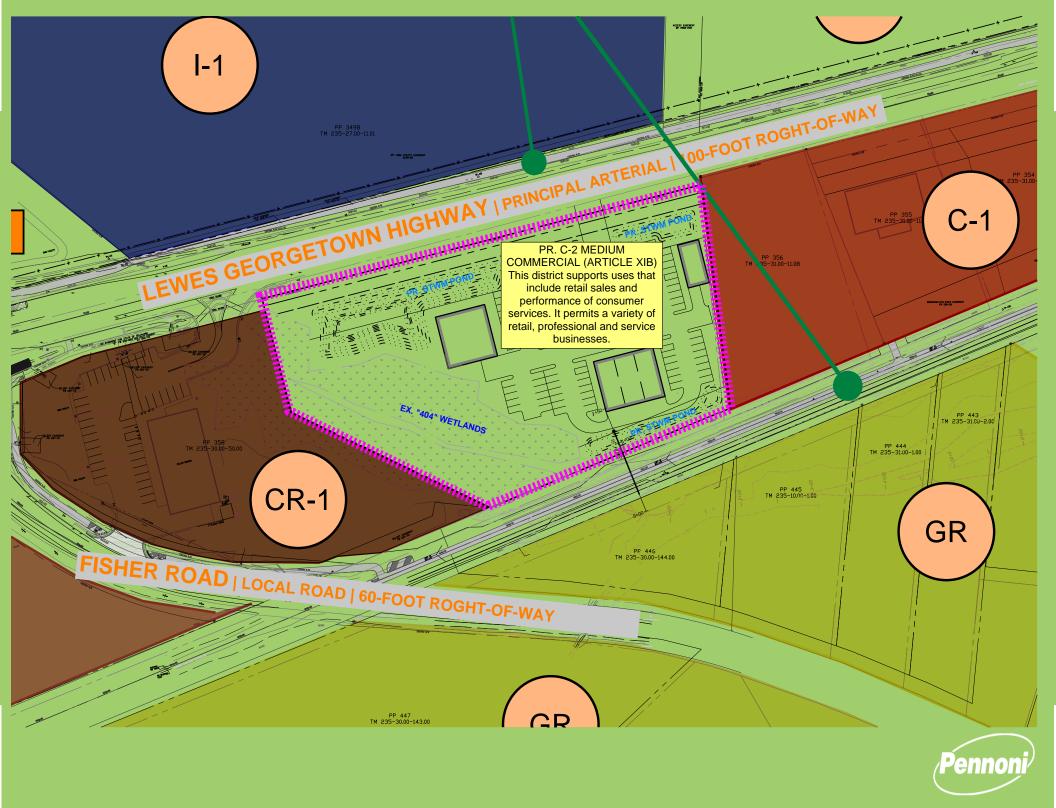
Metes and Bounds Particular Description

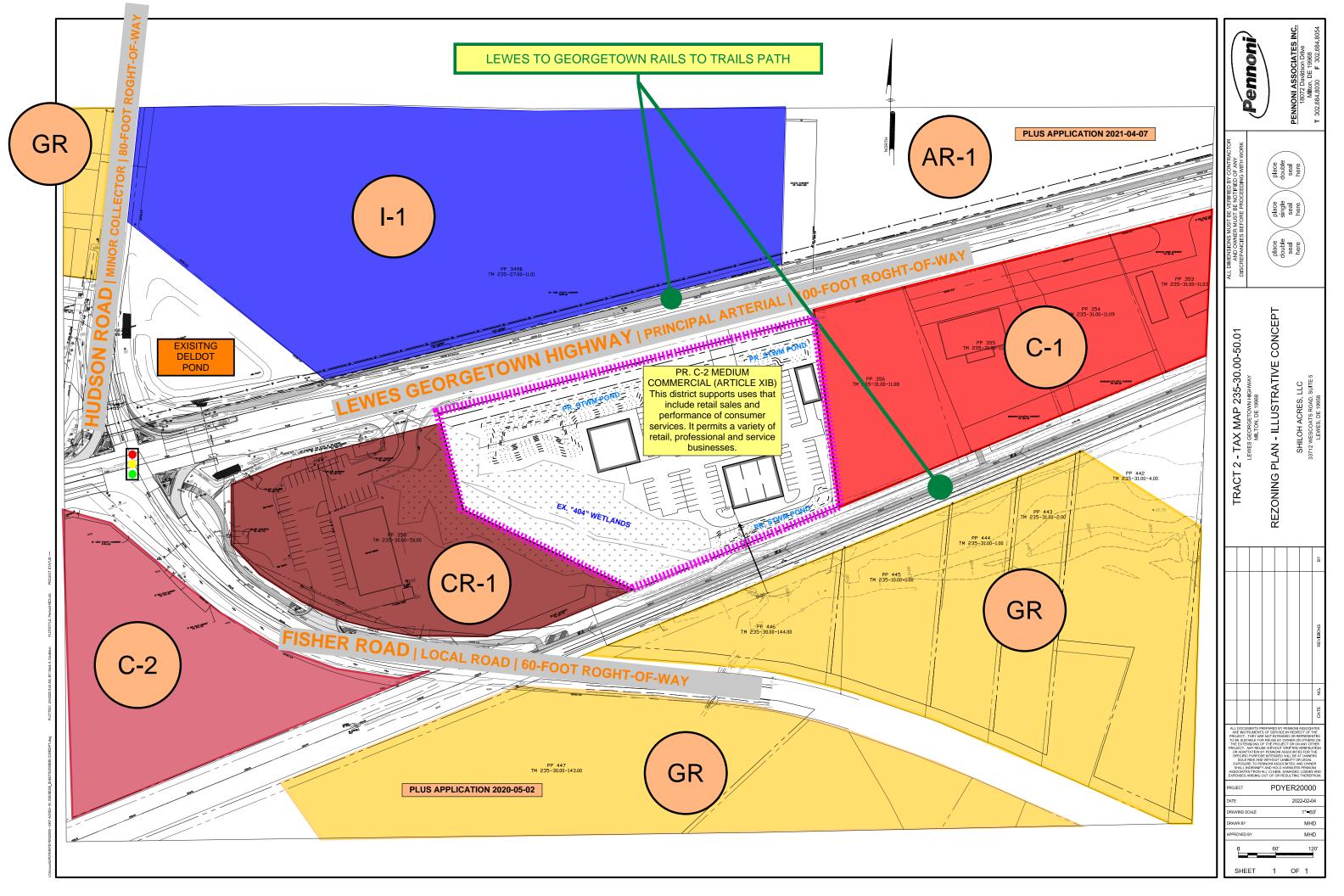
Said iron pipe located on the southerly right-of-way of U.S. Route 9; thence by and with said right-of-way, **North 75 degrees**, **38 minutes**, **44 seconds East**, **625.10 feet** to the **Point of Beginning** for this description.

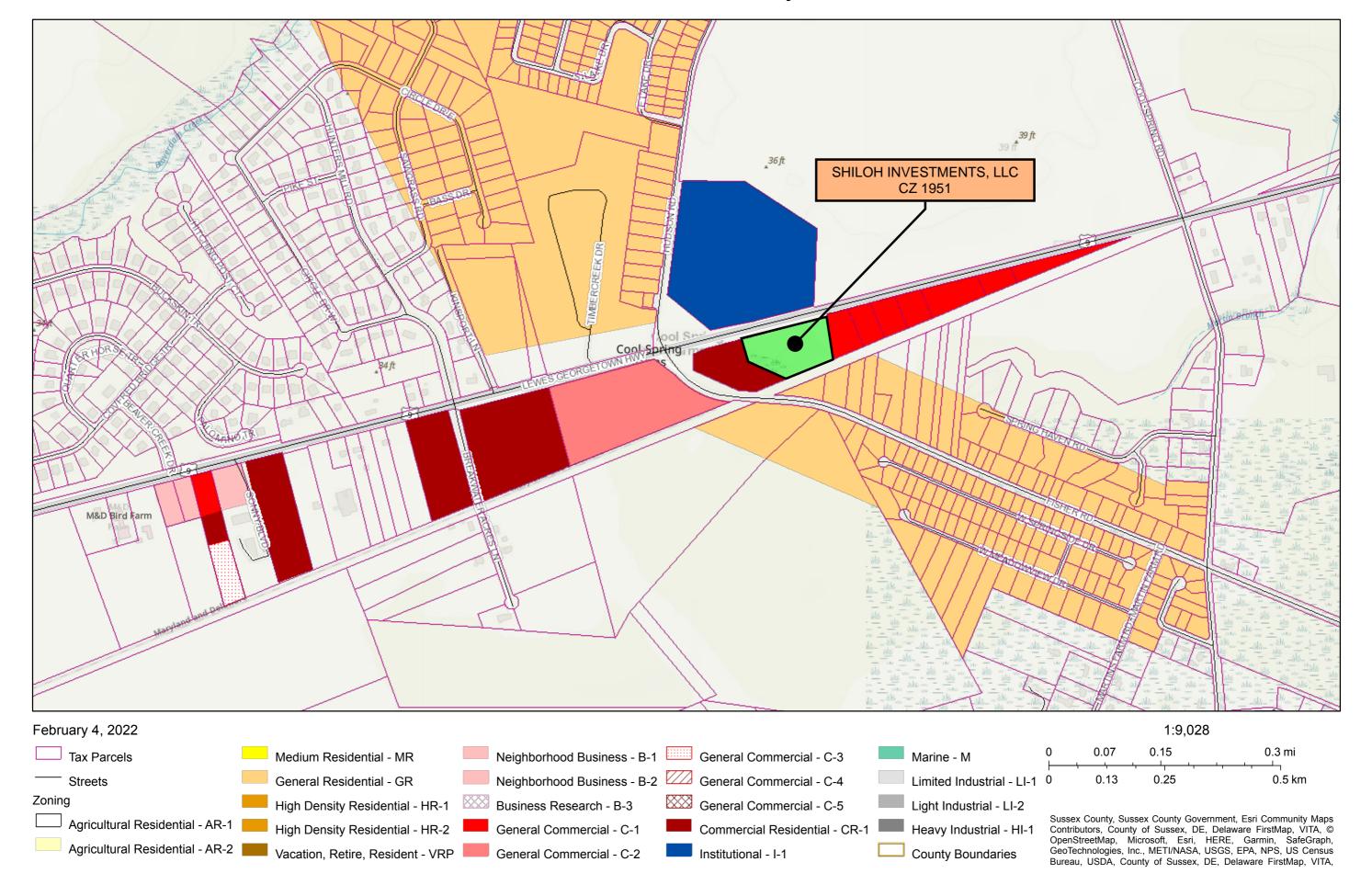
This tract is encumbered by a stormwater management easement running adjacent to, and parallel with TM: 235-30.00-50.00, per executed agreement of Memorandum of Understanding for stormwater management design associated with the proposed Harbeson Dollar General and its potential impacts to the existing onsite wetlands.

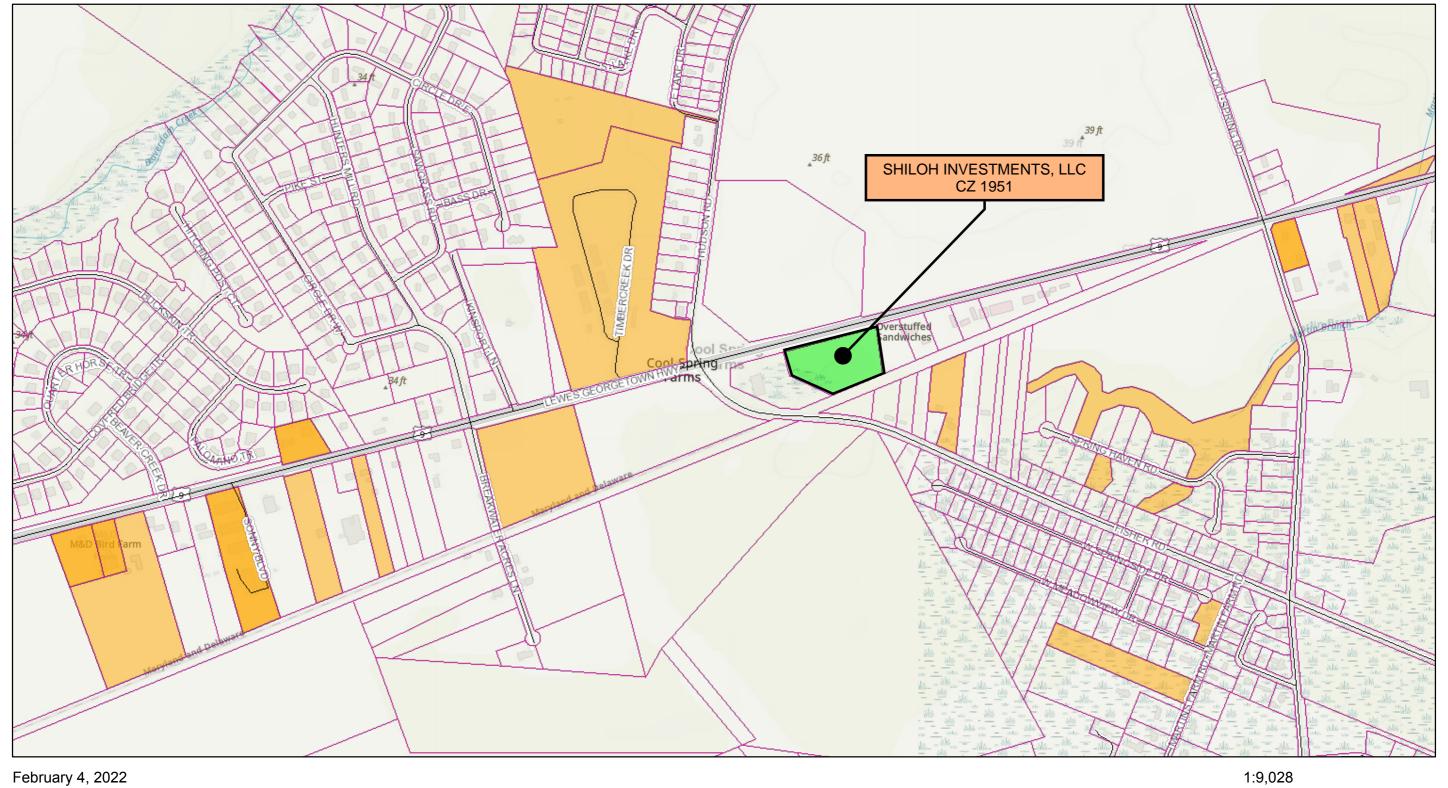
This tract contains 4.17 acres of land, more or less, as shown on a plat prepared by Axiom Engineering Survey, titled Minor Subdivision Plan and is Dated 03 August 2016 and recorded among the land records of Sussex County in Plat Book 235, Page 82 et. seq.

# TAB 2 EXHIBITS









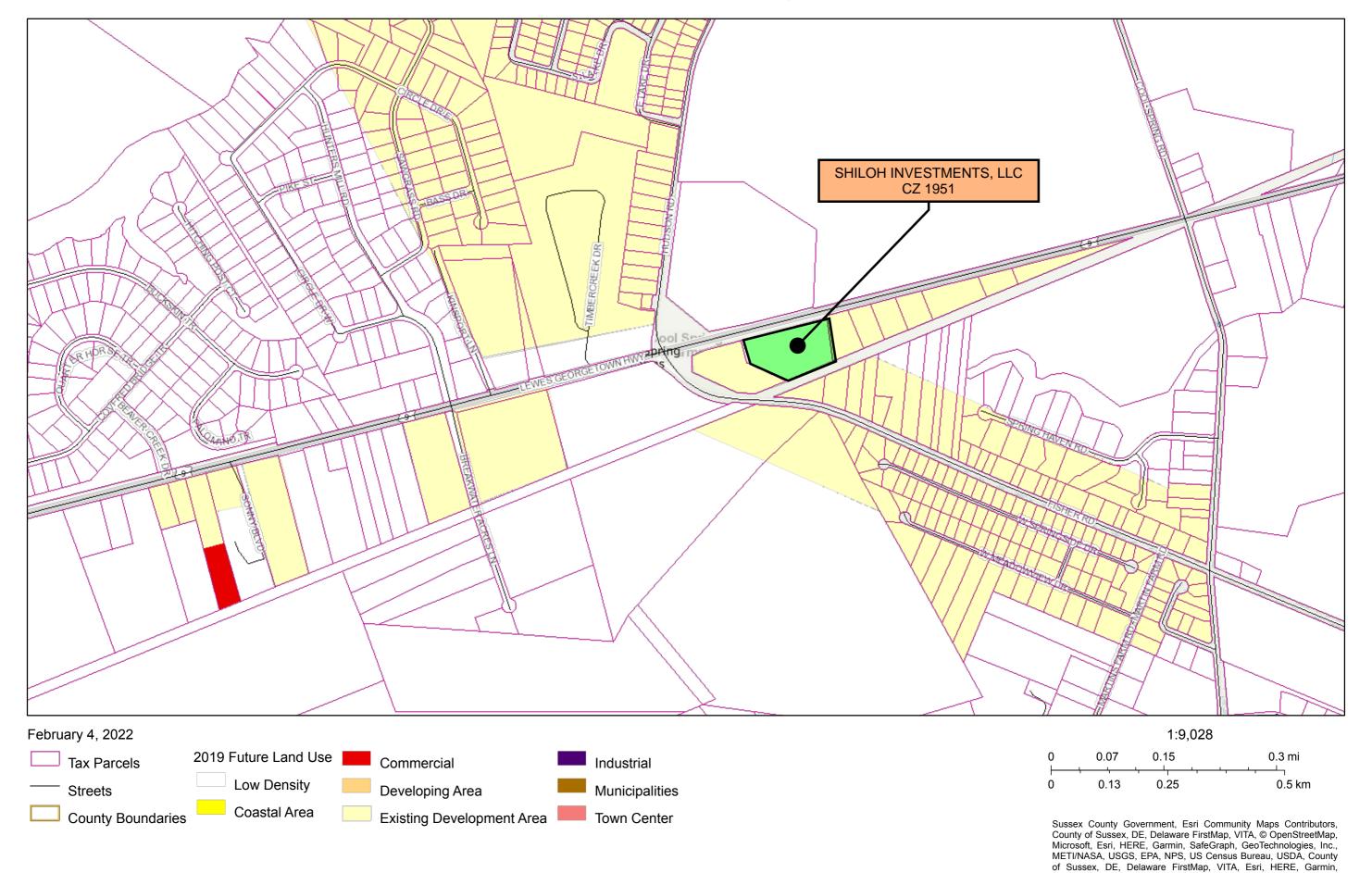


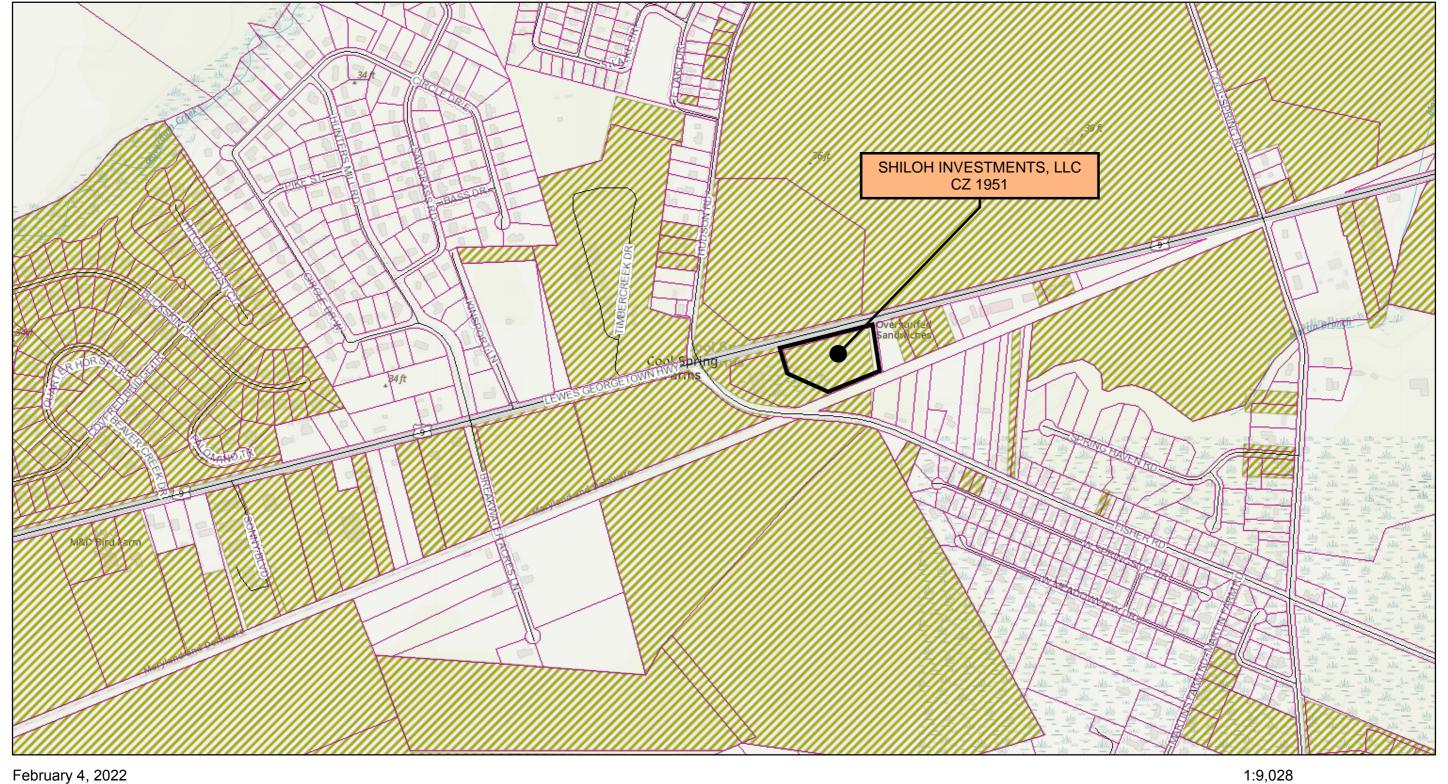
Conditional Use

Sussex County Government, Esri Community Maps Contributors, County of Sussex, DE, Delaware FirstMap, VITA, © OpenStreetMap, Microsoft, Esri, HERE, Garmin, SafeGraph, GeoTechnologies, Inc., METI/NASA, USGS, EPA, NPS, US Census Bureau, USDA, County of Sussex, DE, Delaware FirstMap, VITA, Esri, HERE, Garmin,


0.3 mi

0.5 km

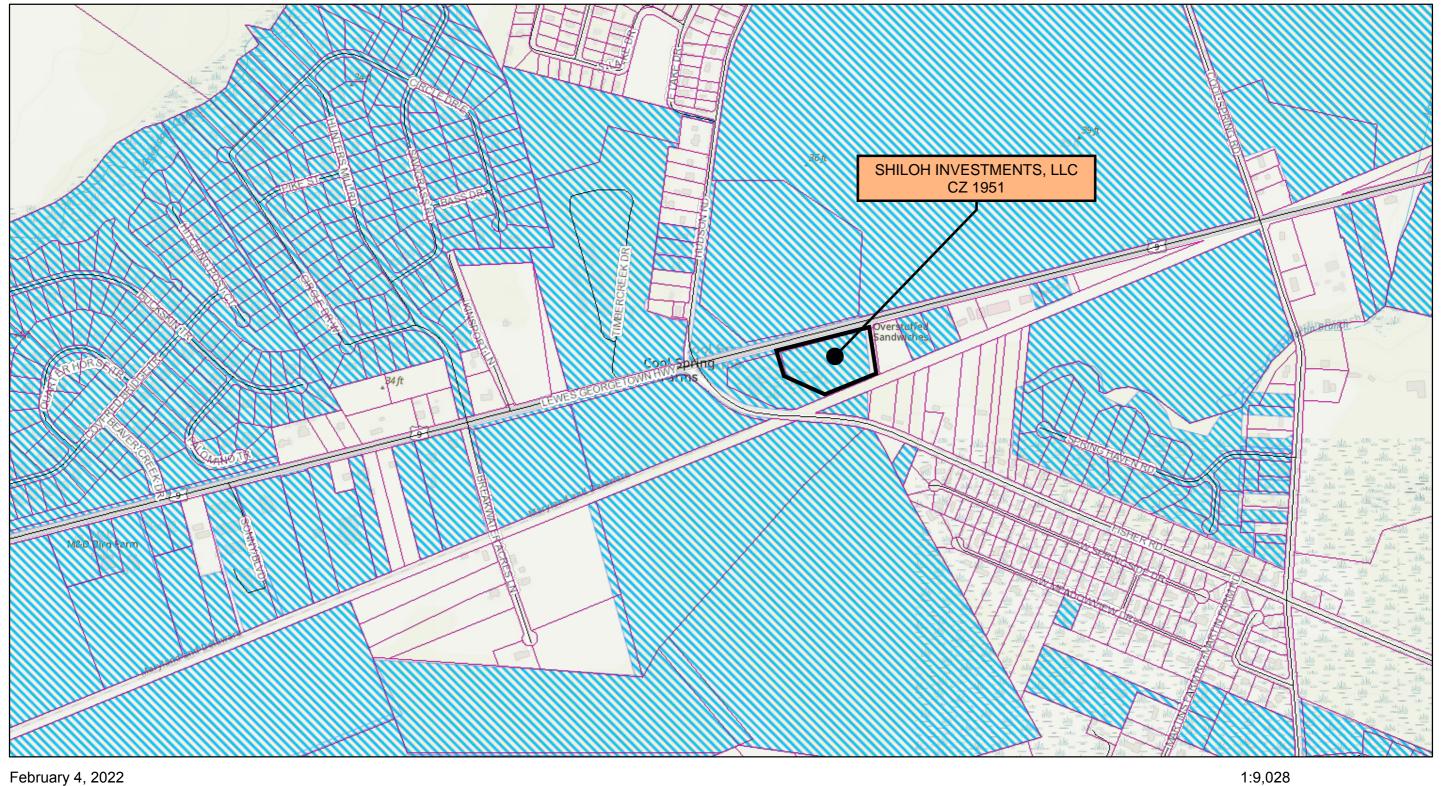









Delaware Public Service Commission, Sussex County Government, Esri Community Maps Contributors, County of Sussex, DE, Delaware FirstMap, VITA, © OpenStreetMap, Microsoft, Esri, HERE, Garmin, SafeGraph, GeoTechnologies, Inc., METI/NASA, USGS, EPA, NPS, US Census Bureau, USDA, County of Sussex, DE, Delaware







Delaware Public Service Commission, Sussex County Government, Esri Community Maps Contributors, County of Sussex, DE, Delaware FirstMap, VITA, © OpenStreetMap, Microsoft, Esri, HERE, Garmin, SafeGraph, GeoTechnologies, Inc., METI/NASA, USGS, EPA, NPS, US Census Bureau, USDA, County of Sussex, DE, Delaware



#### STATE OF DELAWARE

### DEPARTMENT OF TRANSPORTATION

800 BAY ROAD
P.O. BOX 778
DOVER, DELAWARE 19903

JENNIFER COHAN SECRETARY

July 22, 2020

Mr. Jamie Whitehouse, Director Sussex County Planning & Zoning P.O. Box 417 Georgetown, DE 19947

Dear Mr. Whitehouse:

The Department has completed its review of a Service Level Evaluation Request for the **Preston L. Dyer & Mason Dyer - 2** rezoning application, which we received on June 25, 2020. This application is for an approximately 4.17-acre parcel (Tax Parcel: 235-30.00-50.01). The subject land is located on the south side of US Route 9, approximately 650 feet southeast of the intersection of US Route 9 and Hudson Road (Sussex Road 258) / Fisher Road (Sussex Road 262). The subject land is currently zoned as AR-1 (Agricultural Residential), and the applicant is seeking to rezone the land to C-2 (Medium Commercial) to develop an unspecified number of square feet of professional / medical office space.

Per the 2019 Delaware Vehicle Volume Summary, the annual average and summer average daily traffic volumes along the segment of US Route 9 where the subject land is located, which is from Delaware Route 5 to Delaware Route 1, are 13,160 and 16,937 vehicles per day, respectively.

Our volume-based criteria for requiring a traffic impact study (TIS), addressed in Section 2.2.2.1 of the <u>Development Coordination Manual</u>, are that a development generates more than 500 trips per day or 50 trips during a weekly peak hour. While it seems that the above criteria could be met, we presently cannot predict the site's trip generation with enough accuracy to make a TIS useful. Thus, we recommend that this rezoning application be considered without a TIS and that the need for a TIS be evaluated when a subdivision or land development plan is proposed.

If the County approves this application, the applicant should be reminded that DelDOT requires compliance with State regulations regarding plan approvals and entrance permits, whether or not a TIS is required.



Mr. Jamie Whitehouse Page 2 of 2 July 22, 2020

Please contact Mr. Claudy Joinville, at (302) 760-2124, if you have questions concerning this correspondence.

Sincerely,
T. William Broshonbrough, J.

T. William Brockenbrough, Jr.

**County Coordinator** 

**Development Coordination** 

### TWB:cjm

Constance C. Holland, Coordinator, Cabinet Committee on State Planning Issues
Preston L. Dyer & Mason Dyer - 2, Applicant
Todd Sammons, Assistant Director, Development Coordination
Gemez Norwood, South District Public Works Manager, Maintenance & Operations
Susanne K. Laws, Sussex County Review Coordinator, Development Coordination
Derek Sapp, Subdivision Manager, Development Coordination
Kevin Hickman, Subdivision Manager, Development Coordination
Brian Yates, Subdivision Manager, Development Coordination
John Andrescavage, Subdivision Manager, Development Coordination
James Argo, South District Project Reviewer, Maintenance & Operations
Troy Brestel, Project Engineer, Development Coordination
Claudy Joinville, Project Engineer, Development Coordination



#### STATE OF DELAWARE

### DEPARTMENT OF TRANSPORTATION

P.O. BOX 778

DOVER, DELAWARE 19903

NICOLE MAJESKI SECRETARY

7 July 2021

Alan M. Decktor Pennoni 18072 Davidson Drive Milton, DE 19968

RE: Dry Acres LLC, TM 235-30.00-50.01, Deed Book 3803, Page 102 US Route 9, East of Fisher Road Site Drainage Improvement on State Railroad Property

Mr. Decktor:

This letter is in reference to the request to add an outfall pipe from the proposed stormwater facility to a location on the southern side of the proposed Georgetown to Lewes Trail, between the proposed trail and the existing property line of the State owned parcel. The Railroad Section has evaluated this request and does not have any objection to the request provided the following conditions are met.

- 1. The site must still obtain all required permits and approval, including that of DelDOT's Subdivision and Sussex Conservation District (SCD). This no objection does not relieve the owner of any of those obligations and those, and other organizations, may have additional comments related to this drainage.
- 2. This approval is contingent upon approval from SCD and that the post-developed water surface elevation in the downstream receiving channel (south of the railroad) does not increase by more than 0.05' for 10 and 100-year storm events. DelDOT's Railroad Section would require a copy of all drainage calculations regarding the pre/post development.
- 3. The owner will be responsible for all cost associated with the installation of the pipe within DelDOT's property. Any pipe on DelDOT property will need to be RCP Class IV.
- 4. DelDOT's installation of the trail, in this location, is planned for the fall of 2021/spring of 2022. To avoid disruptions to the trail it would be recommended to have this pipe installed in conjunction with the construction of the trail. Conversations between the property owner and DelDOT will continue to determine the timing of the installation.
- 5. An agreement will be required between the property owner and DelDOT that states the owner will be responsible for the cost of future maintenance of the pipe, including that of maintaining pedestrian and bicycle traffic along the trail during repairs, if required. This could be accomplished through DelDOT's Record Plan process.

Please contact me if you need additional information at 302-760-4882.



Sincerely,
Richard Sinegan

Richard Sinegar Railroad Coordinator

cc: Sonya LaGrand, DelDOT Bill Conway, Century Engineering, Inc. Jon Hermes, Century Engineering, Inc.

### Mark H. Davidson

**From:** jessica.watson@sussexconservation.org

**Sent:** Thursday, July 22, 2021 1:41 PM

**To:** Alan M. Decktor

**Subject:** RE: Rt 9 Site with Pipe Crossing **Attachments:** EX-0001-EX-0001(2021-07-19).pdf

Alan,

The plan has been approved.

Jessica

From: Alan M. Decktor < ADecktor@Pennoni.com>

Sent: Monday, July 19, 2021 1:31 PM

**To:** jessica.watson@sussexconservation.org **Subject:** RE: Rt 9 Site with Pipe Crossing

Jessica,

See attached for added note.

**Thanks** 

### Alan M. Decktor, PE, ENV SP

### Pennoni

18072 Davidson Drive | Milton, DE 19968

Direct: +1 (215) 254-7853

www.pennoni.com | ADecktor@Pennoni.com

From: jessica.watson@sussexconservation.org <jessica.watson@sussexconservation.org>

Sent: Monday, July 19, 2021 9:51 AM

To: Alan M. Decktor < ADecktor@Pennoni.com>

Subject: RE: Rt 9 Site with Pipe Crossing

Yes – please add the note. We have no objection – as long as you get all other agency approvals...which I assume is just DelDOT? Do you have approval from DelDOT?

Jessica

From: Alan M. Decktor < ADecktor@Pennoni.com >

Sent: Friday, July 16, 2021 2:33 PM

To: jessica.watson@sussexconservation.org

Subject: Rt 9 Site with Pipe Crossing

Jessica,

I have heard from Wayne Hawkins, you will sign off on a plan for the pipe crossing under the tracks which the pipe will be plugged. What do you need for this approval, attached is what I sent previously. Do I just need to add a label stating it to be plugged at this time.

Thanks.

#### Alan M. Decktor, PE, ENV SP

#### Pennoni

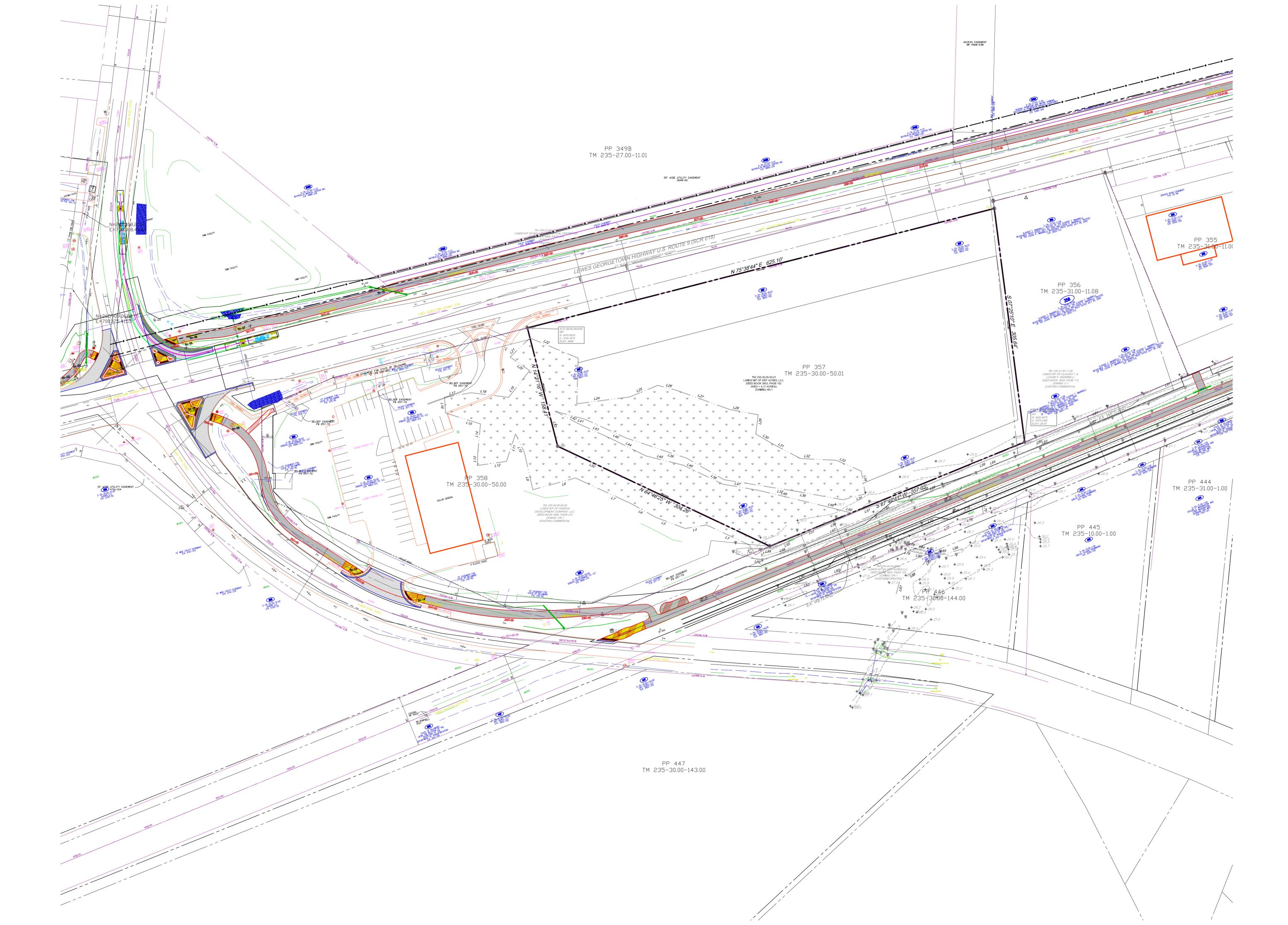
18072 Davidson Drive | Milton, DE 19968

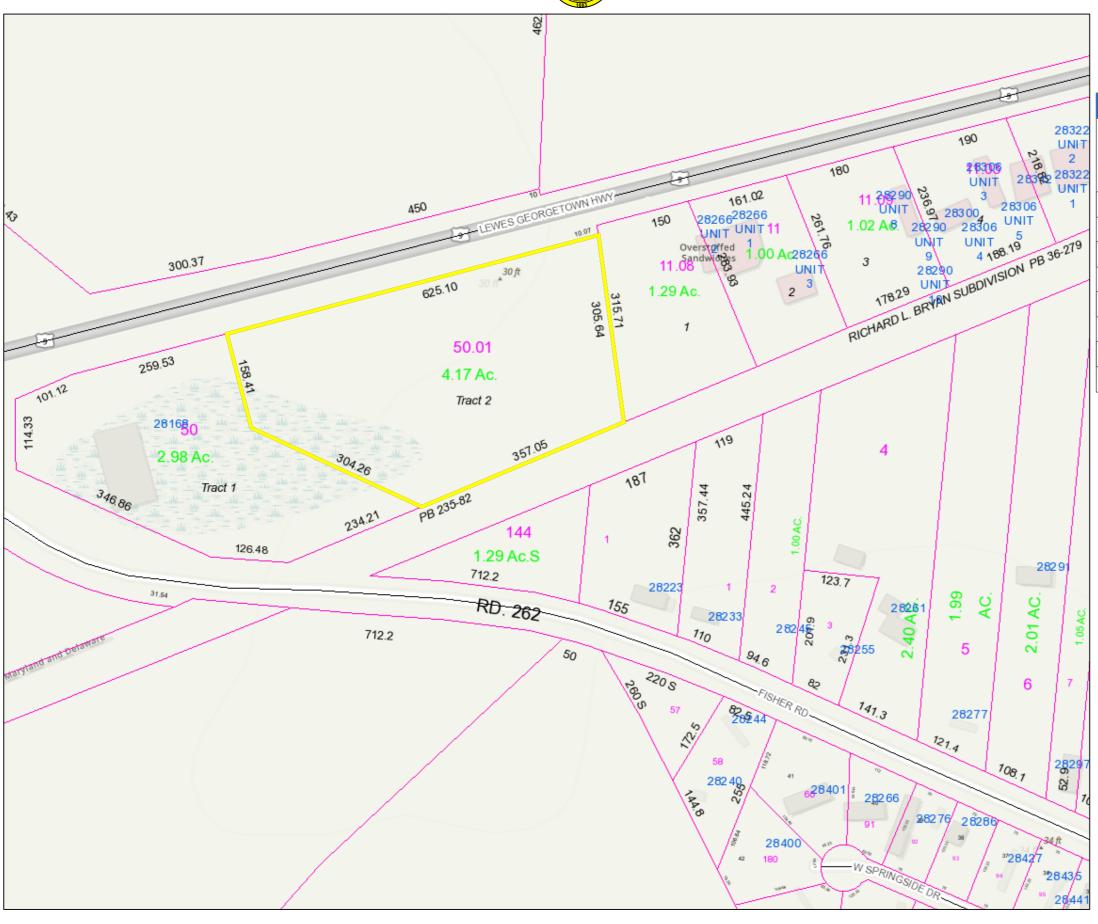
Direct: +1 (215) 254-7853

www.pennoni.com | ADecktor@Pennoni.com



Watch Now: High Wind Design!





PIN:	235-30.00-50.01
Owner Name	SHILOH INVESTMENTS LLC
Book	5511
Mailing Address	33712 WESCOATS RD STE
City	LEWES
State	DE
Description	SE OF RT 404/9 APPR
Description 2	361 NE OF RD 262
Description 3	TRACT 2
Land Code	

polygonLayer

Override 1

polygonLayer

Override 1

Tax Parcels

911 Address

Streets

County Boundaries

Flood Zones 2018

0.2 PCT ANNUAL CHANCE FLOOD HAZARD

. A

- AE

- AO

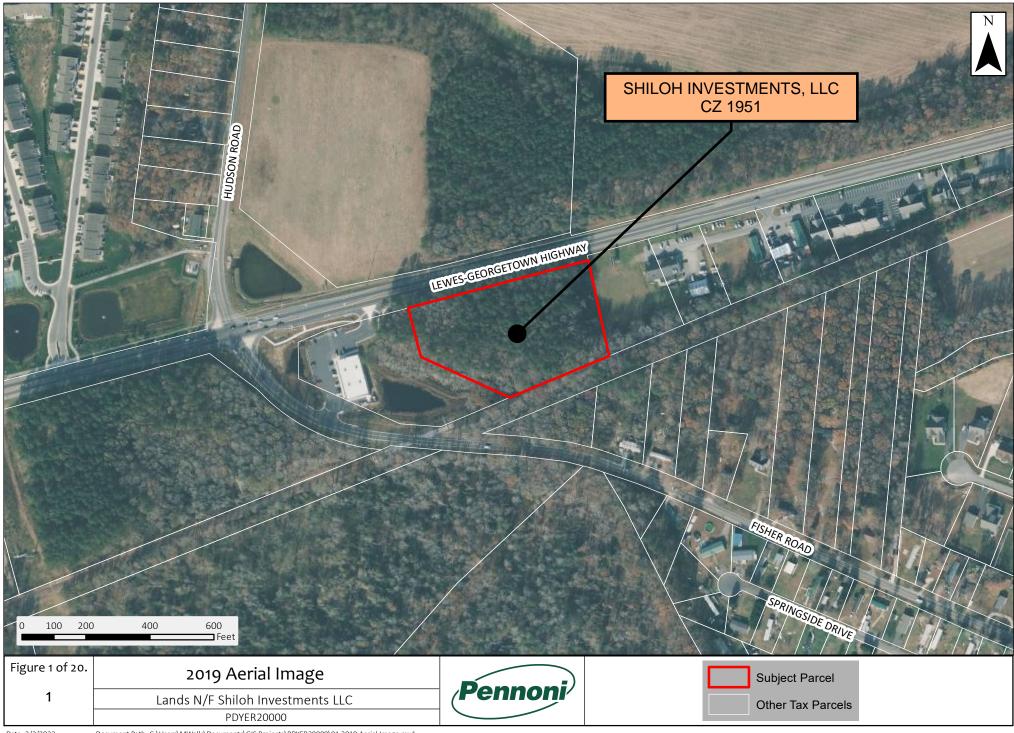
OPEN WATER

VE

1:2,257 0.0275 0.055 0.11 mi 0.0425 0.085 0.17 km

# TAB3


## **MAPS**

















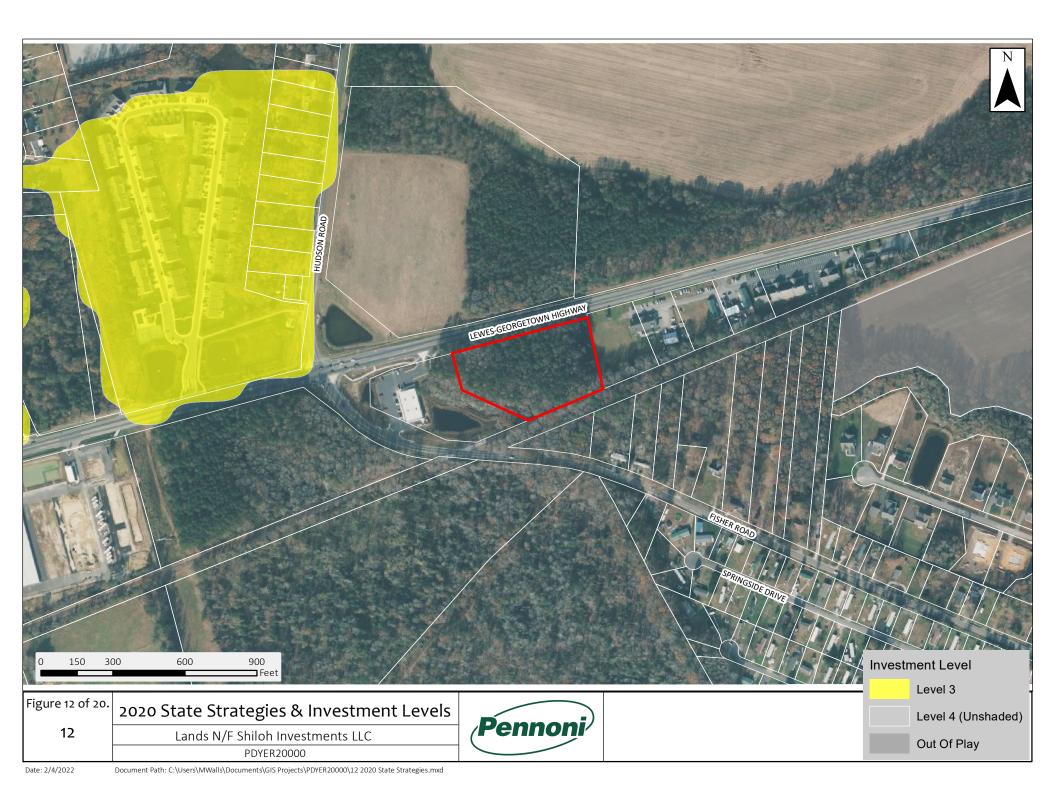


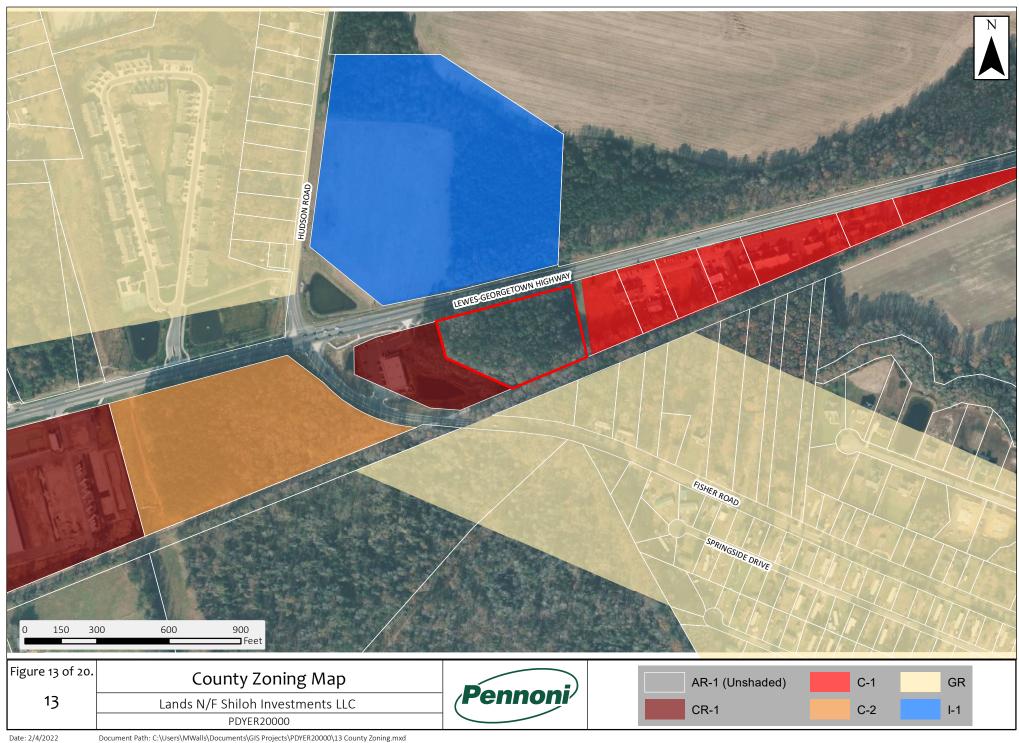


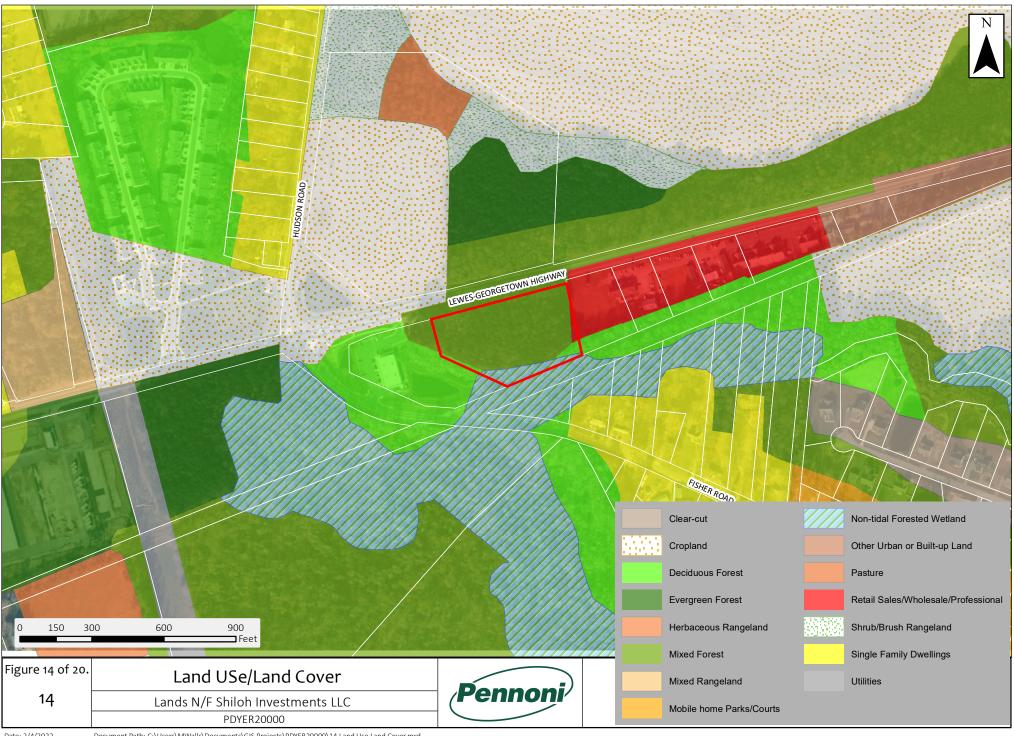


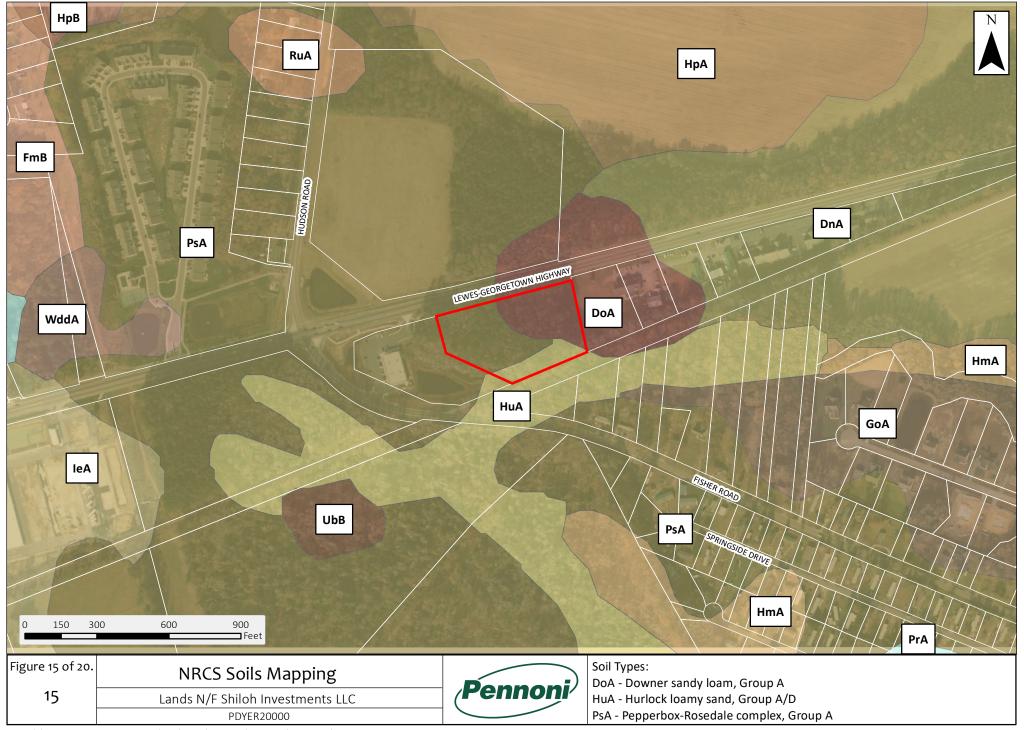














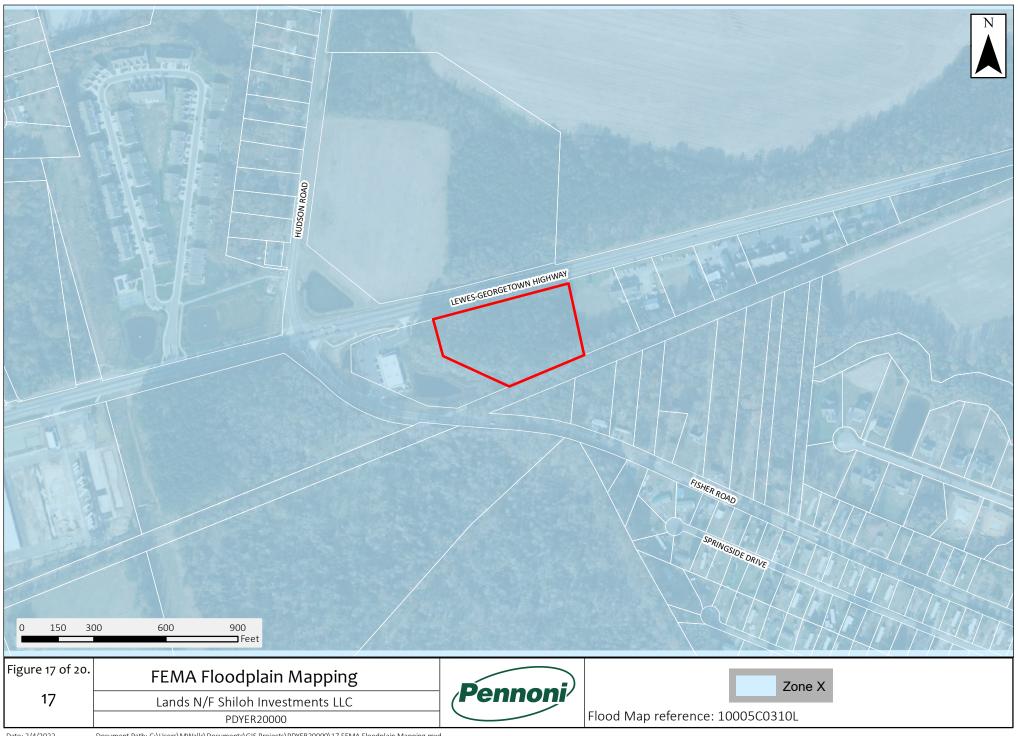
State Wetlands Mapping


16

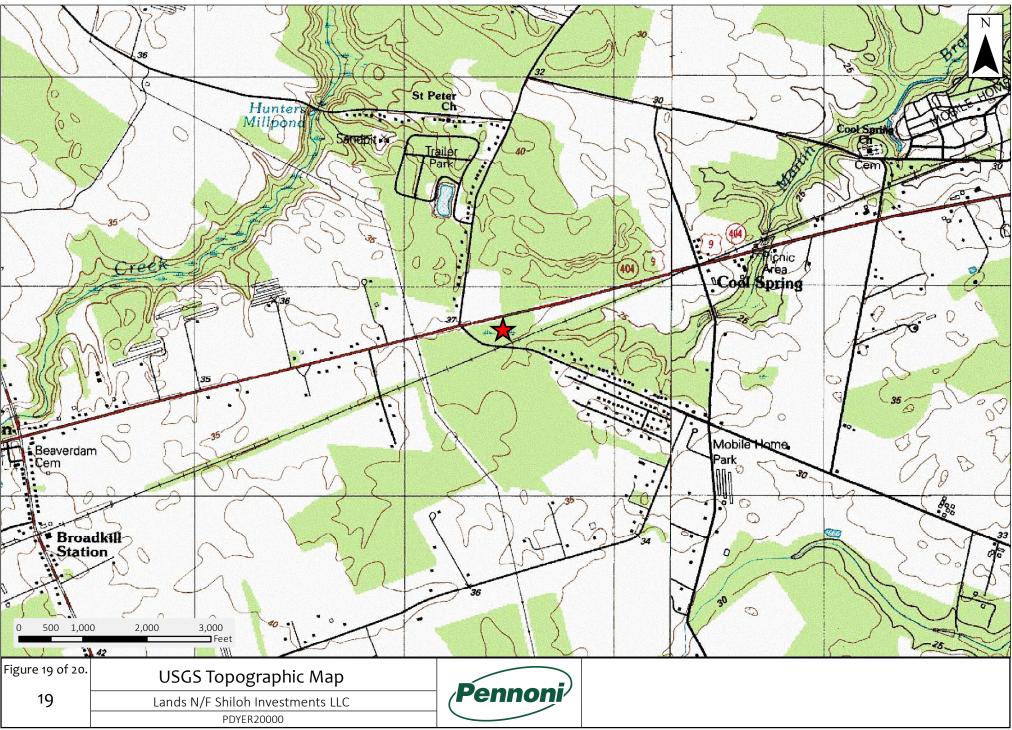
Lands N/F Shiloh Investments LLC PDYER20000

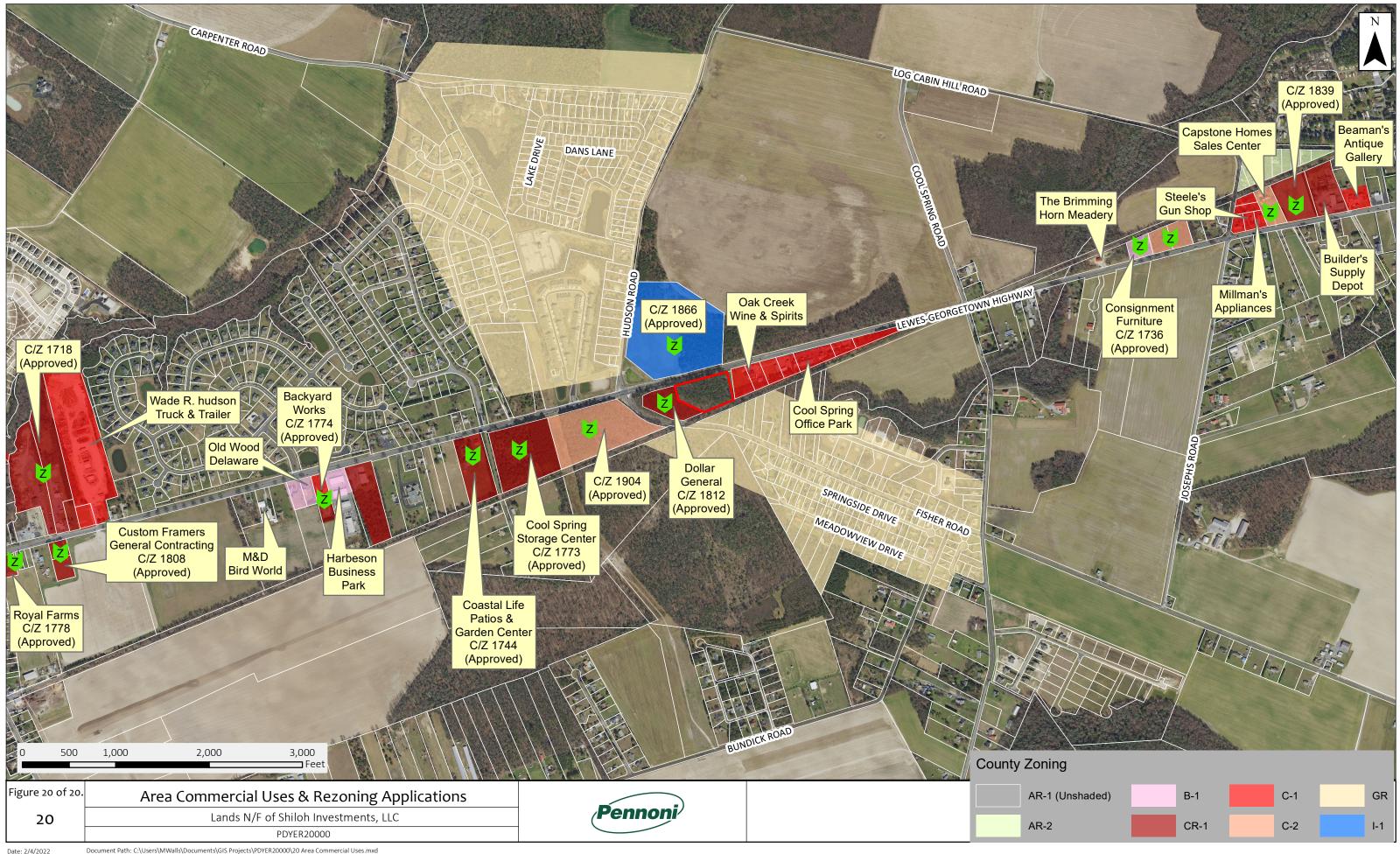








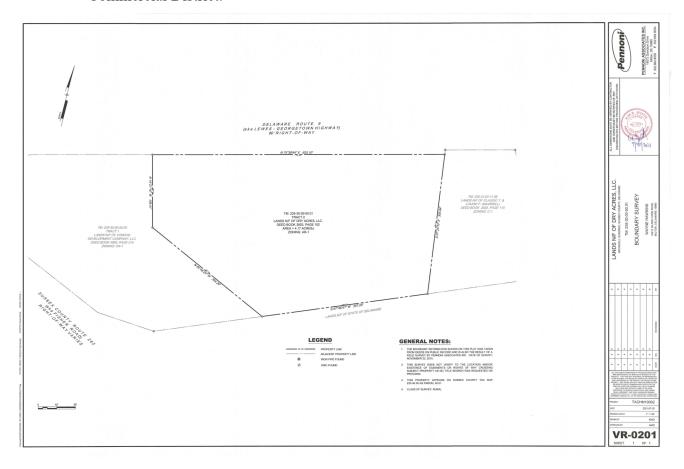




# TAB 4 FINDINGS

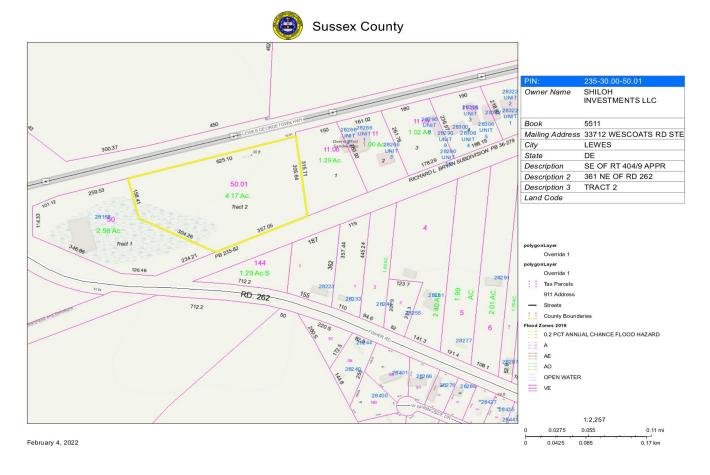
# SHILOH INVESTMENTS, LLC CHANGE OF ZONE #1951 PROPOSED FINDINGS OF FACT

1. This is an application to grant a rezoning of lands in a AR-1 Agricultural Residential District located on 4.17 acres, more or less in the Broadkill Hundred located on the south side of Lewes Georgetown Highway | U.S. Route 9 and 400 - feet more or less east of Fisher Road | Sussex County Route 262 to C-2, Medium Commercial District.



2. These properties were purchased by Shiloh Investments, LLC of which Preston L. Dyer, Mason Dyer and Robert Derrickson are the managing members.

3. The property is identified on the tax maps of the Sussex County Department of Finance as Tax Map No. 334-4.00 Parcel 34.02 & 34.03.

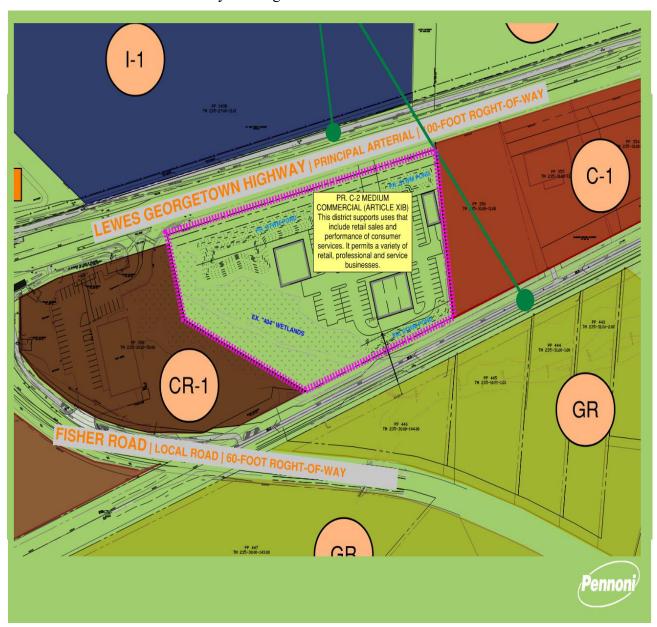


- 4. The properties are bordered on:
  - a. North by US Route 9 (Lewes Georgetown Highway) a Principal Arterial.
  - b. South by Delaware Rails to Trails Path and lands owned by State of Delaware.
  - c. West with existing commercial land of Dollar General zoned CR-1.
  - d. East with existing commercial lands and uses zoned C-1.

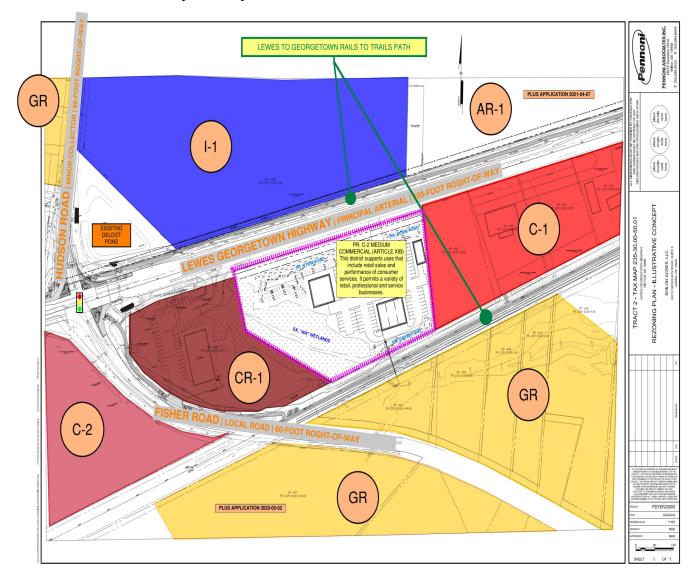


- 5. In Ordinance 2550, Sussex County Council desired to create a more specific C-2 Medium Commercial zoning district with smaller, more related uses within the District to promote better planning and predictability within Sussex County.
- 6. The purpose of the C-2 Medium Commercial District is to support uses that include retail sales and performance of consumer services. It permits a variety of retail, professional and service businesses. The district shall be primarily located near arterial and collector streets. It accommodates community commercial uses that do not have outside storage or sales.

7. The granting of this application for the C-2 commercial rezoning will allow the Shiloh Investments to continue their business plan to create quality medium commercial flex space that will focus on architectural building design, floor space, adequate parking for customers, and an overall image that draws in customers from the nearby existing and future communities.

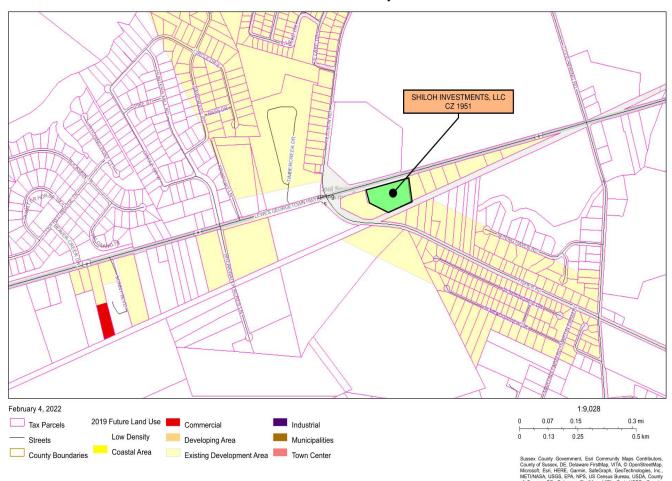


8. The proposed rezoning to C-2 for this property is in the vicinity of other commercial zoned property and uses and will not diminish or impair property values within the neighborhood; will not create a public nuisance; or result in an increase in public expenditures.



9. In the 2019 Sussex County Comprehensive Plan – the area for the proposed rezoning for this property is identified to be in a Low-Density and is currently surrounded by Existing Developing Areas.

### Sussex County



The Sussex Plan suggests that each application should be reviewed on its own merit and does not have a negative impact on the surrounding area or the county in general. Some of the stated goals within the plan for new commercial zoning is to:

a. Promote growth and development in areas where capital facilities and infrastructure are already available and adequate to support the growth [Artesian has both water and sewer either in the vicinity of the property or

- planned to be installed along the frontage that will serve adjacent commercial properties, this property as well as extend to area residential communities. Certificates of Public Convenience and Necessity (CPCN) for both properties have been secured through Artesian];
- b. Promote commercial development in designated commercial, office, and industrial areas in a scale/intensity/distance appropriate to adjacent residential neighborhoods [Previously stated, Shiloh Investments want to provide a commercial development that is part of the community and provides for goods and services that are part of the community in scale. Additionally, nearby residential developments will benefit in that the subject property is not adjacent to their development but close enough to serve the residences with future services without them having to travel farther distances];
  - c. Engage in planning that considers the efficient location of public services and infrastructure while establishing future public sewer service areas that will help preserve open space by promoting orderly growth rather than unplanned sprawl [this property is located along US Route 9 with access to a major roadway system that travels east and west to Lewes and Georgetown. Future water and sewer will be and are adjacent to the properties. This property in this location with medium commercial zoning, will prohibit any unplanned sprawl that the Comprehensive Plan is discouraging];
  - d. Coordinate with DelDOT on road improvements and other transportation projects [the property owners will work with DelDOT in the dedication of additional right-of-way along US RT 9. The proposed land use for the properties is expected to increase the trip generation of the subject land by fewer than 50 vehicle trips in any hour and fewer than 500 vehicles trips per day in which DelDOT determines the traffic to be "Negligible" in the context of the 2020 Sussex County/DelDOT Memorandum of Understanding for Land Development Coordination. Although a TIS was not required as a part of this application, the Developers will have to provide future Transportation Improvements to the adjacent roadways during the future planning of the

commercial development. In addition, future connection to the rails to trails pedestrian path along the existing rails-to-trails path along the rear of the property will be coordinated with DelDOT. Since US 9 is a principal arterial and an important freight corridor, setbacks will be increased to allow for future capacity in the form of additional right-of-way dedication, permanent easements and additional stormwater management setbacks. Intersections and commercial entrances will be consolidated to reduce access points. This would increase the aesthetic benefits to the community].

The focus of retail and office uses in Low Density Areas should be providing convenience goods and services to nearby residents which is what is being proposed for these properties. Commercial uses may be appropriate depending on surrounding uses. The surrounding uses that are adjacent to the rails to trails path, which was once an active railroad are primarily commercial on the north and south side of US Route 9 and in most cases with residential homes on the opposite side.

Consistent with the Comprehensive Plan's Future Land Use Chapter the County has considered the development along US 9 as a business corridor with a mix of residential and commercial uses that provide local residents with access to services they need. Local services would reduce travel to SR 1 for basic needs. Furthermore, the Sussex Plan promotes the US 9 vision to be tied to efforts to make the corridor multi-modal. Currently, the Georgetown to Lewes Rail Trail is planned to be constructed by DelDOT adjacent to this property to Hudson Park and is being designed and constructed to connect to Georgetown in phases. Once completed, the trail will provide a pedestrian and bicycle path that is separated from car traffic. The trail will serve as both a recreational asset and a transportation option for commuters. Neighborhoods and businesses along the trail could see economic benefits from connecting to it.

Since the comprehensive plan is a guide for the future use of land, the County's official zoning map must be consistent with the uses and intensities of uses provided for in the Future Land Use Plan. Table 4.5-2 is provided below to provide a tool for assisting with determining which zoning districts are applicable to each future land use category.

Table 4.5-2 Zoning Districts Applicable to Future Land Use Categories	
FUTURE LAND USE PLAN CATEGORY	APPLICABLE ZONING DISTRICT
RURAL AREAS	
	Agricultural Residential District (AR-1)
Low Density	Business Community District (B-2)
	Medium Commercial District (C-2)
	Marine District (M)
	Institutional District (I-1)
	New Zoning Districts

- 10. The 2015 Strategies for State Policies and Spending Map identifies the area as Investment Level 4. Although in a Level 4 area there is no plans for public expenditures for the property. All infrastructure needs will be funded by the applicant. Additional public infrastructure that will benefit the community, such as, road improvements and access improvements that will be paid for by the applicant. The property is not a stand-alone commercial property as it is adjacent and in the area of many other businesses.
- 11. There are 404 non-tidal wetlands on the subject properties; the wetlands serve as a stormwater management system for the Dollar General Parcel; the properties are located in a Flood Zone X Unshaded; there are no historical or natural features on the property; stormwater will be onsite and use Best Management Practices for handling stormwater runoff with an approved outfall by Sussex Conservation District and DelDOT; the properties are not in any Groundwater Protection Zones;

Private utility companies are considered a viable option for water and wastewater treatment in areas where County or municipal services are non-existent or unplanned. Artesian Wastewater Management, Inc. mainly provide water and sewer services for developments that are along Route 9 east of Georgetown and has the CPCN's for both water and sewer for the property.

Delmarva Power & Light Company will provide sufficient energy to this property.

These properties are fortunate to have a natural gas transmission pipeline located along the frontage of the property. It is owned and operated by Eastern Shore Natural Gas Company, a subsidiary of Chesapeake Utilities (Chesapeake).

Verizon and Comcast are the main telecommunication providers operating in this service area.

All of these utilities ensure quality growth of development by the planning and developing of infrastructure and services in the County to complement State and local planning efforts with adequate water, sewer, electricity, natural gas, and fiber optic infrastructure to the property.

12. The proposed rezoning meets the general purpose of the Zoning Ordinance being located in an appropriate location meeting the purpose of this district and the future land use plans, strategies and objectives of the comprehensive plan that promotes growth and development through community design, mobility, utilities, transportation and economic development in an area where a general mixture of commercial and service activity now exists, which is essential and desirable for the general convenience, orderly growth, prosperity and welfare of the County.